# Faces in the Stone: Further Finds of Anthropomorphic Engravings Suggest a Discrete Artistic Tradition Flourished in Timor-Leste in the Terminal Pleistocene

# Sue O'Connor D, Nuno Vasco Oliveira, Christopher D. Standish , Marcos García-Diez , Shimona Kealy & Ceri Shipton

Engraving sites are rare in mainland and Island Southeast Asia (ISEA) where painted art dominates the prehistoric artistic record. Here we report two new engraving sites from the Tutuala region of Timor-Leste comprising mostly humanoid forms carved into speleothem columns in rock-shelters. Engraved face motifs have previously been reported from Lene Hara Cave in this same region, and one was dated to the Pleistocene–Holocene transition using the Uranium–Thorium method. We discuss the engravings in relation to changes in technology and material culture that took place in the terminal Pleistocene and early Holocene archaeological records in this region of Timor as well as neighbouring islands. We suggest that the engravings may have been produced as markers of territorial and social identity within the context of population expansion and greater inter-group contacts at this time.

# Introduction

Rock art is one of the principal means through which prehistoric peoples expressed social and territorial identities (e.g. David & Wilson 2002), and as such has been viewed as a key indicator of cultural 'efflorescence' at times of heightened social pressures (David & Lourandos 1998). At the site of Lene Hara on the eastern tip of the island of Timor, engraved face motifs have been reported dating from the Pleistocene–Holocene transition. In this paper we describe further examples of these speleothem faces, suggesting they constitute part of a wider tradition. We explore how this relates to a range of other changes that are apparent in the terminal Pleistocene and early Holocene of the region, including bead and burial traditions.

Engraving sites are rare in mainland and Island Southeast Asia (ISEA) (see Tan 2014 for an overview), but common to the east in Near and Remote Oceania, while painted art is more common in

mainland New Guinea and islands to the west. This observation on the bipartite distribution of engraved versus painted rock art was one of the major outcomes of Specht's (1979, 63) early analysis of the rock art of the western Pacific. Specht (1979, 74) also argued that the execution of engravings was focused in areas of igneous geology, in open locations on boulders or rock walls near water, and 'never in caves or shelters'. He reasoned that although Near Oceania has a prehistory stretching back into the Pleistocene, engravings sites showed a high co-occurrence with areas where Austronesian languages were spoken, and thus that this artistic tradition was probably introduced by incoming Austronesian settlers after 3500 bp. These features, coupled with the fact that the engravings had a stylistic coherence, being characterized by motifs which were 'generally curvilinear geometric forms such as spirals, concentric circles, face-like forms' led Specht (1979, 74) to define 'the Austronesian engraving style' (AES).

*Cambridge Archaeological Journal* 31:1, 129–142 © The Author(s) 2020. Published by Cambridge University Press. This is an Open Access article, distributed under the terms of the Creative Commons Attribution licence (http://creativecommons.org/licenses/by/4.0/), which permits unrestricted reuse, distribution, and reproduction in any medium, provided the original work is properly cited. doi:10.1017/S0959774320000323 Received 18 May 2020; Accepted 25 Aug 2020; Revised 6 Aug 2020

Wilson and Ballard's (2018; see also Wilson 2004) recent synthesis of the rock art of Oceania is geographically the broadest yet undertaken and included both engraved and painted art. They define Oceania as encompassing the area from ISEA in the west, to Micronesia and Hawai'i in the north, Australia and Aotearoa (New Zealand) to the south and Rapa Nui (Easter Island) to the east. Near Oceania spans from New Guinea in the east to, and including, the main Solomon Islands group in the west. Their analysis found that there was more overlap in motif type between engraving and painting traditions in the western Pacific than had previously been thought, but they still recognized an east-west division which they suggested might be 'governed by the geological availability of rock surface types'. Painted galleries occur in areas where limestone cliff faces are present, from eastern Indonesia to Fiji, while engravings predominate in areas of volcanic geology where boulder fields, volcanic flows and beach platforms are available, as in much of Polynesia (Wilson & Ballard 2018).

Recent rock-art surveys in eastern Indonesia and Timor-Leste have discovered a number of engraving sites which are changing this perspective. The engravings occur in caves or rock-shelters which are not in close proximity to water (O'Connor et al. 2010a; 2018a) and, at least in the case of the engravings, occur Timor-Leste do not in Austronesian language areas (Fig. 1). While it is still true to say that painted rock art dominates prehistoric artistic expression in ISEA, the lack of engraving sites may partly be an outcome of the limited amount of field survey undertaken and the comparatively low visibility of engravings compared with pigment art.

In 2007, two engraved face motifs were discovered in Lene Hara Cave in the Nino Konis Santana National Park at the far eastern end of Timor-Leste (Fig. 1; O'Connor et al. 2010a). These extraordinary images were pecked into massive speleothem columns located in two different areas of the cave (Fig. 2). Although Lene Hara Cave has a long and extensive history of archaeological prospection and excavation (Almeida & Zybszweski 1967; Glover 1972; O'Connor et al. 2002; 2010b), and painted rock art has previously been recorded on the cave walls (Almeida 1967; Cinatti 1963; O'Connor 2003; Standish et al. 2020), the engraved motifs had escaped detection. This is probably the result of a combination of factors, including their position above eye height on columns which are located in dimly lit parts of the cave, the presence of more recent calcite growth which partially obscures the engravings and grey-green algal growths that coat the surface of the speleothems. The engravings are thus not obvious unless the speleothems are closely inspected with good lighting. They were found while undertaking a survey of the speleothems for possible owl roost deposits using high-luminosity caving torches. One of the faces (Fig. 2A) in Lene Hara Cave has been dated using the Uranium– Thorium method to between 12,500 and 10,200 years ago (O'Connor *et al.* 2010a).

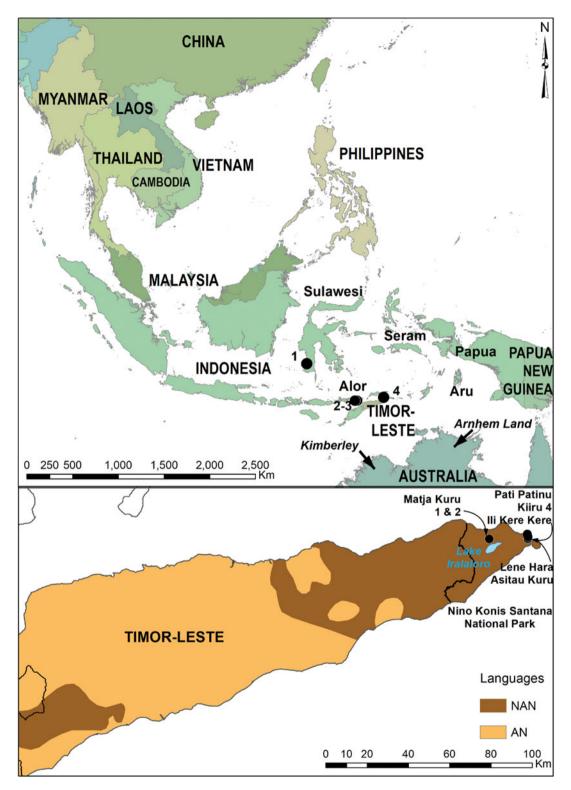
Here we describe further engravings from another two shelter sites, Pati Patinu and Kiiru 4, which, like Lene Hara, had been previously surveyed for painted art, but in which the engravings were discovered only in 2017. Most of the new Timor-Leste engravings are humanoid in form like the Lene Hara faces, raising the possibility that a discrete artistic tradition arose in this region in the terminal Pleistocene. We explore this idea and the factors that may have led to an efflorescence of symbolic expression at this time.

# Engravings at Pati Patinu and Kiiru 4

In 2017, a survey of the painted rock-art sites in the Nino Konis Santana National Park was undertaken to assess the potential of the rock art for Uranium– Thorium dating. During this survey engravings were recognized in two of the limestone shelters in which paintings had previously been recorded; Pati Patinu and Kiiru 4 (Fig. 1). The fact that both sites had previously been surveyed for painted art and occupation deposit is telling in terms of the difficulty of seeing the engravings on the speleothems.

Pati Patinu is a large limestone overhang or shelter in a north–south-running coralline limestone terrace, southeast of the well-known rock-art gallery, Ili Kere Kere (Almeida 1967; O'Connor 2003). The entrance of the overhang faces east. The site was originally recorded in 2004 as potentially having painted rock art and a floor deposit with surface evidence of occupation and excavation potential. The painted art comprised a few areas of red pigment including a star-shaped geometric motif and a small red anthropomorph, but no further motifs could be distinguished. The paintings are spatially separated from the engravings.

The Pati Patinu face engravings are on an extensive area of speleothem flow on the back wall of the overhang (Fig. 3). The form of the original features of the engravings is almost entirely obscured by subsequent deposition of carbonate (Figs. 4A & B). Only the upper engraving at *c*. 2 m above the floor of the deposit is clearly a face (Fig. 5). All that remains is



**Figure 1.** Map of Southeast Asia (top) and Timor-Leste inset (bottom) showing location of various engraved and painted rock art and archaeological sites. Top: Site numbers correspond to the following; (1) Leang Bulu'Sipong 4; (2) Makpan; (3) Tron Bon Lei; (4) Here Sorot Entapa. Bottom: Sites are labelled accordingly. The distribution of Non-Austronesian and Austronesian languages in Timor-Leste is also shown in addition to the boundary of the Nino Konis Santana National Park.




Figure 2. Engraved faces at Lene Hara. (Modified from O'Connor et al. 2010a, figs 4 & 6).

the outline, eyes and a mouth, which appear as horizonal ellipses veiled in carbonate. The face is broader at the top, descending to a pointed chin, and encircled in an oblong. Below the Pati Patinu face are two smaller semi-triangular engraved shapes which may also have been faces, but if so no internal features remain visible. The base of the lowest engraved shape is at *c*. 1.5 m above the adjacent shelter floor. On a separate carbonate flow at Pati Patinu at *c*. 1.4 m and 1.8 m above the shelter floor is a crosshatched geometric motif (Fig. 6).

Kiiru 4 is one of a series of deep shelters, also in an uplifted coralline limestone terrace that runs north–south. Of the five recorded Kiiru shelters, two contained painted rock art: Kiiru 2 and 4. The painted rock art included a number of poorly preserved small red anthropomorphs and geometric motifs in the style typical of those recorded elsewhere in Timor-Leste and the neighbouring islands of Indonesia (e.g. O'Connor 2003; O'Connor *et al.* 2018b; in press; Yuwono *et al.* 2020). Engraved motifs were discovered in Kiiru 4 on speleothem growths which are well developed in several areas of the overhang (Fig. 7A).

The Kiiru engravings include two full-bodied humanoid figures carved into the same large speleothem column which extends from the roof to the floor of the deposit. They are on the north side of the column with the top of the heads at *c*. 1.87 m above the adjacent cave floor and they extend *c*. 0.77 m in total length (Fig. 7B). The lowest engraving continues almost to the base of the speleothem flow about 1.10 m above the floor of the deposit. The combined width of the two figures is *c*. 0.45 m.

The better preserved figure on the viewer's right, Figure 8B, has a deeply carved circular face and the eyes and mouth are represented simply by deeply gouged holes. The neck is shown using two parallel lines extending from the base of the head to the upper body. The body is triangular with the broad flat area of the triangle forming the upper body and shoulders. Two gently incurving lines are used to define the shape of the belly within the body. To the side of the body, two wavy lines may represent long hair as they appear to connect to the head. The arms lie at the sides of the body following its outline, with the inner line of the arm formed by the outline of the body. At the base of the body is another large deeply gouged hole; larger than the mouth, it may represent a vulva. Only the leg to the viewer's left can be made out and it extends into a wide thigh running up to the body. The left leg has only a single line remaining. The Kiiru figure uses a combination of techniques, pecking alone, pecking followed by abrasion, and incision, with some lines such as the one creating the circular face




Figure 3. Pati Patinu overhang indicating location of engravings and their heights above the shelter floor.

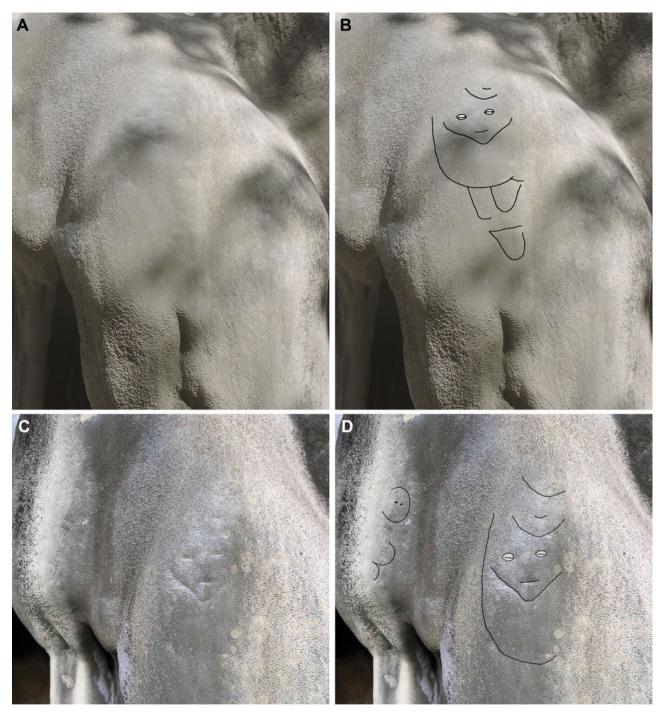
being c. 10 mm deep. It is not always clear which technique is used as parts of the engraving are very weathered.

A second figure, which is located on the viewer's left in Figure 8A, is poorly preserved and difficult to delineate. The shape of a face and the outline of the narrow shoulders and upper body can be made out. The body is shown beginning immediately below the head but no further carved features are evident, although it is possible that the artist has used the carbonate flows within and below the body to represent arms and legs. On this figure the eyes are represented by two circles with the one on the viewer's left best preserved. A nose can be vaguely made out, although its original shape is uncertain and the mouth is represented by a hole, as in the better preserved figure (Fig. 8B). The fresh appearance of another hole in the chin area suggests it is the result of recent damage or natural weathering.

The Timor-Leste humanoids are all distinctly different from each other, in terms of face shape and features. Some, such as Lene Hara Petroglyph group A, are formed from inverted triangles, wide and flat at the top and pointed at the chin (Fig. 2A; O'Connor et al. 2010a). The eyes are shown using two pecked concentric circles. The mouth is oval with a deep linear groove pecked centrally as if to show lips parted around an open mouth. At Pati Patinu the face lacks a nose, and the eyes and mouth are elliptical rather than round. Lene Hara Petroglyph B has an elaborate oval head dress haloing the full face. The Kiiru humanoids show bodies, and the natural form of the carbonate flows appear to have been used to suggest body features, with the figures showing differences between them in the representation of various features. Sex is not indicated for the majority of the Timor-Leste humanoids, but we suggest that Kiiru B is likely to represent a female.

#### Discussion

While they contain 'face-like forms', the Timor-Leste engravings do not meet the defining criteria for the AES. None of the engravings are in areas of igneous Sue O'Connor et al.



**Figure 4.** Pati Patinu engraving almost completely obscured by carbonate flow with a single face observable (A & C) surrounded by other faint depressions which are interpreted as remnants of other engravings (shown in B & D).

bedrock, nor in open locations. Instead, they all occur in limestone outcrops and in caves or overhangs. Nor do they map onto an Austronesian language area, with the Fataluku language spoken in the region being a non-Austronesian language thought to belong to the Papuan family (Fig. 1) (see papers in Schapper 2014). The dating of the Lene Hara engraved face demonstrates that at least one was carved many thousands of years before Austronesians entered ISEA (O'Connor *et al.* 2010a). The extensive speleothem deposition on top of the Pati Patinu faces also hints at their great antiquity. While the Timor-Leste faces are frontal and geometric, they are more idiosyncratic than the stylized face motifs with simple features found in Near and Remote Oceania. The Timor-Leste engravings also lack the accompanying cupules and curvilinear or spiral-based motifs widely found in combination with face motifs in the AES. The Timor-Leste faces are distinct both from the geometric and figurative petroglyphs from neighbouring Alor island (O'Connor *et al.* 2018a), as well as the local painted rock tradition that is thought to post-date the Neolithic transition, in which humanoids are depicted as small whole body figures without facial features (O'Connor *et al.* 2018b; in press).

A brief review of the art to the west of Timor shows that engravings of faces and anthropomorphic forms occur at some sites in Fujian in southeast China and in Taiwan, where they are undated but on stylistic grounds are thought to be Neolithic or Bronze Age (Meacham 2009; O'Connor et al. 2018a, table 1). Most are on boulders in open locations near the coast. Engraving sites featuring anthropomorphs and faces are known from Vietnam but are also executed on boulders in open locations (Tan 2014, 84). An isolated example of an engraved face was recorded in Dong Noi Cave, a limestone cave in Hoa Binh Province, Vietnam, but unfortunately it has since been destroyed (Tan 2014). A latex mask of the Dong Noi face can be found in the Hanoi Museum, but from observation it is unclear if it was carved into the limestone wall or a speleothem and the method of engraving is also uncertain. While a detailed comparison of engravings across the broader Asia-Pacific rim is merited, on current evidence the Timor-Leste engraved humanoid tradition appears to be unique, both stylistically and in terms of its focus on speleothems, and therefore is likely to have arisen independently of external influence.

With one exception, the Timor-Leste engravings are all humanoid in form. Elsewhere in the world humanoids were some of the earliest forms to be imagined and created, but are rare. European Pleistocene art is dominated by pictures of large naturalistic animals such as bison and horses, with humanoids and therianthropes occasionally depicted (Comba 2012). Engravings of human forms become more common in the terminal Pleistocene and display regional variations (Fuentes 2013). Closer to Timor, the painted rock art of the islands of Sulawesi and Borneo is dated as early as c. 44,000 years ago and also features large animals native to these islands (Aubert et al. 2014; 2018; 2019). Like the European cave art, the emphasis is on musculature, body features and naturalistic poses that allow



Figure 5. Close up of Pati Patinu face.

identification of the animal, but a newly discovered panel in Leang Bulu' Sipong 4 in Sulawesi has been interpreted as a complex hunting scene, showing human-like figures were part of the early artistic repertoire in ISEA, but are rare (Aubert *et al.* 2019).

All of the Timor-Leste engravings are into speleothems, rather than into the limestone walls of the caves and shelters. Engraved speleothems are uncommon globally. Examples are found throughout the ancient Maya range, including areas of Guatemala, Honduras, Belize, and Mexico (Brady 1999), but are very different to the Timor-Leste engravings in that they are made by chipping, trimming, shaving or enlarging naturally occurring holes and shapes in the mineral deposits to create a resemblance to simple, often grotesque or monstrous faces, and for this reason they have been referred to as 'modified speleothem sculptures' rather than engravings (Griffith & Jack 2005, 2). In the Timor-Leste engravings, the facial features and body outlines of the humanoids are created by pecking, abrading, incising or gouging lines into the carbonate.

Occasionally the Timor-Leste engravers utilized the natural shape of the mineral deposits to suggest features of the body, such as can be seen in Figure 8B where the vertical carbonate flows below





Figure 6. Pati Patinu cross-hatched engraving.

the body suggest legs, lending the figure a more three-dimensional quality. This technique, referred to by Conkey (1981, 27) as 'iconic congruence', has been documented elsewhere, including in Ice Age Cantabrian cave art, an example being the red ibex in Cougnac Cave. The use of the curved surfaces of speleothem columns gives the engravings more of an in-the-round statuesque quality than they would have if they were carved into a flat wall. The use of columns also provides them with gravitas as they stare out from these prominent features set apart from and standing proud of the cave walls. In a more pragmatic vein, speleothems would have offered a smoother surface for engraving than the limestone geology of the cave walls which sometimes incorporates coral and other clasts. When active, the speleothems are subject to continuous carbonate deposition which would also have made them less brittle and easier to work than the limestone walls of the caves.

There are many reasons for the creation of rock art, but perhaps a pertinent one is marking territories (David & Wilson 2002). In northern Australia, analyses of superimpositions coupled with a major programme of direct dating of art styles are beginning to produce an understanding of the stylistic and chronological sequence of rock art. As in Europe, Sunda (Borneo), and Wallacea (Sulawesi), the earliest northern Australian figurative art is characterized by animals painted in a naturalistic style, known in the Kimberley as Irregular Infill Animal style, and in Land as Large Naturalistic Style. Arnhem Humanoids occur in this phase but are rare (Taçon & Brockwell 1995, 684; Veth et al. 2016). This early figurative phase featuring animals has not yet been directly dated but in the Kimberley has been



**Figure 7.** *Kiiru* 4 rock-shelter showing the location of the engravings in the shelter and (B) Mr Pedro Morais (left) and Mr Custódio Guimarães (right) from Tutuala showing the height of the humanoid figures above the shelter floor.



**Figure 8.** *Kiiru egravings showing original and contrasted photos. The panel has two figures, one poorly preserved on the viewer's left (A) and a better preserved figure to the right (B).* 

suggested to date from c. 35,000 until at least the last glacial maximum about 18,000 years ago (Veth et al. 2016), and in Arnhem Land from before the Pleistocene-Holocene transition (Chippindale & Tacon 1998). In the terminal Pleistocene in both these regions of northern Australia, there is a radical change in painted art with the appearance of a new style which is overwhelmingly dominated by human figures. Known in Arnhem Land as the Dynamic figure phase and in the Kimberley as the Gwion figure phase (previously called Bradshaw phase), the human figures feature personal accoutrements such as dilly bags and weapons, as well as elaborate body and hair decorations. Motifs from this stylistic phase have recently been dated to between 13,000 and 12,000 years ago in the Kimberley (Finch et al. 2020, 5). In western Arnhem Land the Dynamic figure phase is also thought to date to the terminal Pleistocene and early Holocene (Chippindale & Tacon 1998), based on a minimum age of 9400 cal. BP for a Northern Running Figure, a late variant of the Dynamic figure phase (Jones 2017, 167-8). This radical change in motif subject and the scenes shown has been suggested to be associated with increased territoriality following sea-level rise that submerged huge areas of northern Australia; sometimes rapidly (e.g. Meltwater Phase 1a), resulting in perceptible land loss in individual lifetimes. This is likely to have 'caused significant social disruption both for coastal groups relocating from inundated areas and to those resident groups who occupied the territory besieged by new arrivals' (Jones 2017, 168). The focus on humans engaged in collective behaviour and displays, including an emphasis on decorative items such as headdresses, weapons and body adornment has been suggested to be a response to the loss of territory, incursion of new populations and the need to demarcate or affirm social and territorial boundaries and relationships (Jones 2017).

The terminal Pleistocene, when the Lene Hara face was carved, was also a time of significant environmental, demographic and social change in Timor and more broadly in the southern Wallacean islands. The early Holocene of the nearby rock-shelter of Asitau Kuru sees the appearance of obsidian artefacts from an exotic source, shell adze and shell fishhook technology, a proliferation of personal ornaments made of shell and an overall increase in occupation intensity (Shipton *et al.* 2019). To the northwest on Alor island, Makpan cave sees more intensive occupation in the terminal Pleistocene and early Holocene, and the introduction of fishhook production, following an initial Late Pleistocene occupation phase in which these artefacts were absent (Kealy et al. in press). These changes occur at a time of rapidly rising sea levels, the ecological conditions formed by which are likely to have promoted more intensive coastal exploitation and vovaging between previously connected islands, and thus favoured the use and development of watercraft technology (Shipton et al. 2019). Rising seas are known to have divided many of the larger Wallacean islands formed during the LGM low stand, physically separating communities whose only recourse for continued social engagement would have been sea voyaging. Exotic obsidian from the same source as that at Asitau Kuru is also documented from the terminal Pleistocene and Holocene at Here Sorot Entapa on Kisar island, as well as Tron Bon Lei on Alor (Reepmeyer et al. 2016; 2019).

As sea level stabilized in the early Holocene, inshore reefs would have created stable and productive coastal ecosystems. This is reflected in increases in fish bone, shell and stone artefact numbers in the early Holocene at Asitau Kuru (Shipton *et al.* 2019), Makpan (Kealy *et al.* in press) and Tron Bon Lei (Maloney *et al.* 2018; Samper Carro *et al.* 2017) and Here Sorot Entapa (O'Connor *et al.* 2019). Such increases in occupation intensity suggest increased population density which has been linked to an efflorescence of cultural innovations and complexity elsewhere in the world (David & Lourandos 1998; Powell *et al.* 2009; Shennan 2000; 2001).

Innovative material culture in Timor-Leste includes beads, which are commonly used as markers of social identity in hunter-gatherer societies (Vanhaeran & d'Errico 2006; Wiessner 1984), including in mediating interactions between interconnected groups (Hitchcock 2012; Stiner 2014). Asitau Kuru sees a dramatic increase in the frequency of beads as well as the appearance of new types in the early Holocene (Shipton 2019). Likewise, Lene Hara and the sites of Matja Kuru 1 and 2 in eastern Timor also see a proliferation of beads in the terminal Pleistocene to mid Holocene (Langley & O'Connor 2016). A distinctive doubleholed Nautilus shell bead type occurs at sites several hundred kilometres apart on Kisar and Alor islands in the terminal Pleistocene and early Holocene (Kealy et al. in press; O'Connor et al. 2019), further implicating such artefacts in inter-group connections.

Social and territorial identity can also be asserted through human burials (e.g. Pardoe 1988). On Alor island at Tron Bon Lei, burials occur from the Pleistocene–Holocene transition (O'Connor *et al.* 2017), while in Makpan there is a burial in the early Holocene (Samper Carro *et al.* in press). These burials share similaritites in interment practice such as the selective removal of skeletal elements prior to interment and the use of cobbles to cover the body (Samper Carro *et al.* 2019; in press). Unlike Makpan, the only fishhooks known from Tron Bon Lei were interred as grave goods with a single burial (O'Connor *et al.* 2017). This supports the evidence of distinctive bead types at different sites, which suggests that in spite of long-distance connections, separate group traditions were maintained even on the same islands.

A third archaeologically visible form of marking identity is through rock art (e.g. David & Wilson 2002; Demattè 2004; Eisenberg-Degen et al. 2018; Gunn 2011; Ross 2013; Taçon et al. 2008). We suggest that the humanoid petroglyphs from eastern Timor are a local response to the broader regional phenomenon of increased inter-group interaction and population density in the terminal Pleistocene and early Holocene, and the resultant need for the expression and marking of social and territorial identity. Given that the engravings are in quite hidden locations, it is unlikely that they were intended for display to people from other groups. Instead the act of their creation may have been a ritual way of marking territorial identity. The variability of forms in the engravings also suggests that it was their creation rather than their final appearance that was most significant.

# Conclusion

The two new engraving sites in Timor-Leste described here add to a growing body of engravings in ISEA which are changing conventional views on the distribution, locational characteristics and form of engravings in Oceania. Engravings have been thought to be rare in ISEA, especially in areas of limestone geology (Specht 1979). Specht (1979) also believed that engravings occurred predominantly in areas where Austronesian languages were spoken and were culturally associated with these late Holocene immigrants to Oceania, and thus coined the 'Austronesian engraving style' to describe them. The Timor-Leste engravings meet none of these criteria. They are executed on speleothems in limestone caves and shelters and are predominantly humanoid in form. Aside from this, they are all quite different from each other. To date there are no obvious antecedents for the Timor engraved humanoids among the repertoire of engraved motifs from areas to the west or east, and we suggest that they probably arose as an independent symbolic response to environmental, demographic and social changes which were occurring in the terminal Pleistocene and early Holocene in southeastern Wallacea. Other changes in the archaeological record at this time signal greater inter-island connectivity and enlarged social networks, involving raw material exchange linking at least four islands (Reepmeyer *et al.* 2019; Shipton *et al.* 2019). Like burials and beads, rock art is a means for human groups to signal identity and territoriality, as much through its creation as its viewing. We suggest that the eastern Timor engraving tradition in part served this function at a time of increased inter-group contact.

It is possible that many more such engraved sites exist but have been overlooked by researchers as they are usually in dimly lit areas of caves and have been altered by erosional and/or accretionary processes, such as carbonate deposition, making them difficult to see. Speleothems are abundant in these limestone caves and overhangs, and few have ever been closely examined using suitable lighting, so we hope that future surveys will inspect these closely, and perhaps add to the corpus of rock art in previously studied regions.

## Acknowledgements

This research was supported by Ms Cecília Assis, Secretaria do Estado da Arte e Cultura, and the staff of the Direção Nacional do Património Cultural, Timor-Leste. The people of Tutuala are thanked for their help and support. The field research was financially supported by grants to NVO from the Gerda Henkel Foundation and the National Geographic Society (Grant 6816). SO's fieldwork was funded by the Australian Research Council (ARC) Centre of Excellence for Australian Biodiversity and Heritage (CE170100015). We would like to thank Bruno David for sharing his extensive knowledge of world rock art.

Sue O'Connor Department of Archaeology and Natural History College of Asia and the Pacific Australian National University Canberra ACT 2600 Australia & Australian Research Council Centre of Excellence for Australian Biodiversity and Heritage Australian National University Canberra ACT 2600 Australia Email: sue.oconnor@anu.edu.au

> Nuno Vasco Oliveira CULTURE Sector

UNESCO Office Afghanistan Kabul Afghanistan & Department of Archaeology and Natural History College of Asia and the Pacific Australian National University Canberra ACT 2600 Australia Email: n.oliveira@unesco.org

> Christopher D. Standish Department of Archaeology University of Southampton Avenue Campus Highfield Road Southampton SO17 1BF UK

School of Ocean and Earth Science University of Southampton Waterfront Campus National Oceanography Centre Southampton European Way Southampton SO14 3ZH UK Email: C.D.Standish@soton.ac.uk

Marcos García-Diez Department of Prehistory, Ancient History and Archaeology Complutense University of Madrid c/ Profesor Aranguren s/n 28040 Madrid Spain Email: diez.garcia.marcos@gmail.com

Shimona Kealy Department of Archaeology and Natural History College of Asia and the Pacific Australian National University Canberra ACT 2600 Australia &

Australian Research Council Centre of Excellence for Australian Biodiversity and Heritage Australian National University Canberra ACT 2600 Australia Email: shimona.kealy@anu.edu.au

Ceri Shipton Department of Archaeology and Natural History College of Asia and the Pacific Australian National University Canberra ACT 2600 Australia & Australian Research Council Centre of Excellence for Australian Biodiversity and Heritage Australian National University Canberra ACT 2600 Australia Email: ceri.shipton@anu.edu.au

## References

- Almeida, A. de, 1967. A contribution to the study of rock paintings in Portuguese Timor, in Archaeology at the Eleventh Pacific Science Congress: Papers Presented at the XI Pacific Science Congress, Tokyo, August– September 1966, ed. W.G. Solheim II. (Asian and Pacific Archaeology Series 1.) Honolulu (HI): Social Science Research Institute, University of Hawai'i, 69–76.
- Almeida, A. de & G.A. Zbyszewski, 1967. A contribution to the study of the prehistory of Portuguese Timor – lithic industries, in Archaeology at the Eleventh Pacific Science Congress: Papers Presented at the XI Pacific Science Congress, Tokyo, August–September 1966, ed. W.G. Solheim II. (Asian and Pacific Archaeology Series 1.) Honolulu (HI): Social Science Research Institute, University of Hawai'i, 55–67.
- Aubert, M., A. Brumm, M. Ramli, et al., 2014. Pleistocene cave art from Sulawesi, Indonesia. Nature 514, 223–7.
- Aubert, M., R. Lebe, A.A. Oktaviana, et al., 2019. Earliest hunting scene in prehistoric art. Nature 576, 442–5.
- Aubert, M., P. Setiawan, A.A. Oktaviana, et al., 2018. Palaeolithic cave art in Borneo. Nature 564, 254–7.
- Brady, J.E., 1999. The Gruta de Jobonche: an analysis of speleothem rock art, in *The Land of the Turkey and the Deer: Recent research in Yucatan*, ed. R. Gubler. Lancaster (CA): Labyrinthos, 57–68.
- Chippindale, C. & P.S.C. Taçon (eds), 1998. The many ways of dating Arnhem Land rock art, in *The Archaeology of Rock Art*, eds C. Chippindale & P.S.C Taçon. Cambridge: Cambridge University Press, 91–111.
- Cinatti, R., 1963. As Pinturas Rupestres de Timor. Lisbon: Coloquio.
- Conkey, M.W., 1981. A century of Palaeolithic cave art. Archaeology 34(4), 20–28.
- Comba, E., 2012. Mixed human-animal representations in Palaeolithic art: an anthropological perspective, in Pleistocene Art of the World, Actes du Congrès IFRAO, Tarascon-sur-Ariège (Septembre 2010), ed. J. Clottes. Tarascon-sur-Ariège: Société Préhistorique Ariège-Pyrénées, 1853–64.
- David, B. & H. Lourandos, 1998. Rock art and sociodemography in northeastern Australian prehistory. *World Archaeology* 30, 193–219.

- David, B. & M. Wilson (eds), 2002. *Inscribed Landscapes: Marking and making place*. Honolulu (HI): University of Hawai'i Press.
- Demattè, P., 2004. Beyond shamanism: landscape and selfexpression in the petroglyphs of Inner Mongolia and Ningxia (China). *Cambridge Archaeological Journal* 14, 5–23.
- Eisenberg-Degen, D., J. Schmidt & G.H. Nash, 2018. Signposts in the landscape: marks and identity among the Negev Highland Bedouin. *Nomadic Peoples* 22, 195–221.
- Finch, D., A. Gleadow, J. Hergt, *et al.*, 2020. 12,000-year-old Aboriginal rock art from the Kimberley region, Western Australia. *Science Advances* 6, eaay3922.
- Fuentes, O., 2013. The depiction of the individual in prehistory: human representations in Magdalenian societies. *Antiquity* 87, 985–1000.
- Glover, I., 1972. Excavations in Timor: A Study of Economic Change and Cultural Continuity in Prehistory. PhD thesis, Australian National University.
- Gunn, R.G., 2011. Eastern Arrernte rock art and land tenure. *Rock Art Research* 28(2), 225–39.
- Griffith, C.S. & S.M.P. Jack, 2005. Monumental modified speleothem sculpture: new patterns in a class of ancient Maya cave art, in *Making Marks: Graduate studies in rock art research at the new millennium*, eds J.K.K. Huang & E.V. Culley. (American Rock Art Research Association Occasional Paper 5.) Tucson (AZ): ARARA Publications, 1–16.
- Hitchcock, R.K., 2012. Ostrich eggshell jewelry manufacturing and use of ostrich products among San and Bakgalagadi in the Kalahari. *Botswana Notes and Records* 44, 93–105.
- Jones, T., 2017. Disentangling the Styles, Sequences and Antiquity of the Early Rock Art of Western Arnhem Land. PhD thesis, Australian National University.
- Kealy, S., S. O'Connor, Mahirta, *et al.*, in press. Forty-thousand years of maritime subsistence near a changing shoreline on Alor Island (Indonesia). *Quaternary Science Reviews*.
- Langley, M.C. & S. O'Connor, 2016. An enduring shell artefact tradition from Timor-Leste: Oliva bead production from the Pleistocene to Late Holocene at Jerimalai, Lene Hara, and Matja Kuru 1 and 2. *PloS ONE* 11(8), e0161071.
- Maloney, T.R., S. O'Connor & C. Reepmeyer, 2018. Specialised lithic technology of terminal Pleistocene maritime peoples of Wallacea. *Archaeological Research in Asia* 16, 78–87.
- Meacham, W., 2009. *Rock Carvings in Hong Kong*. Hong Kong: William Meacham Publications.
- O'Connor, S., 2003. Nine new painted rock art sites from East Timor in the context of the Western Pacific region. *Asian Perspectives* 42(1), 96–128.
- O'Connor, S., K. Aplin, E. St Pierre & Y.-x. Feng, 2010a. Faces of the ancestors revealed: discovery and dating of a Pleistocene-age petroglyph in Lene Hara Cave, East Timor. *Antiquity* 84, 649–65.

- O'Connor, S., A. Barham, M. Spriggs, P. Veth, K. Aplin & E. St Pierre, 2010b. Cave archaeology and sampling issues in the tropics: a case study from Lene Hara Cave, a 42,000 year old occupation site in East Timor, Island Southeast Asia. *Australian Archaeology* 71(1), 29–40.
- O'Connor, S., S. Kealy, A. Black, *et al.*, in press. The rock art of Kisar Island, Indonesia: a small island with a wealth and diversity of artistic expression. *Journal of Indo-Pacific Archaeology* 44.
- O'Connor, S., Mahirta, S. Kealy, *et al.*, 2019. Kisar and the archaeology of small islands in the Wallacean Archipelago. *Journal of Island and Coastal Archaeology* 14(2), 198–225.
- O'Connor, S., Mahirta, J. Louys, S. Kealy & S. Brockwell, 2018a. New engraving finds in Alor Island, Indonesia extend known distribution of engravings in Oceania. *Archaeological Research in Asia* 15, 116–28.
- O'Connor, S., S.C. Samper Carro, S. Hawkins, S. Kealy, J. Louys & R. Wood, 2017. Fishing in life and death: Pleistocene fish-hooks from a burial context on Alor Island, Indonesia. *Antiquity* 91, 1451–68.
- O'Connor, S., M. Spriggs & P. Veth, 2002. Excavation at Lene Hara Cave establishes occupation in East Timor at least 30,000–35,000 years ago. *Antiquity* 76, 45–9.
- O'Connor, S., D. Tanudirjo, M. Ririmasse, M. Husni, S. Kealy & S. Hawkins, 2018b. Ideology, ritual performance and its manifestations in the rock art of Timor-Leste and Kisar Island, Island Southeast Asia. *Cambridge Archaeological Journal* 28(2), 225–41.
- Pardoe, C., 1988. The cemetery as symbol. The distribution of prehistoric Aboriginal burial grounds in southeastern Australia. *Archaeology in Oceania* 23(1), 1–16.
- Powell, A., S. Shennan & M.G. Thomas, 2009. Late Pleistocene demography and the appearance of modern human behavior. *Science* 324(5932), 1298–301.
- Reepmeyer, C., S. O'Connor, Mahirta, T. Maloney & S. Kealy, 2016. Late Pleistocene/early Holocene maritime interaction in Southeastern Indonesia – Timor Leste. *Journal of Archaeological Science* 76, 21–30.
- Reepmeyer, C., S. O'Connor, Mahirta, S. Kealy & T. Maloney, 2019. Kisar, a small island participant in an extensive maritime obsidian network in the Wallacean Archipleago. *Archaeological Research in Asia* 19, 100139.
- Ross, J., 2013. A continent of nations: the emergence of new regionally distinct rock art styles across Australia. *Quaternary International* 285, 161–71.
- Samper Carro, S.C., J. Louys & S. O'Connor, 2017. Methodological considerations for icthyoarchaeology from the Tron Bon Lei sequence, Alor, Indonesia. *Archaeological Research in Asia* 12, 11–22.
- Samper Carro, S.C., F. Gilbert, D. Bulbeck, *et al.*, 2019. Somewhere beyond the sea: human cranial remains from the Lesser Sunda Islands (Alor Island, Indonesia) provide insights on Late Pleistocene peopling of Island Southeast Asia. *Journal of Human Evolution* 134, 102638.

- Samper Carro, S.C., T.J. Stewart, Mahirta, R. Wood & S. O'Connor, in press. Burial practices in the early mid-Holocene of the Wallacean Islands: a sub-adult burial from Gua Makpan, Alor Island, Indonesia. *Quaternary International*.
- Schapper, A. (ed.), 2014. Papuan Languages of Timor, Alor and Pantar: Sketch grammars (Vol. 1.) Berlin: Mouton de Gruyter, 97–146.
- Shennan, S., 2000. Population, culture history, and the dynamics of culture change. *Current Anthropology* 41, 811–35.
- Shennan, S., 2001. Demography and cultural innovation: a model and its implications for the emergence of modern human culture. *Cambridge Archaeological Journal* 11, 5–16.
- Shipton, C., S. O'Connor, C. Reepmeyer, S. Kealy & N. Jankowski, 2019. Shell adzes, exotic obsidian and inter-island voyaging in the early and middle and Holocene of Wallacea. *Journal of Island and Coastal Archaeology*. DOI: 10.1080/15564894.2019.1581306
- Standish, C.D., M. García-Diez, S. O'Connor & N. V. Oliveira, 2020. Hand stencil discoveries at Lene Hara Cave hint at Pleistocene age for the earliest painted art in Timor-Leste. *Archaeological Research in Asia* 22, 100191.
- Stiner, M.C., 2014. Finding a common bandwidth: causes of convergence and diversity in paleolithic beads. *Biological Theory* 9(1), 51–64.
- Specht, J., 1979. Rock art in the Western Pacific, in Exploring the Visual Art of Oceania: Australia, Melanesia, Micronesia and Polynesia, ed. S.M. Mead. Honolulu (HI): University Press of Hawai'i, 58–82.
- Taçon, P.S.C. & S. Brockwell, 1995. Arnhem Land prehistory in landscape, stone and paint. *Antiquity* 69, 676–95.
- Taçon, P.S., M. Kelleher, G. King & W. Brennan, 2008. Eagle's Reach: a focal point for past and present social identity within the Northern Blue Mountains World Heritage Area, Australia, in Archaeologies of Art: Time, place, and identity, eds I.D. Sanz, D. Fiore & S.K. May. (One World Archaeology 55.) Walnut Creek (CA): Left Coast Press, 195–214.
- Tan, N.H., 2014. Rock art research in Southeast Asia: a synthesis. *Arts* 3, 73–104.
- Vanhaeren, M. & F. d'Errico, 2006. Aurignacian ethnolinguistic geography of Europe revealed by personal ornaments. *Journal of Archaeological Science* 33(8), 1105–28.
- Veth, P., C. Myers, P. Heaney & S. Ouzman, 2016. Plants before farming: the deep history of plant-use and representation in the rock art of Australia's Kimberley region. *Quaternary International* 489, 26–45.
- Wiessner, P., 1984. Reconsidering the behavioral basis for style: a case study among the Kalahari San. *Journal of Anthropological Archaeology* 3(3), 190–234.
- Wilson, M., 2004. Rethinking regional analyses of Western Pacific rock-art, in A Pacific Odyssey: Archaeology and anthropology in the Western Pacific. Papers in honour of Jim Specht, eds V.J. Attenbrow & R. Fullagar.

(Records of the Australian Museum Supplement 29.) Sydney: Australian Museum, 173–86.

- Wilson, M. & C. Ballard, 2018. Rock art of the Pacific: context and intertextuality, in *The Oxford Handbook of the Archaeology and Anthropology of Rock Art*, eds
  B. David & I. McNiven. (Oxford Handbooks online version.) Oxford: Oxford University Press. DOI: 10.1093/oxfordhb/9780190607357.013.41
- Yuwono, P., Mahirta, S. O'Connor, S. Kealy, A. Black & S. Hawkins, 2020. New painted rock art sites in Alor Island, Eastern Indonesia, support a diversity of artistic traditions in the late Holocene. *Rock Art Research* 37(1), 35–45.

#### Author biographies

*Sue O'Connor* is a Distinguished Professor in the Department of Archaeology and Natural History at the Australian National University. Her research focuses on the unique adaptations that were required for colonizing in the Asia Pacific region, including Australia. She has published extensively on the rock art of Timor-Leste and Indonesia.

*Nuno Vasco Oliveira* is an archaeologist and an Honorary Senior Lecturer at the Australian National University. He currently works as a Cultural Heritage Consultant with the UNESCO Office in Kabul, Afghanistan.

*Christopher D. Standish* is a postdoctoral researcher at the University of Southampton. He is an archaeological scientist who specializes in the application of isotope geochemistry to the study of past societies and the environments in which they lived, and has a particular interest in the origins and development of rock art.

*Marcos García-Diez* is a lecturer and researcher in prehistoric archaeology at Complutense University of Madrid (UCM), Spain. His specialist interests are prehistoric art, the origins of symbolic behaviour, chronometric studies in rock art, territoriality and mobility of prehistoric hunter-gatherers and conservation and management of cultural heritage.

*Shimona Kealy* is a postdoctoral researcher in the ARC Centre of Excellence for Australian Biodiversity and Heritage, based at the Australian National University. Her research includes modelling human and animal dispersals through Wallacea to infer early human movement between islands. She has been involved in extensive archaeological surveys and excavations throughout Wallacea.

*Ceri Shipton* is a Fellow in Stone Artefact Analysis at the Australian National University. He has worked on the petroglyphs of the Jubbah Oasis in northern Arabia and their association with Epipalaeolithic and Neolithic artefacts. His current focus is on the Late Pleistocene and Holocene stone artefacts of eastern Wallacea.