Research Article



Community negotiation and pasture partitioning at the Trypillia settlement of Maidanetske

Cheryl A. Makarewicz^{1,*}, Robert Hofmann¹, Mykhailo Y. Videiko² & Johannes Müller¹

¹ Institute for Prehistoric and Protohistoric Archaeology, University of Kiel, Germany

² Scientific Research Laboratory of Archaeology, Borys Grinchenko Kyiv University, Ukraine

* Author for correspondence 🗷 c.makarewicz@ufg.uni-kiel.de



The inhabitants of the vast Chalcolithic Trypillia sites of Eastern Europe required highly organised strategies to meet subsistence needs. Here, the authors use isotopic analyses of faunal remains from Maidanetske, Ukraine, to identify intensive and extensive grazing practices. The former demanded intra-community negotiation to ensure access to high-quality pastures for valuable animals such as dairy cows, suggesting that pasture may have also served socially integrative functions. The simultaneous use of extensive pasturing strategies for cattle placed on different pastureland suggests that landscapes were partitioned, with access determined by cooperation or competition. Maidanetske's dual pasturing system reflects the importance of spatially organised practices in maintaining social structure.

Keywords: Ukraine, Chalcolithic, Trypillia mega-site, isotope analysis, farming, pasturing, social organisation

Introduction

The emergence of extraordinarily large Chalcolithic settlements in the Bug-Dnieper region from the late fifth millennium to the mid-fourth millennium BC marked an unusual trajectory in the evolution of complex societies. Chalcolithic Trypillia mega-settlements often exceeded 200ha and supported thousands of dwellings that were divided by streets and loosely organised into quarters (Chapman *et al.* 2016). Occupied over relatively short periods of a couple of hundred years (Müller *et al.* 2016), these settlements may have hosted either large, permanent populations exceeding 10 000 individuals (Kruts 2008) or much smaller communities of a few thousand during seasonal gatherings or pilgrimage activities. Alternatively, they may have provided permanent habitation in smaller numbers of

Received: 26 October 2020; Revised: 4 March 2021; Accepted: 15 March 2021

[©] The Author(s), 2022. Published by Cambridge University Press on behalf of Antiquity Publications Ltd. This is an Open Access article, distributed under the terms of the Creative Commons Attribution licence (https://creativecommons.org/licenses/by/4.0/), which permits unrestricted re-use, distribution, and reproduction in any medium, provided the original work is properly cited.

contemporaneously occupied houses (Albert et al. 2020). Houses were organised into neighbourhoods (Rassmann et al. 2014), many of which contained pottery workshops, suggesting specialised craft production for neighbourhood consumption (Korvin-Piotrovskiy et al. 2016), along with numerous large 'Assembly Houses' that may have served as communal neighbourhood forums (Chapman et al. 2014). Whether Trypillia communities were lowdensity urban centres (Chapman & Gaydarska 2016), settlements with 'proto-urban' characteristics (Shmagliy & Videiko 2003), agglomerations without a significant rural component (Müller & Pollock 2016), or something entirely different, is as of yet unresolved. In any case, these sites represent a unique intersection between dense occupation and heterarchical forms of social organisation that downplayed hierarchy (Gaydarska et al. 2019; Hofmann et al. 2019). Yet, how these forms of organisation may have been expressed in the landscape, if at all, remains undefined. Analysis of the spatial dynamics of livestock pasturing provides one means by which to examine animal husbandry strategies and social relationships beyond the immediate limits of individual mega-sites. Here, we apply carbon (δ^{13} C) and nitrogen (δ^{15} N) isotope analyses to faunal remains recovered from Maidanetske in order to investigate the relationship between pasture partitioning—the practice of allocating separate pasture grounds to different groups of livestock-and Trypillia social organisation.

The Trypillia mega-site of Maidanetske

Maidanetske lies in central Ukraine, on the Taljanky River, in the Bug-Dnieper interfluve region, where numerous Trypillia settlements were founded throughout the late fifth and early fourth millennium BC (Figure 1). Occupying some 200ha, it is one of the largest so far identified in the region (Shmagliy & Videiko 2003). Approximately 3000 rectangular houses (including 2300 structures intentionally burned after abandonment and 700 unburned structures) were arranged in concentric rings, up to eight deep in some areas, encircling a large, open space of approximately 25ha (Figure 2). The rings of buildings were each separated by 70–100m-wide open areas that were possibly used as public spaces; large buildings located in these areas between the rings—the so-called 'mega-structures' or 'Assembly Houses'—probably served as integrative communal facilities (Hofmann *et al.* 2019). The position of each 'mega-structure' within a cluster of 50–150 smaller dwellings suggests that Maidanetske was organised into distinct neighbourhoods (Müller *et al.* 2016).

Radiocarbon determinations obtained from wood charcoal and animal bones (recovered from dwelling structures, pits, special buildings, ditches and pottery kilns), in combination with stratigraphic analyses, establish four phases of occupation at Maidanetske that took place between c. 3960 and 3650 cal BC, with a peak in activity between 3800 and 3700 cal BC (Müller *et al.* 2016; Ohlrau 2020). Substantial quantities of charred awns (bristle-like appendages) of feather grass (*Stipa* sp.) recovered from the upper cultural layers indicate open steppe grassland in the vicinity of the site (Kirleis & Dreibrodt 2016), while abundant charcoal remains mostly of ash (*Fraxinus*), followed by oak (*Quercus*) and elm (*Ulmus*) attest to the presence of closed canopy forests, as well as mixed open- or riverine woodlands (Dal Corso *et al.* 2019).

Emmer (*Triticum dicoccum*) and einkorn wheat (*T. monococcum*), as well as barley (*Hordeum vulgare*) and garden pea (*Pisum sativum*), were cultivated at Maidanetske, and hazelnuts

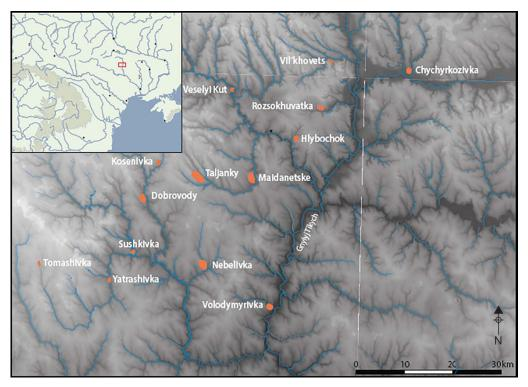


Figure 1. Location of the Trypillia settlement of Maidanetske in Ukraine (c. 3800–3650 cal BC; 48°80'37' N, 30°68'17' E) and roughly contemporaneous Trypillia sites nearby (figure by J. Müller, after Müller et al. 2016).

(*Corylus avellana*) collected (Dal Corso *et al.* 2019), while livestock husbandry focused on cattle, sheep and pigs (Zhuravlov 2008; Dal Corso *et al.* 2019; Table 1).

Faunal remains retrieved from the north-eastern part of the site during the 2014-2016 seasons indicate similar frequencies (based on number of identified specimens (NISP)) of cattle and caprines, each accounting for around 40 per cent of the total assemblage; the remains of domesticated pigs contributed approximately 20 per cent (Dal Corso et al. 2019; Table 1). The assemblage recovered from the south-western part of Maidanetske during the 2013 season indicates intensive exploitation of cattle (approximately 67 per cent based on NISP_{genus}), with some caprine herding (approximately 13 per cent) and pig keeping (10 per cent) (see Table 1). The differences in taxonomic frequencies observed in these two assemblages, as well as for fauna analysed from earlier excavations (Zhuravlov 2008), reflect disparate sample sizes and the different analytical units used to calculate relative abundance (MNI vs NISP), but probably also diachronic shifts in animal exploitation strategies, household variation in animal use and spatial variation in refuse discard across the site. Faunal remains recovered from the 2013 season-the zooarchaeological focus of this studyhighlight the likelihood that differences in household-level animal exploitation practices contributed to intra-site variation in faunal distributions. In the south-western part of the site, faunal remains were recovered from several pits that were adjacent to dwellings and filled with midden waste (Pits 50, 52, 60), or from debris from burnt dwellings (Houses 44, 45-

Cheryl A. Makarewicz et al.

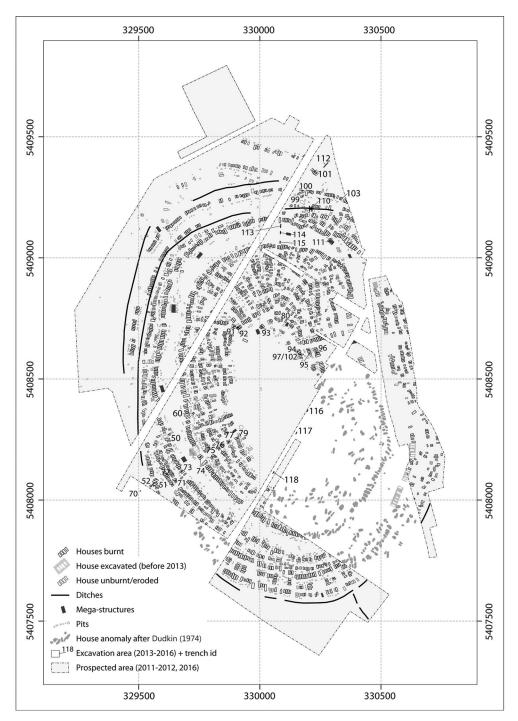


Figure 2. Settlement layout of Maidanetske; the concentric rings are rows of burned and unburned houses (figure by J. Müller, after Müller et al. 2016).

84/aqy.2022.32 Published online by Cambridge University Press	© The Author(s), 2022. Published by Cambridge University Press on behalf of Antiquity Publications Ltd 835	(Orton, in Gayd	arska 2020). Maidanetske, 20 season, this stud
nline	2022	Large mammal	72
by C	2. P	Bos cf. taurus	122
Cambridg	ublished	Bos cf. primigenius	_
le Ur	l by	Equus sp.	2
niversity	Camb	Medium mammal	42
Pres	idge 1 <i>835</i>	Ovis/Capra	19
S	υ°	Ovis cf. aries	3
	nive	Capra cf. hircus	2
	rsity	Sus scrofa	17
	7 Pr	Cervus elaphus	_
	ess on b	Capreolus capreolus	_
	ehal	Alces alces	_
	lf of	Lepus sp.	1
	An	Erinaceidae	-
	tiqu	Vulpes sp.	1
	uty	<i>Canis</i> sp.	4
	Pub	Aves	2
	olica	Total NISP	288

cimens (NISP) and relative faunal frequencies from Maidanetske (different excavation seasons) and Nebelivka

	Maidanetske, 2013 season, this study	% NISP	Maidanetske (Dal Corso <i>et al.</i> 2019)	% NISP	Maidanetske (Zhuravlov 2008)	% NISP	Nebelivka (Orton, in Gaydarska 2020)	% NISF
Large mammal	72	_	_	_	_	_	_	_
Bos cf. taurus	122	72.3	513	38.9	801	68	1063	63.2
Bos cf. primigenius	_	_	-	_	-	_	5	0.1
Equus sp.	2	1.2	4	0.3	17	1	7	0.4
Medium mammal	42	_	_	-	_		-	-
Ovis/Capra	19	11.2	531	40.2	162	14	195	11.6
Ovis cf. aries	3	1.7	_	_	37	3	61	3.6
Capra cf. hircus	2	1.1	_	_	2	_	6	0.4
Sus scrofa	17	10.1	264	20.0	130	11	262	15.6
Cervus elaphus	-	_	4	0.3	19	2	43	2.6
Capreolus capreolus	_	_	1	0.1	_	_	13	0.8
Alces alces	_	_	1	0.1	1	0	_	_
Lepus sp.	1	_	1	0.1	1	0	4	0.2
Erinaceidae	_	_	1	0.1	_	_	_	_
Vulpes sp.	1	_	_	_	_	_	_	_
Canis sp.	4	2.3	_	_	9	1	21	1.2
Aves	2	_	_	_	_	_	2	0.1
Total NISP	288		1320		1179		1683	

50, 52 & 53; see Table S1 in the online supplementary materials (OSM)). A small number of animal bone specimens from Maidanetske were also obtained from deposits on top of the house debris, and in the chernozem (a black soil rich in humus) layers above the house structures. For isotope analyses, bone specimens analysed include those from the 2014 campaign, including from Pits 80-1, 80-2, 80-3 and debris associated with burnt Houses 65 and 66.

The relatively small faunal assemblage recovered from the south-western sector clearly cannot be taken to be representative of Maidanetske as a whole, but it can illuminate the animal management and discard decisions of the households that contributed to the midden deposits. The remains studied highlight the probability that differences in household practices contributed significantly to intra-site variation in faunal distribution. Spatial variation in taxonomic composition, for example, is also apparent in the moderately sized assemblage recovered from the mega-site of Nebelivka, where the frequencies of cattle—the most abundant species—vary widely between house structures, pits and a 'mega-structure', relative to sheep/goat and pigs (Orton, in Gaydarska 2020; Table 1).

Intensive cattle husbandry for dairy and meat production

The intensive exploitation of cattle by individual households at Maidanetske mirrors animaluse patterns identified at other Trypillia settlements (Zhuravlov 2008; Orton, in Gaydarska 2020). Traction-related pathologies identified on cattle bones (Zhuravlov 2008), together with ceramic models of sledges, show that Trypillia cattle were used as draft animals (Ţurcanu & Bejenaru 2015; Shatilo 2017). Cattle also played an important role in the symbolic repertoire of Trypillia communities. They were depicted on pottery (Ţurcanu & Bejenaru 2015), represented as figurines that were perhaps used for ritual purposes (Starkova 2020), and their skulls placed in human burials (Lillie *et al.* 2017). Cattle may have also been used for feasting, as suggested by an unusual deposit identified at Maidanetske consisting of a pit (no. 50 in Figure 2) that contained a large quantity of bowls, bone debris and two complete cattle skulls (Müller *et al.* 2016).

Biometric data collected from appendicular skeletal elements recovered from Maidanetske inform on the demographic composition of cattle herds. Body-size distribution, calculated using the LSI (Log Size Index) method (Meadow 1999), indicates the exploitation of smallbodied, domesticated cattle (Figure 3; Table S2)—a pattern also seen at Nebelivka (Orton, in Gaydarska 2020). The high outlier LSI value of 0.03 (measured from a first phalanx) represents a large-bodied, male animal perhaps used for traction. Mixture analysis, a maximum likelihood method that characterises the mean, standard deviation and proportion of a sampled population consisting of two or more normally distributed groups (Monchot *et al.* 2005), was applied to the LSI distribution using PAST v4.09 [(Hammer *et al.* 2001); outlier representing large-bodied individual removed and Akaike Information Criterion value expressed at two groups]. This analysis indicates even representation of smaller-bodied females and larger-bodied males (Figure 3; female mean = -0.08 ± 0.01 , probability = 52.7 per cent; male mean = -0.04 ± 0.01 , probability = 47.3 per cent).

Epiphyseal fusion data indicate that cattle were slaughtered as adults, with 75 per cent of animals surviving beyond 2.5 years in age (Table 2). Mandibular tooth-wear data (MNI = 5; Table S3) indicate kill-off of cattle at 26-36 months and slightly older, while maxillary

[©] The Author(s), 2022. Published by Cambridge University Press on behalf of Antiquity Publications Ltd.

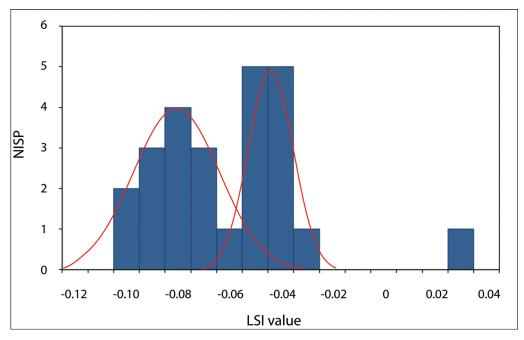


Figure 3. Cattle body-size distribution based on log-transformed index (LSI) values, calculated from length and breadth measurements; the solid line indicates mixture distributions (figure by C. Makarewicz).

deciduous premolars exhibiting moderate wear (dp4; MNI = 2) indicate that younger calves were also slaughtered. Calves are needed to stimulate milk let-down in unimproved breeds. Hence, the harvest of young animals at 6–12 months during the weaning period is consistent with post-lactation slaughter (Gillis *et al.* 2017). For pigs, tooth wear from a small sample of loose mandibular teeth indicates the slaughter of adult animals aged between 18 and 96 months (MNI = 4) and juveniles between 6 and 8 months (Table S3), while the presence of both unfused and fused bones also indicates the kill-off of young and mature animals.

The regular exploitation of cows, along with the kill-off of young adults and adults, together suggest the production of both meat and dairy at Maidanetske. Dairy products, even if generated at low levels, would have supplied proteins and fats for household subsistence throughout much of the year. The slaughter of young adults at approximately 26–36 months and older adults is characteristic of meat production. The retention of cattle to adult-hood also implies that pasture and fodder resources were sufficient to support cattle herds through multiple winters. Although exploited at relatively low intensities, pigs provided an easily renewable supply of meat in smaller quantities that were more easily consumed at the household level. Low-level sheep and goat herding would also have provided meat and presumably milk, skins and possibly fibre for individual households.

Extensive pasturing of sheep, goat and some cattle

Carbon and nitrogen isotope analysis of faunal bone collagen provides insights into animal management decisions that affect livestock dietary intake, including where to pasture animals

© The Author(s), 2022. Published by Cambridge University Press on behalf of Antiquity Publications Ltd.

837

Bos sp.	Fused	Unfused
1 year		
Acetabulum	3	_
Scapula	-	1
1.5 years		
Distal humerus	2	-
Proximal radius	2	-
First phalanx	7	-
Second phalanx	-	-
2.5 years		
Metacarpal	3	1
Metatarsal	2	1
Distal tibia	-	1
Calcaneum	4	-
3.5 years		
Proximal femur	-	-
Distal femur	-	-
4 years		
Proximal humerus	-	-
Distal radius	-	-
Proximal tibia		1
Proximal ulna	_	_

Table 2. Epiphyseal fusion data for *Bos* sp. from Maidanetske. Age at epiphyseal fusion according to Silver (1969).

Table 3. Summary statistics for carbon (δ^{13} C) and nitrogen (δ^{15} N) isotope values for cattle (*Bos* sp.), sheep (*Ovis aries*), goat (*Capra hircus*) and pig (*Sus scrofa*) from Maidanetske.

	N	Mean δ ¹³ C (‰)	Range δ ¹³ C (‰)	Mean δ ¹⁵ N (‰)	Range δ ¹⁵ N (‰)
Bos cf. taurus (cluster A)	6	-20.1±0.6	-19.1 to -20.7	11.3±1.1	10.1–12.7
Bos cf. taurus (cluster B)	9	-20.4 ± 0.2	-20.1 to -20.9	7.2±0.8	6.3-8.2
Capra cf. hircus	7*	-19.9 ± 0.4	-19.9 to -20.9	7.9±1.9	6.4–11.9
Ovis cf. ovis	11^{*}	-20.7 ± 0.3	-19.8 to -20.7	7.9±1.5	5.6-11.2
Sus scrofa	7	-20.0 ± 0.3	-19.6 to -20.7	11.9±0.8	10.8–13.2

* Sheep and goat include specimens from the 2014 excavation season not described in Table 1.

and whether to place fewer or more livestock on pastures (extensive *vs* intensive pasturing) (Makarewicz 2018). At Maidanetske, bovid livestock exhibit similar carbon isotope values averaging $-20.3\%\pm0.4$ (range = -20.9 to -19.1%; Table 3; Table S4). Consequently, carbon isotope values of vegetation ingested by livestock range from approximately -26% to -24% (accounting for a -5% diet-collagen fractionation factor), indicating that cattle, sheep and goats all grazed on open C₃ pastures, with no discernible input from ¹³C-enriched C₄ species, water-stressed C₃ vegetation, or ¹³C-depleted seasonally inundated floodplain flora.

Notably, these carbon isotope values are considerably higher than those that would be expected for herbivores foraging in heavily wooded forest, confirming that cattle and caprines at Maidanetske were pastured on open grasslands. In forests, understorey growth is depleted in ¹³C due to recycling of CO₂ trapped under the leaf canopy and decreased photosynthesis rates caused by low light conditions (Broadmeadow & Griffiths 1993). While the carbon isotopic composition of herbivores grazing in dense forest varies according to local environmental and habitat conditions (Stevens *et al.* 2006), herbivore bone collagen δ^{13} C values ranging from -25‰ to -22‰ are thought to reflect foraging under forest canopy, with lower carbon isotope values expected for dense forest cover and higher values for light forest canopy (Drucker *et al.* 2011). Collagen δ^{13} C values ranging from approximately -23‰ to -19‰ (mean = -20.9‰) for Neolithic and Eneolithic faunal remains from the Bug-Dnieper interfluve demonstrate that both canopied woodland and more open landscapes were present during these periods (Figure 4; Table S5); directly defining the carbon (and nitrogen) isotopic composition of vegetation undisturbed by livestock grazing at Maidanetske was not possible due to the general paucity of wild taxa in the faunal assemblage.

The higher carbon isotope values exhibited by Maidanetske bovid livestock relative to (E)Neolithic wild fauna may reflect new pressures on woodland resources, intensification of herding activities, or both. At Nebelivka, occupation of which overlapped that at Maidanetske (Millard, in Gaydarska 2020), livestock exhibit overall carbon isotopic similarity with animals from Maidanetske. Some Nebelivka cattle (which possibly include aurochs; see Table 1), however, exhibit lower values, approaching approximately -22‰, which is consistent with foraging in lightly canopied woodlands, and also higher values up to approximately -19.5%, which is associated with grazing in more open pastures (Figure 4b). The absence of forest pasturing at Maidanetske as seen in the carbon isotope record—despite charcoal evidence indicating the presence of woodland species associated with canopied forest nearby-may reflect the cumulative effects of long-term harvesting pressures on woodland resources and/or the intensification of cattle husbandry in Trypillia animal management systems. Maintaining a steady wood supply for house building and other construction, as well as for fuel, was important at Maidanetske (Dal Corso et al. 2019). Intensive wood harvesting would have reduced forest density, while steady woodland grazing would have impeded tree regeneration (e.g. Bernes et al. 2018). Both practices would have encouraged the growth of ¹³C-enriched steppe grasslands and open pasturelands. Despite Maidanetske's location adjacent to the Taljanky River, floodplain grazing is not evident in the carbon isotopes of bovid livestock. Riparian environments typically support plants depleted in ¹³C due to seasonal inundation of soils (Fan et al. 2018).

Dual pasturing systems in use at Maidanetske

Pronounced nitrogen isotopic differences visible in the bovid livestock from Maidanetske reflect variation in animal pasturing strategies that affect the nitrogen isotopic composition of soils and plants. Cattle in particular exhibit an unusually wide range in δ^{15} N values, ranging from 6.3–12.7‰ (Table 3). K-means cluster analysis separating the cattle into two groups indicates that cluster A (Mdn = 11.1‰) exhibited higher nitrogen isotope values than cluster B (Mdn = 7.5‰); a non-parametric Mann-Whitney test indicated that this difference is statistically significant (U = 0, z = -3.1258, p = 0.0018). The isotopic

 $^{\odot}$ The Author(s), 2022. Published by Cambridge University Press on behalf of Antiquity Publications Ltd

840

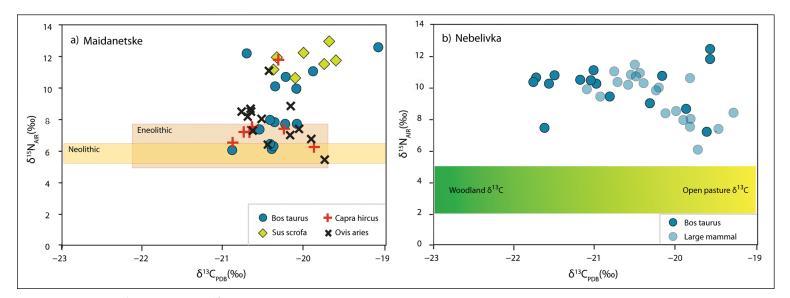


Figure 4. a) Carbon ($\delta^{13}C$) and nitrogen ($\delta^{15}N$) isotope values of cattle (Bos sp.; blue circles), sheep (Ovis sp.; black X'), goats (Capra sp.; red cross) and pig (Sus scrofa; green diamonds) from Maidanetske. Orange boxes indicate the range of isotope values for wild fauna from Neolithic and Eneolithic sites located in the Bug-Dnieper interfluve region (Lillie et al. 2011, 2017; see Table S3); b) $\delta^{13}C$ and $\delta^{15}N$ values of cattle (blue circles) and large mammals (small light blue circles, likely Bos sp.) from Nebelivka (Chapman et al. 2018; Millard, in Gaydarska 2020: 408). The gradient bar indicates the estimated range of collagen $\delta^{13}C$ values expected for animals grazing in woodland pastures (green) and open pastures (yellow), as well as the general nitrogen isotopic composition of temperate environment floral growth in foodwebs unperturbed by grazing and anthropogenic modification of soils (figure by C. Makarewicz).

compositions of Neolithic and Eneolithic wild fauna demonstrate animals that foraged in vegetation undisturbed by intensive livestock grazing, exhibiting low nitrogen isotope values that average 6.3‰ (Figure 4; Table S5). The considerable ¹⁵N-enrichment in some cattle (cluster A) relative to other cattle (cluster B), sheep and goats clearly indicates that cluster A cattle were intensively grazed—probably at high stocking rates—on pastures that regularly received animal manure. The addition of mineral nutrients and organic matter through manuring contributes to ¹⁵N-enrichment of soils via bacterially mediated reactions that preferentially discriminate against isotopically lighter ¹⁴N to produce ¹⁵N-enriched soil nitrogen pools accessed by plants (Kendall *et al.* 2007). Thus, manuring increases the δ^{15} N values of soils and associated flora (Bogaard *et al.* 2007; Fraser *et al.* 2011; Makarewicz 2014). Intensive herbivore grazing also promotes, in general, leaching of nitrates (NO₃⁻), ammonia (NH₃) volatilisation, and denitrification processes that produce ¹⁵N-enriched residual substrates and, thus, higher foliar δ^{15} N values (Robinson 2001; Frank *et al.* 2004). Altogether, higher grazing intensities and/or stocking rates are generally associated with higher herbivore tissue δ^{15} N values (see Szpak 2014).

Previous work has demonstrated that sheep herds intensively grazed as part of large, multispecies herds on spatially restricted pastures exhibit a 2‰ increase in nitrogen isotope values for tissues that formed during the period of intensive grazing-a direct result of their ingestion of ¹⁵N-enriched pasture fertilised with manure (Makarewicz 2014). The wide nitrogen isotopic spacing between the two cattle groups at Maidanetske suggests that cattle yielding high δ^{15} N values were intensively grazed, probably within a spatially limited pasture area, on a consistent basis. These animals may have included valuable female cattle (i.e. dairying herds), possibly grazed in pastures located close to the settlement to safeguard against rustling and to facilitate milking. The open spaces in the centre of Trypillia settlements, often interpreted as a central enclosure for cattle or, possibly, an agricultural area that was converted to a winter-feeding ground after crops were harvested, may have served as such a pasture. Whether these central, open spaces supported such quotidian subsistence activities, or functioned as a space for ceremonial and regional meetings (e.g. Gaydarska et al. 2019)-or both-the intensive pasturing of some (but not all) cattle would have required coordination between households, and suggests that some open areas, whether internal or external to the settlement, were managed social spaces.

The low δ^{15} N values exhibited by some cattle, domesticated sheep and goats from Maidanetske—similar to wild fauna—suggest that these livestock were herded using an extensive pasturing strategy that dispersed animals widely across multiple pastures. Extensive grazing connected with low stocking rates is associated with lower δ^{15} N plant values (Frank *et al.* 2004; Makarewicz 2014; Szpak 2014). Furthermore, the considerable isotopic variation within Maidanetske bovid livestock exhibiting low δ^{15} N values (cluster B) suggests that animals were variously allocated to diverse pastures, probably according to livestock species, age and/or sex, or intra-community social relationships that influenced pasture access rights. Although it is unclear whether animals were husbanded by individual households or herds were collectively managed by several households within the community, the combination of limited pasture near settlements and proximity—to each other and to Maidanetske—of other, roughly contemporaneous Trypillia settlements, spaced out at approximately 15km intervals within the Bug-Dnieper interfluve (Figure 1), suggests that communities competed

[©] The Author(s), 2022. Published by Cambridge University Press on behalf of Antiquity Publications Ltd.

or cooperated for grazing resources and that pasture access was constantly negotiated. An extensive pasturing system that distributed animals across the landscape would have also helped maintain a number of animals sufficient for subsistence purposes, regardless of whether the settlement was seasonally occupied by a smaller community or inhabited year-round by a large population.

The use of both extensive and intensive pasturage systems probably entailed different modes of social negotiation to ensure consistent access to forage for livestock. The very high and low nitrogen isotope values exhibited by cattle and large mammals from Nebelivka suggest that the establishment of dual intensive and extensive pasturing systems was underway even earlier, by c. 4000–3750 BC, although the absence of clear nitrogen isotopic grouping within bones identified as belonging to cattle-contrasting to the pattern seen at Maidanetske-may indicate that the dedicated partitioning of cattle into separate pastures was a slightly later development (Figure 4b). Variation in extensive pasture usage, as reflected in nitrogen isotope variation in cattle (cluster B) from Maidanetske, may have been due to careful partitioning of the landscape, determined by pasture availability, intra-community affiliations or inter-settlement access rights. Strong inter-household affiliations, evidenced in the close clustering of dwellings but separation between the clusters that were often further delineated by ditches and lines of pits (Chapman et al. 2014; Rassmann et al. 2014), suggest that social partitioning expressed within Trypillia settlements may have been further projected onto the landscape. Yet, intensive pasturing of some cattle (cluster A) at Maidanetske also reflects the special character of Trypillia communities-one characterised by a strong cooperative ethos that downplayed social hierarchy within the settlement via integrative socio-political structures.

Pig rearing at Maidanetske

Pig husbandry practices in the ancient world ranged from loose supervision of herds feeding on pannage to highly controlled stall feeding of single animals for rapid weight gain (Halstead & Isaakidou 2011). Extensively husbanded pigs that forage in woodlands for plant food, as well as insects and worms, typically yield low nitrogen isotope values (Balasse et al. 2013; Hammond & O'Connor 2013). Free-ranging pigs from the early sixth-millennium BC Neolithic settlement of Mağura-Boldul (Romania), for example, show $\delta^{15}N$ values of 6.7–6.9‰ (Balasse et al. 2013). In contrast, pigs from Maidanetske yield high $\delta^{15}N$ values averaging 11.5‰, indicating that swine were not managed under a pannage system but fed in an anthropogenic environment. High δ^{12} N values in pigs and nitrogen isotopic similarity between pigs and cattle (cluster A), the latter which fed on ¹⁵N-enriched plants, may indicate that pigs were eating plant-based foods, such as cereal grains or crop residues; if this is the case, agricultural activities at Maidanetske involved the manuring of cultivation plots. Dung, especially if concentrated in spatially restricted pastures grazed by cattle, would have been easy to collect and transfer to fields to improve soil fertility and increase crop yields. Or, cattle may have been grazed on harvested fields to feed on crop stubble and to fertilise the fields directly. If pigs did ingest cereal crops, their high nitrogen isotope values would indicate that fields were regularly manured at Maidanetske, as sporadic fertilising has little effect on plant δ^{15} N values (Fraser *et al.* 2011).

[©] The Author(s), 2022. Published by Cambridge University Press on behalf of Antiquity Publications Ltd.

While it cannot be excluded that pigs ate some meat or dairy scraps, significant ingestion of protein would probably result in nitrogen isotope values in pigs higher than those observed in herbivorous cattle (Figure 4a). Comparison with the high δ^{15} N values of 10.0–14.3‰ yielded by archaeological fish remains from the Middle and Lower Dnieper region (Budd & Lillie 2020) indicates that the pigs at Maidanetske did not eat fish. Pigs may have been intentionally fed kitchen refuse and meal scraps, or their diets indirectly augmented by foraging on food waste within the settlement. Either feeding strategy would have served the same purpose. First, the conversion of human food discard into food for pigs ensured the consistent generation of fatty meat and lard. Although the relatively low frequency of pigs at Maidanetske indicates that meat production through pig rearing was of lesser importance, pigs that fed on food discard would have more quickly gained weight and attained a larger body size for household consumption (e.g. Halstead & Isaakidou 2011). Second, these husbandry choices would have served as an effective refuse management strategy—one that quickly removed household food discard and, consequently, disease-carrying vermin from the settlement.

House burning was commonly practised at Trypillia settlements, and is variously interpreted as a deliberate act associated with ritual activities and the closing down of structures or to prevent disease by eliminating pests, amongst other explanations (Chapman 1999). Recent genomic work identifying the spread of plague (*Yersinia pestis*) in Neolithic populations across Europe posits that *Y. pestis* lineages emerged in Trypillia settlements, citing close contact between both humans and livestock, as well as the accumulation of food waste that attracted vermin, creating disease vectors that ultimately contributed to the decline of Neolithic populations in Western Eurasia and Europe (Rascovan *et al.* 2019). The isotopic data presented here indicating that most cattle and caprines were husbanded via an extensive pasturing system and that pigs fed on human food discard, however, suggest that Trypillia settlements effectively managed their waste.

Conclusion

The intensive grazing of some cattle, probably dairy cows, at high stocking rates in spatially restricted pastures suggests that high-quality pasture was a limited resource at Maidanetske and that pasture access was negotiated between households, or, if cattle were communally held by several households, through integrative activities perhaps directed within the built environments of 'mega-structures'. The practice of intensive pasturing itself therefore may have also served socially cohesive functions. Cattle dung, concentrated on specific pastures, may have also been a community resource, available for routine fertilising of agricultural plots. If this was the case, agricultural activities were also tied into the community, even if cropping was undertaken at the household level. At the same time, the partitioning of the local landscape, exemplified in extensive pasturing systems and the different roles played by domesticated animals in those landscapes, also suggests that access to pastures was further determined by intra- and inter-community cooperation or competition. Altogether, this attests to the deep-seated role of careful spatial calculations—most visible within the concentric planning and layout of Trypillia mega-sites—in maintaining and reifying Trypillia social organisation.

Acknowledgements

Faunal materials were provided by joint excavations conducted by the Ukrainian National Academy of Science, the Borys Grinchenko University Kyiv, the Roman Germanic Commission of the German Archaeological Institute, and the University of Kiel.

Funding statement

The 2013 and 2014 excavation seasons were financed by the Institute for Prehistoric and Protohistoric Archaeology (Lehrstuhl Urgeschichte) and the Deutscheforschungsgemeinschaft (project no. GSC 208). Isotope analyses were funded by the Archaeological Stable Isotope Laboratory (ASIL) and faunal analyses supported by the Zooarchaeology Laboratory, University of Kiel. This research was also supported by the DFG (SFB 1266/290391021; R.H., J.M.) and the European Research Council (ERC) under the European Union's Horizon 2020 Research and Innovation Programme (Grant Agreement no. 772957-ASIAPAST; C.A.M.).

Supplementary material

To view supplementary material for this article, please visit https://doi.org/10.15184/aqy. 2022.32

References

- ALBERT, B. et al. 2020. What was the ecological impact of a Trypillia megasite occupation? Multi-proxy palaeoenvironmental investigations at Nebelivka, Ukraine. Vegetation History and Archaeobotany 29: 15–34. https://doi.org/10.1007/s00334-019-00730-9
- BALASSE, M. et al. 2013. Early herding at Magura-Boldul lui Mos Ivanus (early sixth millennium BC, Romania): environments and seasonality from stable isotope analysis. European Journal of Archaeology 16: 221–45. https://doi.org/10.1179/1461957112Y. 0000000028
- BERNES, C. *et al.* 2018. Manipulating ungulate herbivory in temperate and boreal forests: effects on vegetation and invertebrates: a systematic review. *Environmental Evidence* 7: 13. https://doi.org/10.1186/s13750-018-0125-3
- BOGAARD, A., T.H.E. HEATON, P. POULTON & I. MERBACH. 2007. The impact of manuring on nitrogen isotope ratios in cereals: archaeological implications for reconstructing the diet and crop management practices. *Journal of Archaeological Science* 34: 335–43. https://doi.org/10.1016/j.jas.2006.04.009

- BROADMEADOW, M.S.J. & H. GRIFFITHS. 1993.
 Carbon isotope discrimination and the coupling of CO₂ fluxes within forest canopies, in
 J.R. Ehleringer, A.E. Hall & G.D. Farquhar (ed.) *Stable isotopes and plant carbon-water relations*: 109–30. San Diego (CA): Academic.
 https://doi.org/10.1016/B978-0-08-091801-3. 50015-5
- BUDD, C. & M.C. LILLIE. 2020. The prehistoric populations of Ukraine: stable isotope studies of fisher-hunter-forager and pastoralist-incipient farmer dietary pathways, in M.C. Lillie & I.D. Potekhina (ed.) *Prehistoric Ukraine: from the first hunters to the first farmers*: 283–307. Oxford: Oxbow. https://doi.org/10.2307/j.ctv13nb9rs.13
- CHAPMAN, J. 1999. Deliberate house-burning in the prehistory of Central and Eastern Europe, in A. Gustafsson & H. Karlsson (ed.) *Glyfer och arkeologiska rum: en vänbok till Jarl Nordbbladh*: 113–26. Göteborg: Institutionen för arkeologi, Universitet Göteborg.
- CHAPMAN, J. & B. GAYDARSKA. 2016. Low-density urbanism: the case of the Trypillia group of Ukraine, in M. Fernández-Götz & D. Krause (ed.) *Eurasia at the dawn of history: urbanization*

[©] The Author(s), 2022. Published by Cambridge University Press on behalf of Antiquity Publications Ltd.

and social change: 81–105. New York: Cambridge University Press.

https://doi.org/10.1017/9781316550328.006

- CHAPMAN, J., B. GAYDARSKA & D. HALE. 2016. Nebelivka: assembly houses, ditches, and social structure, in J. Müller, K. Rassmann & M. Videiko (ed.) *Trypillia mega-sites and European prehistory: 4100–3400 BCE*: 117–32. London: Routledge.
- CHAPMAN, J. *et al.* 2014. Architectural differentiation on a Trypillia mega-site: preliminary report on the excavation of a mega-structure at Nebelivka, Ukraine. *Journal of Neolithic Archaeology* 16: 135–56.
- DAL CORSO, M. et al. 2019. Modelling landscape transformation at the Chalcolithic Tripolye mega-site of Maidanetske (Ukraine): wood demand and availability. *The Holocene* 29: 1622–36.

https://doi.org/10.1177/0959683619857229

- DRUCKER, D.G. *et al.* 2011. Evolution of habitat and environment of red deer (*Cervus elaphus*) during the Late Glacial and Early Holocene in eastern France (French Jura and the western Alps) using multi-isotope analysis (δ^{13} C, δ^{15} N, δ^{18} O, δ^{34} S) of archaeological remains. *Quaternary International* 245: 268–78. https://doi.org/10.1016/j.quaint.2011.07.019
- DUDKIN, V.P. *et al.* 1978. Geofizichskay razvedka krupnyh tripolskih poselenij, in V.F. Gening (ed.) *Ispolzovanie Metodov Estestvennyh Nauk v Archaeologii.* 33–45. Kyiv: Naavkova Dumka.
- FAN, R., T. MOROZUMI, T.C. MOAXIMOV & A. SUGIMOTO. 2018. Effect of floods on the δ^{13} C values in plant leaves: a study of willows in north-eastern Siberia. *Peer J: Plant Biology* 6: e5374. https://doi.org/10.7717/peerj.5374
- FRANK, D.A., R.D. EVANS & B.F. TRACY. 2004. The role of ammonia volatilization in controlling the natural ¹⁵N abundance of a grazed grassland. *Biogeochemistry* 68: 169–78. https://doi.org/10.1023/B:BIOG.0000025736. 19381.91
- FRASER, R.A. et al. 2011. Manuring and stable nitrogen isotope ratios in cereals and pulses: towards a new archaeobotanical approach to the inference of land use and dietary practices. *Journal of Archaeological Science* 38: 2790–804. https://doi.org/10.1016/j.jas.2011.06.024
- GAYDARSKA, B. (ed.). 2020. Early urbanism in Europe: the Trypillia megasites of the Ukrainian

forest-steppe. Warsaw: DeGruyer Open Poland. https://doi.org/10.1515/9783110664959

- GAYDARSKA, B., M. NEBBIA & J. CHAPMAN. 2019. Trypillia megasites in context: independent urban development in Chalcolithic Eastern Europe. *Cambridge Archaeological Journal* 30: 97–121. https://doi.org/10.1017/S0959774319000301
- GILLIS, R.E. *et al.* 2017. The evolution of dual meat and milk cattle husbandry in Linearbandkeramik societies. *Proceedings of the Royal Society B: Biological Sciences* 284: 20170905. https://doi.org/10.1098/rspb.2017.0905
- HALSTEAD, P. & V. ISAAKIDOU. 2011. A pig fed by hand is worth two in the bush: ethnoarchaeology of pig husbandry in Greece and its archaeological implications, in U. Albarella & A. Trentacoste (ed.) *Ethnozooarchaeology: the present and past of human-animal relationships*: 160–74. Oxford: Oxbow. https://doi.org/10.2307/j.ctvh1dwvg.20
- HAMMER, Ø., D.A.T. HARPER & P.D RYAN. 2001. PAST: paleontological statistics software package for education and data analysis. *Palaeontologia Electronica* 4: 1–9.
- HAMMOND, C. & T. O'CONNOR. 2013. Pig diet in medieval York: carbon and nitrogen stable isotopes. Archaeological and Anthropological Sciences 5: 123–27. https://doi.org/10.1007/s12520-013-0123-x
- HOFMANN, R. *et al.* 2019. Governing Tripolye: integrative architecture in Tripolye settlements. *PLoS ONE* 14: e0222243.
- https://doi.org/10.1371/journal.pone.0222243 KENDALL, C., E.M. ELLIOT & S.D. WANKEL. 2007. Tracing anthropogenic inputs of nitrogen to ecosystems, in R. Michener & K. Lathja (ed.) *Stable isotopes in ecology and environmental sciences*: 375–449. Malden: Blackwell. https://doi.org/10.1002/9780470691854.ch12
- KIRLEIS, W. & S. DREIBRODT. 2016. The natural background: forest, forest steppe or steppe environment, in J. Müller, K. Rassmann & M. Videiko (ed.) *Trypillia mega-sites and European prehistory: 4100–3400 BCE*: 171–79. London: Routledge.
- KORVIN-PIOTROVSKIY, A.G., R. HOFMANN, K. RASSMANN & M.Y. VIDEIKO. 2016. Pottery kilns in Trypillian settlements: tracing the division of labour and the social organisation of Copper Age communities, in J. Müller, K. Rassmann & M.Y. Videiko (ed.) *Trypillia*

[©] The Author(s), 2022. Published by Cambridge University Press on behalf of Antiquity Publications Ltd.

mega-sites and European prehistory: 4100–3400 BCE: 221–52. London: Routledge.

- KRUTS, V. 2008. Giant settlements of the Tripolian Culture, in A.G. Korvin-Piotrovksiy &
 F. Menotti (ed.) *Tripolye Culture in Ukraine: the giant-settlement of Talianki, IANANU*: 42–48. Kiev: National Academy of Sciences of Ukraine.
- LILLIE, M., C. BUDD & I.D. POTEKHINA. 2011. Stable isotope analysis of prehistoric populations from the cemeteries of the Middle and Lower Dnieper Basin, Ukraine. *Journal of Archaeological Science* 36: 57–68. https://doi.org/10.1016/j.jas.2010.08.010
- LILLIE, M. *et al.* 2017. First isotope analysis and new radiocarbon dating of Trypillia (Tripolye) farmers from Verteba Cave, Bilche Zolote, Ukraine. *Documenta Praehistorica* 44: 306–24. https://doi.org/10.4312/dp.18
- MAKAREWICZ, C.A. 2014. Winter pasturing practices and variable fodder provisioning detected in nitrogen (δ^{15} N) and carbon (δ^{13} C) isotopes in sheep dentinal collagen. *Journal of Archaeological Science* 41: 502–10.

https://doi.org/10.1016/j.jas.2013.09.016

 2018. Stable isotopes in pastoralist archaeology as indicators of diet, mobility and animal husbandry practices, in A. Ventresca-Miller & C.A. Makarewicz (ed.) *Isotopic approaches to pastoralism in prehistory*: 141–58. London: Taylor & Francis.

MEADOW, R.H. 1999. The use of size index scaling techniques for research on archaeozoological collections from the Middle East, in C. Becker, H. Manhart, J. Peters & J. Schibler (ed.) *Historia animalium ex ossibus*: 285–300. Rahden: Marie Leidorf.

MONCHOT, H., M. MASHKOUR & J-D. VIGNE. 2005. Kernel smoothing and mixture analysis for the determination of the sex ratios at death, at the beginning of the domestication of ungulates, in J-D. Vigne, D. Helmer & J. Peters (ed.) *The first steps of animal domestication*: 55–60. Oxford: Oxbow.

MÜLLER, J. & S. POLLACK. 2016. Trypillia and Uruk, in J. Mueller, K. Rassmann & M. Videiko (ed.) *Trypillia megasites and European history 4100– 3400 BCE*: 281–87. London: Routledge. https://doi.org/10.4324/9781315630731

Müller, J. *et al.* 2016. Chronology and demography: how many people lived in a mega-site?, in J. Müller, K. Rassmann & M.Y. Videiko (ed.) *Trypillia mega-sites and European prehistory: 4100–3400 BCE*: 133–70. London: Routledge.

https://doi.org/10.4324/9781315630731 OHLRAU, R. 2020. Maidanets'ke: development and decline of a Trypillian mega-site in Central Ukraine. Leiden: Sidestone.

RASCOVAN, N. *et al.* 2019. Emergence and spread of basal lineages of *Yersinia pestis* during the Neolithic decline. *Cell* 176: 295–305. https://doi.org/10.1016/j.cell.2018.11.005

RASSMANN, K. *et al.* 2014. High-precision Tripolye settlement plans, demographic estimations and settlement organization. *Journal of Neolithic Archaeology* 16: 63–95. https://doi.org/10.12766/jna.2014.3

ROBINSON, D. 2001. Δ^{15} N as an integrator of the nitrogen cycle. *Trends in Ecology & Evolution* 16: 153–62. https://doi.org/10.1016/S0169-5347(00) 02098-X

SHATILO, L. 2017. Ornaments and signs on the sledge models from Talianki (2012 excavation): art or a source of information?, in C.-E. Ursu, A. Poruciuc & C.-M. Lazarovici (ed.) *From symbols to sign: signs, symbols, rituals in sanctuaries*: 177–85. Suceava: Karl. A. Romstorfer.

SHMAGLIY, N. & M.Y. VIDEIKO. 2003. Maidanetske: proto-city of the Tripolye Culture. *Stratum Plus* 2: 44–136.

SILVER, I. 1969. The ageing of domestic animals, in D.R. Brothwell & E.S. Higgs (ed.) Science and archaeology: 283–302. London: Thames & Hudson.

STARKOVA, S. 2020. Figurines of the Tripolye Culture from the Nemirov settlement: new materials from the old collection. *Camera Praehistorica* 4: 94–108. https://doi.org/10.31250/2658-3828-2020-1-

https://doi.org/10.31250/2658-3828-2020-1-93-108

STEVENS, R., M. LISTER & R.E.M. HEDGES 2006. Predicting diet, trophic level, and paleocology from bone stable isotope analysis: a comparative study of five red deer populations. *Oecologia* 149: 12–21.

https://doi.org/10.1007/s00442-006-0416-1

SZPAK, P. 2014. Complexities of nitrogen isotope biogeochemistry in plant-soil systems: implications for the study of ancient agricultural and animal management practices. *Frontiers in*

[©] The Author(s), 2022. Published by Cambridge University Press on behalf of Antiquity Publications Ltd.

Community negotiation and pasture partitioning at the Trypillia settlement of Maidanetske

Plant Science 5: 288. https://doi.org/10.3389/fpls.2014.00288

ŢURCANU, S. & L. BEJENARU. 2015. Data regarding the usage of animal traction within the Cucuteni-Tripolye cultural context, in V. Spinei, N. Ursulescu & V. Cotiugă (ed.) Orbis praehistoriae: Mircea Petrescu-Dîmbovița-in memoriam: 197–242. Iași: Universității Alexandru Ioan Cuza.

ZHURAVLOV, O.P. 2008. Animal husbandry and mythology in Trypilian tribes on the territory of Ukraine. Kiev: Shliakh (in Ukrainian).