Short Communication

Decline of *Propithecus diadema edwardsi* and *Varecia variegata variegata* (Primates: Lemuridae) in south-east Madagascar

Shawn M. Lehman, Jonah Ratsimbazafy, Andry Rajaonson and Sabine Day

Abstract This paper describes the results of field surveys for two Endangered lemurs, Milne-Edward's sifaka *Propithecus diadema edwardsi* and the black and white ruffed lemur *Varecia variegata variegata*, in the unprotected Fandriana-Marolambo forest corridor in south-east Madagascar. Published range maps show *P. d. edwardsi* and *V. v. variegata* present in the corridor, although few surveys have been conducted in this area. A total of 292.9 km of surveys were conducted at eight sites in the corridor but *P. d. edwardsi* and *V. v. variegata* were each located at only one site. Absence of these

Lemurs are endemic to Madagascar and are one of the highest global conservation priorities (Lehman, in press). The conservation of lemurs is a serious issue because of the effects of extreme deforestation and hunting pressures (Plate 1). Only an estimated 10% of the original forest cover remains in Madagascar (Green & Sussman, 1990). Deforestation is mainly due to slash-and-burn agriculture and selective logging by local people. Many lemurs are hunted, including in protected areas (Goodman & Raselimanana, 2003). Thus, it is important to provide conservation authorities with up-to-date data on the distribution of lemurs.

Milne-Edward's sifaka *Propithecus diadema edwardsi* and the black and white ruffed lemur *Varecia variegata variegata* are endemic to the humid forests of south-east and eastern Madagascar, respectively. They are both categorized as Endangered on the IUCN Red List (IUCN, 2004). Information on the ecology and behaviour of these lemurs mostly comes from Ranomafana National Park in the south-east (Fig. 1) and Betampona Natural Reserve in the east (Britt *et al.*, 2002; Pochron *et al.*, 2004). Although

Shawn M. Lehman (Corresponding author) Department of Anthropology, University of Toronto, 100 St. George Street, Toronto, Ontario, M5S 3G3, Canada. E-mail slehman@chass.utoronto.ca

Jonah Ratsimbazafy*, Andry Rajaonson and Sabine Day Department of Paleontology, University of Antananarivo, Antananarivo, Madagascar.

*Also at: Durrell Wildlife Conservation Trust, Antananarivo, Madagascar.

Received 5 November 2004. Revision requested 17 January 2005. Accepted 15 April 2005.

© 2006 FFI, Oryx, 40(1), 108-111 doi:10.1017/S0030605306000019 Printed in the United Kingdom

species at other sites may be the combined result of altitudinal and anthropogenic effects. Conservation plans for *P. d. edwardsi* and *V. v. variegata* are complicated because gaps in forest cover prevent dispersal of conspecifics from nearby protected areas. Conservation authorities should be cautious in using range maps based on the presumed distribution of lemur species.

Keywords Distribution, lemurs, Madagascar, *Propithecus diadema edwardsi, Varecia variegata variegata*.

these two areas are 432 km apart, range maps show that V. v. variegata has a continuous distribution between these protected areas (Mittermeier *et al.*, 1994), and *P. d. edwardsi* a continuous distribution in the Fandriana-Marolambo forest corridor between the Mangoro and Manapatrama Rivers (Fig. 1). The Fandriana-Marolambo forest corridor is one of the largest (*c.* 250,000 ha) tracts of unprotected forest in south-east Madagascar (Lehman, 2000). However, in preliminary surveys, few sightings were made of these two species in forests near the corridor (Irwin *et al.*, 2005). In this paper we report on the distribution of *P. d. edwardsi* and *V. v. variegata* in this corridor.

The Fandriana-Marolambo forest corridor (Fig. 1) comprises predominantly mid altitude humid forest surrounded by agriculture and impoverished grasslands. This forest type comprises endemic species of *Tambourissa* (Monimiaceae), *Ephippiandra* (Monimiaceae) and *Ocotea* (Lauraceae), and there is also a high diversity of bamboos (Graminaceae) and epiphytes (Lowry *et al.*, 1997). The canopy is continuous and low (*c*. 10 m in height), and emergent trees reach 25 m.

Surveys were conducted at eight sites in the corridor. Sites 1–2 were located in the northernmost section of the corridor and sites 3–7 in the main body of the corridor (Lehman, 2000). Site 8 was in the Vohibola forest fragment (Lehman *et al.*, in press). A total of 1–6 transects of varying length were established at each site. Transects were marked every 10 m with flagging tape. We walked slowly (0.5–1.0 km h⁻¹) along each transect twice per day at 07.00–11.00 and 14.00–17.00. Surveys were conducted




Plate 1 Typical lemur habitat at Bezavona (Site 2; Fig. 1) in Fandriana-Marolmabo Forest Corridor. Light areas in background are slash-and-burn agriculture on hill slopes (note plume of smoke in top right corner, indicating active deforestation). A lemur snare-trap used by local people is in the foreground.

during 20 October–4 November 1999 at sites 1–2, 15 February–2 April 2000 at sites 3–7, and 1 June–15 July 2003 at site 8.

Hunting and trapping pressures were estimated using data collected during interviews with local people, direct observations of hunting and trapping, and accounts from social scientists working in the survey areas (Lehman, 2000). Interviews (n = 18) consisted of asking people to identify lemurs from illustrations in Mittermeier *et al.* (1994), asking for physical descriptions of each species, and requesting information on hunting techniques. Intensities of anthropogenic disturbances (agriculture, selective logging, and hunting) were estimated using a subjective five-point scale: none, low, medium, high and extreme.

A total of 292.9 km of surveys were conducted at the eight sites (Table 1). Three groups of *P. d. edwardsi* were found at the southern end of the Vohibola site (average group size was $3.29 \pm \text{SE} 1.20$ individuals). One group of three individuals of *V. v. variegata* was sighted along a

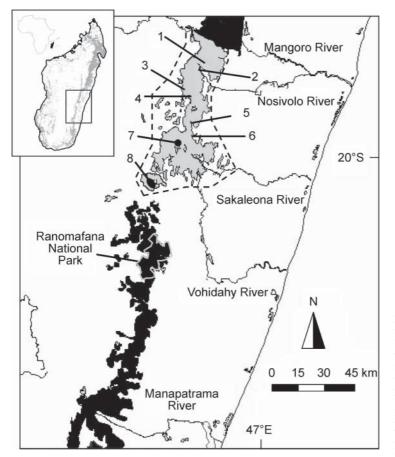
trail at Mananjara. Forest habitats at most sites had been and were being cleared using slash-and-burn agriculture. Cultivation was mostly of dry-land rice, sugar cane and tobacco. Local people reported that all diurnal lemur species were hunted with traps and/or blow guns. Other than local people near Mananjara, none of the respondents reported seeing or hearing either *P. d. edwardsi* or *V. v. variegata* in the last 1–10 years.

Vohibola is separated from the main corridor by large areas of grassland and cultivation. *P. d. edwardsi* has also been seen in forests 34.7 km south of Vohibola, which is within Ranomafana National Park (Irwin *et al.*, 2005). *P. d. edwardsi* is one of the largest extant lemurs (5.0–6.0 kg), and is a favourite prey item for local people (Lehman & Wright, 2000). The species has a large home range (25–100 ha) and tends to live at low densities (8 individuals km⁻²) even in protected areas (Wright, 1995). This lemur has a low net reproductive growth rate because of high infant and adult mortalities (Pochron *et al.*, 2004). These life-history characteristics make *P. d. edwardsi* particularly vulnerable to anthropogenic perturbations.

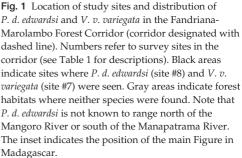
It is unlikely that we missed any groups of *V. v. variegata* in the vicinity of the study sites because of the loud calls given by this species. Other researchers have failed to observe *V. v. variegata* at sites 22 km north of Jangajilo (Rakotondraparany, 1997; Goodman & Shütz, 1999) and at two sites 35 km south of Vohibola (Irwin *et al.*, 2005). This large (3.5–4.0 kg), conspicuous lemur is often hunted by local people because it can be easily located by its calls (Ratsimbazafy, 2002).

Altitude and associated habitat variations have been cited as important determinants of lemur distribution (Goodman & Ganzhorn, 2003). Six of the sites surveyed in the corridor were below the maximum elevation (1,600 m) reported for *P. d. edwardsi* (Goodman & Ganzhorn, 2003). Our sighting of *V. v. variegata* at Mananjara (1,353 m altitude) marks the maximum altitude reported for this species. Of the eight sites surveyed in our study, five were at or below 1,353 m altitude. Thus, altitude and associated habitat effects rather than human perturbations may explain the absence of *P. d. edwardsi* at sites 3 and 4 and of *V. v. variegata* at sites 3–5.

Although the Fandriana-Marolambo forest corridor is currently being assessed as a new National Park by the Government of Madagascar, conservation plans for *P. d. edwardsi* and *V. v. variegata* are complicated by the isolation of their populations. There is a disjunct distribution of forest landscapes between the Fandriana-Marolambo forest corridor and the corridor that contains Ranomafana National Park. Moreover, the Mangoro River is a major dispersal barrier to most lemurs at the northern end of the corridor (Goodman & Ganzhorn, 2003). Dispersal of *V. v. variegata* from the Park into the corridor is unlikely because this species appears to be



unwilling or unable to traverse matrix habitats (Lehman *et al.*, in press). Although *Propithecus* sp. have been seen crossing open areas of up to 400 m between fragments (S.M. Lehman, pers. obs.), it is not known whether they can successfully traverse the extensive open areas from sites south of the corridor. Therefore, re-establishing *P. d. edwardsi* and *V. v. variegata* may require relocation of wild individuals or reintroduction of captive animals



into the corridor, which has only been accomplished, in Betampona Reserve, at great expense and with mixed success for *V. v. variegata* (Britt *et al.*, 2002).

The Red List categorizations of *P. d. edwardsi* and *V. v. variegata* need to be reassessed. They were last assessed in 2000 and forest habitats are becoming increasingly fragmented and lemurs are subject to heavy hunting pressures in the corridor. In addition, unexplored areas

Table 1 Survey effort, lemur sightings, and qualitative evaluation of habitats for eight sites (numbered locations in Fig. 1) in the
Fandriana-Marolambo forest corridor of south-east Madagascar.

	Jangajilo	Bezavona	Garonina	Andranofisaka	Korikory	Ranomena	Mananjara	Vohibola
Site Number	1	2	3	4	5	6	7	8
Altitude (m)	1,277	1,223	1,670	1,685	1,555	1,345	1,353	1,311
No. transects	2	3	3	2	1	2	3	6
Transect length (km)	1.5, 2.0	2.0	0.9	0.5, 1.0	1.3	1.2, 4.0	2.0	1.25
Survey distance (km)	15.5	32.0	10.0	10.5	23.9	17.2	33.9	158.7
P. d. edwardsi sighted	No	No	No	No	No	No	No	Yes
V. v. variegata sighted	No	No	No	No	No	No	Yes	No
Conflict & disturbance*								
Agriculture	Extreme	Medium	High	High	Low	High	Medium	Low
Logging	Extreme	High	High	Low	Low	High	High	Medium
Hunting	Extreme	High	High	Low	Low	High	High	Medium

*Low, insignificant impact/occurrence observed; Medium, moderate impact/occurrence observed; High, significant level of impact/ occurrence observed; Extreme, extremely high level of impact/ occurrence observed.

of the corridor need to be examined for the presence of the two species. These data could then be used to determine ecological and anthropogenic correlates to distribution and density for *P. d. edwardsi* and *V. v. variegata*. Finally, conservation authorities should be wary of range maps based on subjective measures of the distribution of lemur species.

Acknowledgments

We thank the Government of Madagascar and University of Antananarivo for permission to conduct our research, and two anonymous reviewers for their comments on a previous version of the paper. Our research was supported by ONE, NSERC, Connaught Foundation, Saint Louis Zoological Park, Primate Conservation Inc., and the Margot Marsh Biodiversity Foundation.

References

- Britt, A., Welch, C. & Katz, A. (2002) The release of captive-bred black and white ruffed lemurs into the Betampona Reserve, eastern Madagascar. *Re-Introduction News*, 21,18–20.
- Goodman, S.M. & Ganzhorn, J. (2003) Biogeography of lemurs in the humid forests of Madagascar: the role of elevational distribution and rivers. *Journal of Biogeography*, **31**, 47–56.
- Goodman, S.M. & Raselimanana, A. (2003) Hunting of wild animals by Sakalava of the Menabe region: a field report from Kirindy-Mite. *Lemur News*, 8, 4–6.
- Goodman, S.M & Shütz, H. (1999) Observations of lemurs in the forest east of Tsinjoarivo, Ambatolampy. *Lemur News*, 4, 14–16.
- Green, G.M. & Sussman, R.W. (1990) Deforestation history of the eastern rain forests of Madagascar from satellite images. *Science*, 248, 212–215.
- Irwin, M.T., Johnson, S.E. & Wright, P.C. (2005) The state of lemur conservation in south-eastern Madagascar: population and habitat assessments for diurnal and cathemeral lemurs using surveys, satellite imagery and GIS. *Oryx*, **39**, 204–218.
- IUCN (2004) 2004 IUCN Red List of Threatened Species. IUCN, Gland, Switzerland [http://www.redlist.org, accessed 18 January 2005].
- Lehman, S.M. (2000) Final Report on the Rapid Biological and Socioeconomic Assessments Conducted in the Fandriana-Marolambo Forest Corridor in Eastern Madagascar. National Office of the Environment, Antananarivo, Madagascar.
- Lehman, S.M. (in press) Conservation biology of Malagasy Strepsirhines: a phylogenetic approach. *American Journal of Physical Anthropology*.
- Lehman, S.M., Rajoanson, A. & Day, S. (in press) Edge effects and their influence on lemur distribution and density in SE Madagascar. *American Journal of Physical Anthropology*.

- Lehman, S.M. & Wright, P.C. (2000) Preliminary description of the conservation status of lemur communities in the Betsakafandrika region of eastern Madagascar. *Lemur News*, 5, 23–25.
- Lowry, P.P., Schatz, G.E. & Phillipson, P.B. (1997) The classification of natural and anthropogenic vegetation in Madagascar. In *Natural Change and Human Impact in Madagascar* (ed. B.D. Patterson), pp. 93–123. Smithsonian Institution Press, Washington, DC, USA.
- Mittermeier, R.A., Tattersall, I., Konstant, W.R., Meyers, D.M. & Mast, R.B. (1994) *Lemurs of Madagascar*. Conservation International, Washington, DC, USA.
- Pochron, S.T., Tucker, W.T. & Wright, P.C. (2004) Demography, life history, and social structure in *Propithecus diadema edwardsi* from 1986–2000 in Ranomafana National Park, Madagascar. *American Journal of Physical Anthropology*, **125**, 61–72.
- Rakotondraparany, F. (1997) *Inventaire faunistique de la Forêt Naturelle de Tsinjoarivo-Ambatolampy*. Projet de Développement Forestier Intégré dans la région du Vakinankaratra, GTZ, Antananarivo, Madagascar.
- Ratsimbazafy, J. (2002) On the brink of extinction and the process of recovery: responses of black-and-white ruffed lemurs (Varecia variegata variegata) to disturbance in Manombo Forest, Madagascar. PhD thesis, Stony Brook University, Stony Brook, USA.
- Wright, P.C. (1995) Demography and life history of freeranging *Propithecus diadema edwardsi* in Ranomafana National Park, Madagascar. *International Journal of Primatology*, **16**, 835–854.

Biographical sketches

Shawn Lehman has research interests in biogeography and conservation biology. He is the founder of the TREE (Tropical Research in Edge Effects) programme at the University of Toronto, and has worked on mammals for the last 15 years in Canada, USA, Venezuela, Guyana, Suriname and Madagascar.

Jonah Ratsimbazafy has studied the response of black and white ruffed lemurs to habitat disturbance. He is currently working as the Scientific Coordinator of the Durrell Wildlife Conservation Trust in Madagascar.

Andry Rajaonson has worked on primates in southern and eastern Madagascar, and his current research interests are on modelling responses of mouse lemurs to edge effects in dry forests in north-west Madagascar.

Sabine Day has worked on sub-fossil and living lemurs in Madagascar. Her current research interests are in determining how edge effects influence the behavioral ecology of red-bellied lemurs in south-east Madagascar.