THE TOPOGRAPHY OF THE LUPERCALIA

by Krešimir Vuković

The Lupercalia is one of the most important and most controversial of Roman festivals. This paper addresses the issue of its topography, which has received renewed attention in recent years. It is divided into two main sections, the first discussing the hotly debated location of the Lupercal cave, and the second the course of the running Luperci. The former section reviews the literary and archaeological evidence for the location of the cave, discusses its significance as a unique religious site, and calls for further investigation in the area of the southwest Palatine. The second section seeks to challenge the most influential theories on the course of the Luperci by carefully examining the ancient evidence and the terminology it uses. A contextualization of the sources and the topographic elements they describe shows that many modern theories contain serious flaws when it comes to this subject. Most modern interpretations rely on a passage of Augustine which is very problematic because of his biased interpretatio Christiana. The conclusion is that the festival's typology as a ritual of lustration is key to understanding the course of the Luperci.

I lupercalia sono una delle più importanti e controverse festività romane. Il presente articolo affronta la questione della loro topografia, che ha ricevuto rinnovata attenzione in anni recenti. È diviso in due parti principali: nella prima viene discussa la posizione della grotta del Lupercal – questione sulla quale il dibattito è stato particolarmente acceso – e nella seconda il percorso della corsa dei Luperci. La prima sezione esamina l'evidenza letteraria e archeologica inerente la localizzazione della grotta, discute il suo significato come sito religioso di eccezionale rilevanza e richiama la necessità di ulteriori indagini nell'area sud-occidentale del Palatino. La seconda sezione tenta di testare la validità delle più influenti teorie sul percorso dei luperci attraverso un esame attento delle fonti antiche e della terminologia utilizzata nelle stesse. La contestualizzazione delle fonti e degli elementi topografici che descrivono mostra come molte teorie moderne su questo argomento abbiano seri difetti. La maggior parte delle interpretazioni moderne si basa infatti su un passaggio di Agostino che è molto problematico per via della sua interpretatio Christiana. La conclusione è che la chiave per la comprensione del percorso dei luperci risiede nella tipologia della festività che è un rituale di lustratio.

Ancient sources present the running ritual of the *Luperci* as the most prominent feature of the Lupercalia, and modern scholars also first think of this when the festival is mentioned. For instance, in her book on the triumph, Beard writes:

Ask the question: 'What happened at the Lupercalia, or the Parilia?' and the answer will come down to the one or two picturesque details: the dash round the city at the Lupercalia; the bonfire-leaping at the Parilia. We could not hope to give any kind of coherent narrative of the festivals. (Beard, 2007: 81)

As Beard goes on to say in relation to the triumph (itself better attested than the Lupercalia), reconstructing the route that a particular Roman ritual took is no easy task. One would first have to suppose that the route was prescribed and never significantly changed, a supposition that can rarely be made with

certainty. However, giving a general picture excludes singular occurrences, but is in many cases still a good way to present a pattern that was considered typical (Beard 2007: 91–106). Thus we have to allow for some form of idealization in describing the course of the *Luperci* while bearing in mind that I seek to posit no absolute rules. It is worth pointing out that ritual topography encourages exploration in this direction as many myths and rituals in Roman religion were closely tied to specific places so strongly that the connection to a location was preserved even when other elements significantly changed.¹

THE LUPERCAL

The most important location for the festival is the starting point of the running ritual, the Lupercal cave. This was a sanctuary dedicated to Faunus, and the place where the sacrifice of a he-goat and dog was offered to him before the running started. It is unclear whether these offerings were made inside or outside the cave, but it seems the Lupercal was the place of rituals we know little about. Varro's short note on the etymology of the Luperci (quod Lupercalibus in Lupercali sacra faciunt, 'because they perform their rites at the Lupercal on the Lupercalia') as well as Plutarch's tantalizing description of a curious blood rite (where two young men were smeared with the blood of the freshly sacrificed goats) are only glimpses into what was probably a more elaborate ceremony.² Of course, in Lupercali need not be taken literally, as 'in the very cave', but can also denote the general location 'in the area of the Lupercal'/'at the Lupercal'. It is very likely that at least some of the rituals (especially the animal offerings) took place outside, in front of the cave. Nevertheless, if we were able to ascertain the exact location of the Lupercal and submit it to archaeological scrutiny, the research might yield interesting results. Literary sources position the Lupercal at the southwest foot of the Palatine,³

¹ A good example of such a ritual is the *ludi Saeculares*, into which Augustus brought substantial changes, but still had them performed at the Tarentum (as in the Republic), while barely retaining any connection to its ancient cult of the dead (see Beard, North & Price, 1998: 201–6).

² Var. Ling. 5.85; he repeats this etymology a little later in the same work: Lupercalia dicta quod in Lupercali Luperci sacra faciunt (Ling. 6.33). Other sources: ἐκ τοῦ Λυκαίου τεθυκότας (Dion. Hal. Ant. Rom. 1.80.1); et re divina facta eo in loco, qui nunc Lupercal dicitur (OGR 22.1). Plutarch (Rom. 21.4–5): καὶ γὰρ ἀρχομένους τῆς περιδρομῆς τοὺς Λουπέρκους ὀρôμεν ἐντεῦθεν ὅπου τὸν Ῥωμύλον ἐκτεθῆναι λέγουσι. (Abbreviations for classical authors and works follow those given in the latest edition of The Oxford Classical Dictionary.) For the complex symbolism of the blood rite see Köves-Zulauf, 1990: 256–64.

³ Serv. Aen. 8.90: unde et ficus ruminalis, ad quam eiecti sunt Remus et Romulus. quae fuit ubi nunc est Lupercal in circo; Verg. (Aen. 8.343): et gelida monstrat sub rupe Lupercal; Serv. Aen. 8.90: sub monte Palatino est quaedam spelunca; Vell. Pat. 1.15.3: Cassius censor, a Lupercali in Palatium versus, theatrum facere instituit; Liv. (1.5.1): in Palatio monte Lupercal; Dion. Hal. 1.79.8: τὸ δὲ ἄντρον, ἐξ οὖ ἡ λιβὰς ἐκδίδοται, τῷ Παλλαντίῷ προσῷκοδομημένον δείκνυται κατὰ τὴν ἐπὶ τὸν iππόδρομον φέρουσαν ὁδόν; Justin's information (in his epitomes of Pompeius Trogus, 43.1.6) on Evander founding a templum Lycaeo in huius radicibus (sc. Palatii) can refer to nothing else but the Lupercal.

but the inability to locate it precisely has contributed to the lack of scholarly attention the cave has received. The Lupercal is a unique religious site as the only cave that we know to have been a sanctuary in Republican Roman religion.

However, caves were also sacred sites in other areas of Italy (e.g. Grotta del colle di Rapino and Grotta Bella in Umbria), and in Greek religion caves that served a religious purpose are well attested. In her study of several caves that served as sanctuaries dedicated to the nymphs, Pache (2010: 37–70) notes that in all cases the worshippers would create a whole series of artefacts related to the cult of the nymphs (vases, inscriptions, sculptures, etc.), thus transforming the cave in the process. Our sources say that a statue of the babes being suckled by the she-wolf was situated at the Lupercal and an inscription mentions an equestrian statue of Drusus (Dion. Hal. *Ant. Rom.* 1.79.8; Liv. 10.23; *CIL* VI 912). Bearing the Greek parallel in mind, we can only speculate on the amount of archaeological evidence we would have at our disposal if the cave sanctuary were to be discovered. We may wonder what exactly is implied in the words '*Lupercal … feci*' in the *Res Gestae* (a mere restoration or a complete rebuilding?), but the fact that Augustus lists the Lupercal with many great temples he 'restored' indicates that this was a well-furnished cult centre.⁴

To draw on a parallel closer to Rome, the mithraea that we find scattered throughout the Roman Empire were often adapted natural caves or underground chambers built in imitation of the cave where Mithras killed the bull. As literary evidence on the cult of Mithras is scarce and difficult to interpret, scholars have had to rely on archaeological evidence in their study of *mithraea.*⁵ It is well known that Mithraists used caves for rituals of initiation. However, in our case, the lack of archaeological evidence prevents us making inferences from anything other than the literary sources that position the rituals 'at the Lupercal'. This again calls for comparative parallels to illuminate what the choice of a cave as a sanctuary for the festival could tell us about the Lupercalia. In her groundbreaking study on caves in Greek culture, Ustinova (2009: 28-32) uses neuroscience and cognitive psychology to illuminate the role of caves in religion. A cave is a place of transcendental experience and is perceived as an entrance to the world of the dead and chthonic gods. This fits the profile of the Lupercalia, as a number of sources connect the festival with commemoration of the dead.⁶ As opposed to man-made temples and sanctuaries, a cave is a feature of the natural landscape that creates a sense of mystery and fascination with the divine.

The cave Lupercal plays a key role in the Roman foundation myth, which overlaps with the mythology of the festival in the childhood and adolescence of

⁴ RG 19.1; appendix 2 (where it is listed among *opera nova*). Suetonius seems to imply a renovation: *sacrum Lupercale restituit* (Aug. 31.4).

⁵ For an example of such a study see Beck, 2000: 145–80.

⁶ Ov. Fasti 2.29–34 (with Robinson, 2011: ad loc.); Varro Ling. 6.34; Censorinus 22.13–15; Plutarch Num. 19.5, Quaest. Rom. 19, 68, 111; Lyd. Mens. 4.25. Celebrated on 15 February, the Lupercalia took place in the midst of the ritual complex of the Parentalia (from the 13th to the 21st of the month), and its god (Faunus) also shared this aspect (see D'Alessio, 2013: 121–8).

Romulus and Remus.⁷ The *ficus Ruminalis*, 'the fig-tree of Romulus', stood in front of the Lupercal as a permanent spatial reminder of the close connection. If creation myths have their trees of life, the Roman foundation myth has the fig as its sacred tree, a symbol of fertility and new life for the young twins.⁸ The sources identify this as the place where the she-wolf nursed them.⁹ Consequently, they most frequently derive the name from *rumis/ruma* ('dug').¹⁰ The whole southwestern corner of the Palatine was called Cermalus and derived from *germani*, the twins.¹¹ In both cases, associations go back to the foundation myth and the udders of the she-wolf that suckled the boys. It is quite possible that this particular tree, which was thought to be an *arbor felix* (see Macr. *Sat.* 3.20.2–3), was selected to reflect the ancient myth. It does not take a psychoanalyst to recognize that the fruit of the plant has the shape of a female breast and emits a white sap reminiscent of milk (Ogilvie, 1965: *ad Liv.* 1.4.5).

There was also a cult of *diva Rumina*, the goddess of suckling, and apparently shepherds offered her milk instead of wine in a sanctuary next to the fig tree.¹² It is here that Dionysius of Halicarnassus (*Ant. Rom.* 1.79.8) could still recognize 'bronze figures of ancient workmanship' representing the she-wolf with the twins, whether or not this was the same statue that the Ogulnii brothers erected in 296 BC.¹³ The Palatine surroundings of the Lupercal also included other monuments that pointed to the foundation, such as the famous *casa*

⁷ For the adolescent twins as *Luperci* see Ov. *Fasti* 2.359–80; Val. Max. 2.2.9; Serv. *Aen.* 8.343; Plut. *Rom.* 21.7–10; *FRHist* 2.275, 3.185; Liv. 1.5.1–4; Dion. Hal. *Ant. Rom.* 1.79.14–80.3. For the nursing by the she-wolf see note 9 below.

⁸ Isidore (Orig. 17.7.17) derives *ficus a fecunditate*. Branches of the wild fig tree ('caprificus') were used at the *Nonae Caprotinae* to stimulate fertility (see Woodard, 2013: 3–8).

⁹ Ov. Fasti 2.412; Liv. 1.4.5; Conon Nar. 48, Plut. Rom. 4.1, Fort. 320cf., OGR 20.3, Flor. 1.1.2, Plin. HN. 15.77, Serv. Aen. 8.90, Varr. Ling. 5.54, and Fest. 326L s.v. Romulum, Fest. 332–3L. It was probably also mentioned by Ennius (see Skutsch, 1995: Ann. 448).

¹⁰ Most of the sources that mention the fig derive it from *rumalrumis*. In addition to the obvious connection with Romulus, it was also derived from *ruminare* ('chew over, ruminate'), *ruma* ('a part of the throat') and *Rumon* as a name of the Tiber (Serv. *Aen.* 8.90). For other references see Maltby, 1991: s.v. 'Ruminalis ficus'.

¹¹ Var. *Ling* 5.54, Plut. *Rom.* 3.6; Fabius Pictor F4b (*FRHist* 2.64–5). For a discussion of the sources see Coarelli, 2012: 127–32, who concludes that Cermalus primarily denotes the lower southwestern corner of the Palatine, and thus in almost all the attested instances implies a connection to the Lupercal.

¹² Var. R. 2.11.5 and *apud* Nonium Marcellum s.v. 'Rumam'; Aug. C.D. 4.11, 21, 34; 6.10, 7.11 and Plut. *Rom.* 4, *Quaes. Rom.* 57. Mazzoni, 2010: 92–6, argues this was the older cult that the Roman foundation narrative displaced. However, one may also suppose the cult was a product of the foundation narrative. The verb *ruminare* (and deponent *ruminari*) was used to convey the idea of memory. See Leonardis, 2017: 3–29.

¹³ Liv. 10.23. The most likely intention was to commemorate an old tradition about the place and not to celebrate a plebeian victory, as Wiseman would have it (1995b: 72–6). The identification with the Ogulnii monument is complicated by the existence of another *ficus Ruminalis* in the Forum (see below) and several other she-wolf statues in Rome (see Oakley, 2005: 264–6; *LTUR 5.290–1*). The same problem faces the identification with the famous 'lupa Capitolina' (in *Museo dei Conservatori*), even as its dating is still being debated (see e.g. Bartoloni, 2010; Formigli, 2012: 505–30).

Romuli.¹⁴ In other words, the whole complex was a set of *lieux de mémoire*, replete with the mythology of the foundation, essential in the formation of Roman historical consciousness (Rodriguez-Mayorgas, 2010: 100, Coarelli,

2012: 127-89). Dionysius is also our main source for the positioning of the Lupercal itself. He tells us that 'the area around the sacred precinct has been united with the city' (Ant. Rom. 1.32.4) and that 'the cave from which the spring flows is still pointed out, built up against the side of the Palatine hill on the road which leads to the Circus' (Ant. Rom. 1.79.8). We should connect this with the information provided by Velleius Paterculus on the construction of a theatre in front of the temple of Magna Mater in 153 BC (Coarelli, 2012: 276-82). The theatre was placed a Lupercali in Palatium versus ('from the Lupercal facing the Palatine'), implying that the Lupercal itself was situated below the theatre, which must have been sizeable enough to house the plays of the Megalensia.¹⁵ Velleius' description concurs with Dionysius' placing of the Augustan Lupercal 'on the road which leads to the Circus' for this is almost certainly the vicus Tuscus,¹⁶ especially when we consider other passing references that place the Lupercal sub gelida rupe, sub monte Palatino, in radicibus Palatii and finally in Circo.¹⁷ Considering all the literary evidence, I must agree with Coarelli's conclusion that the Lupercal was situated on the southwestern slope of the Palatine, somewhere in the triangle formed by the Scalae Caci in the east, Velabrum in the west, and the temple of Magna Mater in the north (see map, Fig. 1) (Coarelli, 2012: 132–9). The question remains as to the southern limit of the area. Allowing enough space for the theatre under the temple of Cybele and considering the fact that our sources position the Lupercal under the Palatine as well as 'in Circo', we may conclude that the Lupercal should be in the southern portion of the delimited triangle, not far from the Circus.

This brings us to an interesting proposal made by Fabio Gori and John Henry Parker,¹⁸ who in their joint essay of 1869 suggested that the Lupercal was the cave they had found near the church of Santa Anastasia at the corner of the 'Via de' Cerchi and the Via de' Fienili' (currently Via di S. Teodoro).¹⁹ They describe 'a

¹⁷ See note 3 above.

¹⁴ See LTUR, s.v.

¹⁵ The *ludi Megalenses*, or the games of *Magna Mater*, were an important celebration in Roman religious and social life. The plays of Terence and Plautus were performed at the games, and Cicero also positioned them *ante templum*, *in ipso Matris Magnae conspectu (Har.* 24).

¹⁶ Presenting an etymology for Velabrum, Plutarch (*Rom. 5.5*) uses almost the same periphrasis for Vicus Tuscus: ... τὴν εἰς τὸν ἱππόδρομον φέρουσαν ἐξ ἀγορᾶς πάροδον. Compare with Dionysius' description at 1.79.8 and Dionysius again at 5.36.4. See Coarelli, 2012: 84–7.

¹⁸ Parker was Keeper of the Ashmolean Museum in Oxford, and otherwise very much involved with excavations taking place in Rome from the 1850s onwards. Many of his conclusions are synthesized and presented in his book (Parker, 1878).

¹⁹ First report by Gori, 1867: 104–8. A second (English) version came out in Gori and Parker, 1869: 2–9, which contradicts the first at some minor points. The latter was reprinted in Parker, 1878: 177–85, with a map (see below). Curiously, the beginning of the reports places the cave 'at

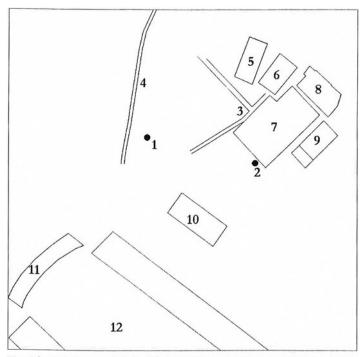


Fig. 34. Posizione probabile del *Lupercal*: 1. *Lupercal*; 2 cosiddetto *Lupercal*; 3 *scalae Caci* e *clivus Victoriae*; 4. via tra il Foro e il Circo; 5. Tempio di Cibele; 6. Tempio di Vittoria; 7. complesso augusteo; 8. "Casa di Livia"; 9. Tempio di Apollo; 10 costruzioni sotto S. Anastasia; 11. *carceres*; 12. Circo Massimo.

Fig. 1. Carandini's and Coarelli's positioning of the Lupercal compared (after Coarelli, 2012: 137, fig. 34, 'Posizione probabile del Lupercal'). Reprinted by author's permission.

subterranean cave-reservoir, partly natural and partly built' with a spring of running water that pours into a channel (which takes it down to the arch of Janus and the *Cloaca Maxima*). It was divided into two portions of considerable length.²⁰ The description closely matches that of Cardinal Macchi who conducted excavations in the area in 1859, and also reported finding a cave with a spring and three chambers of similar length (Iacopi, 1997: 23). Gori and Parker (1869: 7) saw remains of stucco still attached to the vault as well as brickwork and a niche with *opus reticulatum*.

The location of the underground chambers at the foot of the Palatine (so near the Circus) makes it a potential candidate for the ancient Lupercal. There are problems, of course. The length of the two chambers (36 and 37 yards (33 and 34 m)) as well as the shape Gori and Parker describe may indicate a

the northwest corner of the Palatine Hill', but the map and the rest of his description make it clear that the southwest corner was meant.

²⁰ 'The cave is divided into two portions, one thirty-seven yards long and the other thirty-six, each rather more than two yards wide' (Gori and Parker, 1869: 7).

substructure rather than the ancient sanctuary of the Lupercal, especially as the walls stand right adjacent to the Circus and may have been used to support additional seats built during the Empire.²¹ Without further archaeological investigation, it is difficult to draw any substantial conclusions from the finding.

One feature that makes the Gori–Parker hypothesis attractive is the presence of running water²² as we saw that the only substantial description of the cave in antiquity (by Dionysius) explicitly involves a spring. Gori and Parker's (1869) proposal has been ignored in subsequent scholarship. The underground chamber was apparently used for a mill, and Gori accessed it through a well descending 4 m underground.²³ The area has considerably changed in the modern period (Borghi and Iacopi, 1986: 481–5) and the Via dei Cerchi is now constantly open to traffic, which makes direct investigation impossible. Nevertheless, whatever one makes of the hypothesis, it indicates that modern archaeological research is needed in this spot and the general area to the south of the triangle delimited by Coarelli (above) between the Circus and the church of Santa Anastasia. It is here that we may expect to find the ancient Lupercal (Fig. 2).

On the other hand, archaeological research was conducted to the northeast of this area in the complex of the house of Augustus. In 2007, Iacopi and Tedone of the Soprintendenza Archeologica di Roma reported on a fascinating find of a circular rotunda 8 m high and 7.5 m in diameter. Probes were sent 16 m underground and took pictures of the grotto that revealed a richly decorated ceiling with coloured mosaics and seashells, and a representation of an eagle at the top of the dome. This immediately caused a great flurry in the media as Andrea Carandini identified the newly discovered grotto as the Lupercal.²⁴ He was criticized by many of his Italian colleagues who were much more cautious in their conclusions. Carandini then published *La Casa di Augusto* (a book co-authored with his student Daniela Bruno), where he struggled to prove the identification (Carandini and Bruno, 2008: 8–12).

First, he took Dionysius' street that leads to the Circus to be not the *vicus Tuscus*, but a 'strada parallela a quella immediatamente esterna al Circo, dove

²¹ Superstructures for additional Circus seats have been found as far north as the church of Santa Anastasia (see Whitehead, 1927: 405–10). Bruno (in Carandini and Bruno, 2008: 243–58) sees these structures as supporting a *maenianum* (a gallery) for Augustus and his court to watch the games from a height.

²² Parker (1878: 185) attempts to assure the reader: 'Signor Gori states that he has carefully examined all the cellars under the Palatine, and all the ground along the line of the Circus Maximus, and that there is no other on this side in which there are any springs, any *specus*, or any place for an altar, all of which are required, according to the descriptions of Dionysius and of Servius.'

²³ Gori's description: 'scendendo da un'altezza di circa 19 palmi' (1867: 106). A Roman palm in the age of Gori was 22.34 cm, which makes 19 palms slightly more than 4 m.

²⁴ The news was extensively covered in Italy and sent ripples across the international media. As Liverani and Coarelli pointed out, it was not in fact very new as the grotto was known in the sixteenth century and R. Lanciani and C. Hülsen had a similar debate about it at the end of the nineteenth century. See Liverani, 2007; Coarelli, 2008; 2012: 132–3.

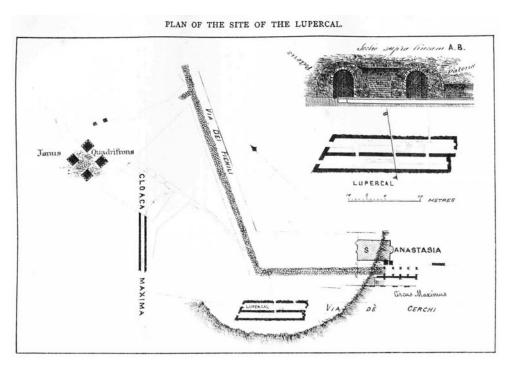


Fig. 2. Map used in Parker (1878: plate XLIV.II) indicating the location of his and Gori's find.

passava il limite fra le regioni X e XI' (Carandini and Bruno, 2008: 11). The street is not mentioned by any ancient source, but its archaeological remains were found lining the southern edge of the church of Santa Anastasia (Whitehead, 1927: 405– 10). Thus, this would still be closer to the above-delimited triangle (than it is to Carandini's grotto), if one wants to accept this reading of Dionysius. Furthermore, according to Carandini himself, the grotto is at least 66 m away from the location where we should expect the Lupercal considering Velleius' information on the theatre of Longinus.²⁵ Servius' note on the Lupercal as positioned 'in Circo' should be translated as 'at the Circus' (implying proximity rather than an exact location), but Carandini's grotto is by any account too far from the arena.

Additionally, as Fausto Zevi and Adriano La Regina pointed out immediately after the news came out, what the pictures show is typical of a nymphaeum: a rotunda decorated with seashells and coloured mosaic.²⁶ Carandini (2008: 12–18) then goes into a long discussion of the representations of the Lupercal in

 $^{^{25}}$ And this is the most northerly point in the triangle where one would expect the Lupercal. Thus, Coarelli, 2008, was right to point out that the distance from the southern point of the triangle (which is a more probable location for the Lupercal) is at least 80–100 m.

²⁶ Zevi in *La Repubblica* (23 November 2007) and La Regina in a Reuters article by Aloisi (24 November 2007).

Roman art, but none of these in fact shows the interior of the cave, and the artistic depiction of the she-wolf motif at a particular point in the pictures can hardly be taken as evidence for the topographical location of the Lupercal.²⁷ However, we saw that the Cermalus is a topographical entity, and the foundation myth insists on positioning the cave right next to the area flooded by the Tiber. Although the ground level of this area has been considerably elevated since antiquity, Carandini's location for the Lupercal is still too far up the slope of the Palatine for it to be reached by the Tiber floods.²⁸ Thus, we may conclude that this grotto is by itself a fascinating rediscovery, but is not the Lupercal.

The lower part of the Cermalus is the location of not only the Lupercal, but of the *ficus Ruminalis*. It is well known that this fig tree had a counterpart in the Forum. Faunus, the god of the Lupercal, had many epithets, one of which was 'Ficarius'.²⁹ His divine counterpart Silvanus had a statue in front of the temple of Saturn, where another fig tree stood until it endangered the statue with its expanding roots. According to Pliny (*HN*. 15.77), the Vestals then transplanted it to the *Comitium, in medio foro*.³⁰ Tacitus reports that its branches began to wither in AD 58, which was considered ominous (Tac. *Ann*. 13.58). The presence of a fig tree in the Forum, originally in front of the statue of Silvanus, was meant to reflect the fig tree at the Lupercal (as the sanctuary of Faunus); it thus connected two places which the *Luperci* visited as they ran.³¹ For the presence of these priests at the Lupercal and the Forum is indisputable. However, how did they get from one place to the other?

THE COURSE OF THE LUPERCI

This brings us to the second major issue of Lupercalian topography, the course of the *Luperci*. For a long time modern scholars maintained that the *Luperci* made a circuit around the Palatine, basing this on a passage of Varro (*Ling.* 6.34):

²⁷ For other problems with the book see the review by Wiseman, 2009: 527–45. For the representations of the Lupercal scene in Roman art see Albertson, 2012.

²⁸ The ground level of the southwest Palatine has considerably changed from the late Republic to the early Empire. The late Republican level is now represented by the gravel, to be found below 12 m above sea level, and this was already underground by the time of Augustus (De Angelis d'Ossat, 1956: 74–7). The rise came about through Tiber flooding that brought sediment into the Velabrum valley (see Ammerman, 1998: 213–23).

²⁹ Hieron. ad Isaiam 13.21; Isid. Orig. 8.2.104; Pelagonius Ars veterinaria 31.

³⁰ By the agency of the Vestals, rather than by a miracle of Attus Navius the augur, who later became associated with the fig tree most probably because his statue stood next to it in front of the senate house. See Liv. 1.36.5; Dion. Hal. *Ant. Rom.* 3.71.5; Ogilvie, 1965: 49. The fig tree is also visible on the *Plutei* of Trajan (see Giuliani and Verduchi, 1987: 79–82, 95–102).

³¹ It does not thereby follow that the two trees designated the beginning and the end of the course, as Wiseman would have it (1995a: 7–8, followed by North, 2008: 156).

Dehinc quintus Quintilis et sic deinceps usque ad Decembrem a numero. ad hos qui additi, prior a principe deo Ianuarius appellatus; posterior, ut idem dicunt scriptores, ab diis inferis Februarius appellatus, quod tum his paren < te > tur; ego magis arbitror Februarium a die februato, quod tum februatur populus, id est lupercis nudis lustratur antiquum oppidum Palatinum gregibus humanis cinctum.

Therefore the fifth month is called *Quintilis* and so all the others up to December by their respective number. As to the months which were added to these, the first was called *Ianuarius* from the god who comes first. The following one, as the same writers say, *Februarius* from the gods of the underworld, as they are then placated. I am more of the opinion that February received its name from the februated day, for on that day the people is purified (februated), i.e. the ancient city of Palatine, encircled by groups of people, is lustrated by the naked *Luperci*.

For almost a century, this passage was taken as prime evidence that the *Luperci* circled the Palatine. In 1863, Preller understood the phrase gregibus humanis as referring to the Luperci, and cinctum as signifying their circular course around the Palatine. Jordan adopted Preller's identification of the Luperci as greges humani, and was followed by Marquardt and Wissowa, whose great authority helped to facilitate the general acceptance of the theory.³² Michels challenged this view in 1953, and, relying on Mommsen, pointed out that the sentence would be circular if gregibus humanis referred back to the Luperci. It is indeed difficult to imagine Varro saying that 'the Luperci lustrate the Palatine which is encircled by the Luperci'. We saw earlier that Varro is not free from providing circular definitions in his etymologies, but even if he wanted to refer back to the Luperci, why use a phrase such as greges humani? Michels (1953: 49) offers an imaginative explanation: the phrase was used to signify the Luperci in their capacity as the souls of the dead. As much as one would like to see in Varro the conclusion we arrive at using modern comparative research (see Kershaw, 2000: esp. 122-4), this particular phrase cannot be twisted to yield that sense.

What Varro is referring back to in *gregibus humanis cinctum* is the *populus*. The *Luperci* lustrate the Palatine and the people, groups of whom surround the hill in expectation of the running ritual. The word *grex* in Latin can signify both human and animal groups just like its cognate *gaṇa* in Sanskrit (see Ernout and Meillet, 1979: s.v.). There is nothing to say that the word *grex* implies animal groups (flocks).³³ The word *cingere* has static connotations, as Michels (1953: 58) herself elaborated. Its primary meaning is 'gird, surround' and here it refers not to the running *Luperci*, but to the people standing in their way in expectation of the blows.³⁴ When Ovid says that the *Luperci* lustrate

³² Discussion and references in Michels, 1953: 36–40.

³³ Although Varro might have (consciously or not) chosen the ambiguous word *grex* to denote 'groups of men' (rather than some other phrase) in the context of the Palatine because earlier on in the same work he derives Palatine from *balare* ('to bleat') (*Ling. 5.53*).

³⁴ The verb is usually used in cases when something is completely surrounded by something else, e.g. *insulae fluctibus cinctae*, *muris oppida, urbem obsidione, zona aliquem cingere* (TLL, s.v.). Flobert (1983: 95) argues that *cingere* implies the crowd cleared a space for the running *Luperci*,

crowded streets (*celebres vias*),³⁵ he is also referring to the multitude of people around the Palatine.

Debates on the course of the *Luperci* have developed from the fact that the only three places that the sources explicitly state they visited are the Lupercal, the Forum and the *Sacra Via*. Thus, Michels postulated a course for the *Luperci* which has them start at the Lupercal, run to the *Sacra Via* and end at the Forum.³⁶ Her view was accepted by several scholars (with more or less modification) (Ulf, 1982: 63–6),³⁷ as well as her interpretation of a passage of Augustine, which editors include among the fragments of Varro. It is thus very important to thoroughly investigate both issues in our discussion, something that has not been done so far. The attribution of Augustine's citation to Varro (Fraccaro, 1907: fr. 21; Wiseman, 1995a: 7–8) is far from certain.³⁸ Let us have a closer look at what is really said (*C.D.* 18.12):

Per haec tempora, id est ab exitu Israel ex Aegypto usque ad mortem Iesu Nave, per quem populus idem terram promissionis accepit, sacra sunt instituta diis falsis a regibus Graeciae, quae memoriam diluvii et ab eo liberationis hominum vitaeque tunc aerumnosae modo ad alta, modo ad plana migrantium sollemni celebritate revocarunt. Nam et Lupercorum per sacram viam ascensum atque descensum sic interpretantur, ut ab eis significari dicant homines qui propter aquae inundationem summa montium petiverunt et rursus eadem residente ad ima redierunt.

Through these times, that is from the exodus of Israel from Egypt to the death of Joshua, son of Nun, through whom that people gained the promised land, the Greek kings instituted rites to false gods, which by a regular celebration invoked the memory of the flood and of men's liberation from it and of the harsh existence that the people then suffered as they had to move between plains and hills. For they interpret this way the ascent and the descent of the *Luperci* along the *Sacra Via*, and say that they signify the men who sought the hilltops because of the inundation of water and then returned to the lowlands when it retreated.

Augustine here continues his discussion of the book of Exodus from the previous passage, and it is from this Judaeo-Christian perspective that he interprets the Lupercalia. It is not at all clear who 'they' in the second sentence are (in *interpretantur*, *dicant*), and I do not see why this should be Varro's interpretation. Granted, flood myths seem to be universal (see Witzel 2010: 225–42), and they were certainly current in the Hellenistic world. Pausanias (10.6.2) transmits a similar story about one of the ancient names of Delphi,

and thus encircled them on both sides. This seems to unnecessarily project a modern marathon race onto the interactive ritual.

³⁵ semicaper, coleris cinctutis, Faune, Lupercis / cum lustrant celebres verbera secta vias (Fasti 5.101–2).

³⁶ Michels is not completely clear about the specifics, but it seems she would have them run through the *Velabrum* up to the *Sacra Via* and then turn back towards the Forum (Michels, 1953: 44–6).

³⁷ Wiseman, 1995a: 7, also accepts it with an element of liberal interpretation: '... the Luperci evidently spent much of the day running about performing their antics'.

³⁸ Some scholars have already raised doubts about this, but only in passing (Ziolkowski, 1998–9: 199, n. 33; McLynn, 2008: 173; North, 2008: 156).

Likoreia. At the time of Deucalion's flood, the inhabitants followed the howling of wolves to the top of the mountain and reached safety where they founded a city named after the animals. Riposati (1978: 64–5) argues that Varro might have used such a Hellenistic flood story to relate the Lupercalia to Greek mythology.

However, Augustine's report is much better understood in the context of his own work. Augustine refers to the Hebrew myth of the world flood, as a part of the biblical history he presents in book 18 of the *City of God*. True, in a previous passage he cites Varro as referring to Deucalion and Pyrrha, but he admits that this flood was limited to some parts of the world (chiefly Greece), and not universal like the Hebrew one.³⁹ He also specifies (*C.D.* 18.8) that neither Greek nor Roman history knows of a universal flood. The whole of book 18 is marked by Augustine's efforts to connect two separate strains of narrative, the biblical and Greco-Roman.⁴⁰ In this process, the ancient festival of the Lupercalia becomes entangled with the oldest strain of Hebrew myth in *Genesis*. This mechanism is well documented in late antiquity: biblical authority takes precedence over 'pagan' myths, which consequently become interpreted in a Judaeo-Christian framework (see now Busine, 2014: 220–36). We may conclude that the 'they' in Augustine's sentence are more likely to be Christian historians or simply his friends in Rome rather than Varro.

Augustine's information on the *Luperci* ascending and descending the *Sacra Via* does not contradict the crowds encircling the Palatine.⁴¹ There is no doubt, even for Michels, that the *Luperci* started from the Lupercal, which is at the southwest foot of the Palatine. The *Sacra Via* runs north of the hill and its western end goes through the Forum up to the *Arx* on the Capitol. Now, the exact extent of the *Sacra Via* changed through time, but it always stretched along the northern end of the Palatine from where it sloped down towards the Forum (see map, Fig. 3). In the debate on its extent, two sources are used in the attempt to delineate the street. One is Varro (*Ling. 5.45*) again:

Carinae pote a caerimonia quod hinc oritur caput sacrae viae ab Streniae sacello quae pertinet in arce < m >, qua sacra quotquot mensibus feruntur in arcem et per quam augures ex arce profecti solent inaugurare. huius sacrae viae pars haec sola volgo nota, quae est a foro eunti primore clivo.

'Carinae' is derived rather from 'caerimonia' because from here at the shrine of Strenia starts the head of the *Sacra Via* which stretches to the *Arx*. By this street the offerings are brought to the *Arx* in each month, and along it the augurs go when they start out from the *Arx* to perform the auguries. Of this *Sacra Via* only this one part is known as such among the people, which is on the first ascent when you go from the Forum.

³⁹ His temporibus, ut Varro scribit, regnante Atheniensibus Cranao, successore Cecropis, ut autem nostri Eusebius et Hieronymus, adhuc eodem Cecrope permanente, diluvium fuit, quod appellatum est Deucalionis, eo quod ipse regnabat in earum terrarum partibus, ubi maxime factum est. Hoc autem diluvium nequaquam ad Aegyptum atque ad eius vicina pervenit (C.D. 18.10).

⁴⁰ The former he calls *civitas Dei* and the latter *civitas saeculi huius* (18.1).

⁴¹ As both Preller and Jordan understood, though Michels acknowledged the option only to reject it (Michels, 1953: 45 fn. 17).

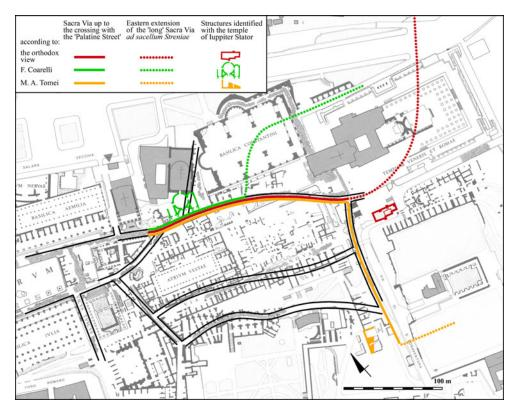


Fig. 3. The red line represents the course of the *Sacra Via* now agreed on by both Ziolkowski and Coarelli. (After Ziolkowski, 2004: fig. 1, 'Recent hypotheses on the course of the pre-Neronian Sacra Via and the position of the temple of Iuppiter Stator'.) Reprinted by permission of the Raphael Taubenschlag Foundation.

Varro gives the full extent of the *Sacra Via*, pointing out that it was also popularly known in a more narrow sense. His vague expression *primore clivo* caused the modern debate about what exactly is meant. Festus (372L) is more precise:

Sacram viam quidam appellatam esse existimant, quod in ea foedus ictum sit inter Romulum ac Tatium; quidam, quod eo itinere utantur sacerdotes idulium sacrorum conficiendorum causa. Itaque ne eatenus quidem, ut vulgus opinatur, sacra appellanda est a regia ad domum Regis sacrificuli, sed etiam a Regis domo ad sacellum Streniae, et rursus a regia usque in arcem.

Some think the *Sacra Via* was so called because in it an alliance was struck between Romulus and Tatius: some, because the priests use that route to perform the rites of the Ides. Therefore, it is to be called the *Sacra Via*, not only to this extent, from the *Regia* to the house of the *Rex sacrificulus*, as the people think, but also from the home of the *Rex* to the shrine of Strenia, and back from the *Regia* all the way to the *Arx*.

Despite Festus' clarity, archaeological debates have continued since it is difficult to determine the precise location of the *domus Regis sacrificuli* (see Carandini, 2004: 58–60). Coarelli closely follows the two ancient accounts by

arguing that there were two concurrent concepts of the *Sacra Via* in antiquity: one running from the *Arx* to the *sacellum Streniae* in the *Carinae* (see Fig. 3), and the other a more common 'short' version which defined it more loosely as running from the *Regia* in the Forum to the *summa sacra via* (the top of the *Sacra Via*), the highest point of the street as it goes up the northern side of the Palatine (Coarelli 1983: 11–79; summary in Coarelli, *LTUR*, s.v.). The former, longer version would be the antiquarian definition (known to the savants) and the latter a view held by the common people. Ziolkowski (2004: 111–19) has demonstrated that the longer version was not restricted only to antiquarians, but was understood by other ancient sources and attested on inscriptions. However, both Coarelli and Ziolkowski have now agreed that the *Sacra Via* did have two concurrent concepts in antiquity.⁴² It is not at all unusual for a particular toponym to be known in the more popular, narrow sense while a higher authority retains its original, wider definition.

When we connect Augustine's information with that presented by Festus and Varro, it becomes clear that the ascent and descent to which he is referring are a result of the natural geographical properties of the Sacra Via. The Sacra Via is popularly defined by the high point which it reaches rising from the *Regia* on the edge of the Forum along the northern slope of the Palatine. In that sense, much of the Sacra Via was considered a part of the Palatine, as in Latin any position from the base of the hill to its top was considered to be *in Palatio*.⁴⁴ How did the Luperci reach the street? Varro's note on lustration of the antiquum oppidum Palatinum has rightly been connected to Tacitus' note⁴⁵ on the early *pomerium* of Rome, which was later extended. The original *pomerium* encircled the Palatine just like the *Luperci*, marking the sacred space of the city on the hill. According to Tacitus, it went around the base of the Palatine, defined by the Ara Maxima and the altar of Consus in the south, and by the shrine of the Lares, Curiae Veteres and the area of the future Forum in the north (Tac. Ann. 12.24; Gell. 13.14.2). The shrine of the Lares was in summa sacra via, at the highest part of the street on the Velia, which brings us back to Augustine.46

Theoretically, the *Luperci* could reach this point either from the western or eastern side of the Palatine. Michels preferred the former option, in which case

⁴² Otherwise, Coarelli amended his views on the *Sacra Via* in his recent book (2012: 29–35), in great part accepting Ziolkowski's (2004) conclusions.

⁴³ Broadway in New York is a good example from the modern world. Broadway Street in fact runs from Manhattan to the village of Sleepy Hollow in New York State. It thus stretches over 50 km, although Broadway is generally known only as the portion of the street that runs through Manhattan, where the famous Theatre District is located. I am grateful to Anna Clark for this observation.

⁴⁴ The same applies to the Lupercal, as discussed above. For examples see Heyworth, 2011: 62–4 despite Ziolkowski, 2004: 131–9.

⁴⁵ First by Jordan, 1871: 269.

⁴⁶ The exact location has not been archaeologically confirmed (see Haselberger *et al.*, 2002), but literary evidence places it *in summa sacra via* (*RG* 19, Solinus 1.23).

they would have to ascend the slope of the Sacra Via going from the Forum. She discarded Plutarch's use (Rom. 21.4–5) of the noun $\pi\epsilon\rho_1\delta\rho_0\mu\eta$ as not necessarily implying a circular course but 'right-about-face', and similarly Dionysius' use (Ant. Rom. 1.80.1) of $\pi\epsilon\rho_1\epsilon\rho_2\rho_0\mu\alpha_1$ she took in its rarer sense of 'move about the city' rather than around it. She concluded the discussion (1953: 46) with the claim that 'a town may be purified by a ceremony performed in front of it as well as by a procession around it'. As a general statement, this might well be true, but in the case of Roman lustrations it is simply not the case. Lustration is a technical term for a ritual that involves circular motion, which is attested in numerous sources.⁴⁷

Even if circular motion were not clearly signified by Varro's use of *lustrare* (a point to which we return below), it is additionally explained by *gregibus humanis cinctum*, a phrase that implies the people girt the entire hill in expectation of the running *Luperci*. It is in line with this idea that Plutarch uses $\pi\epsilon\rho\iota\delta\rho\mu\eta$ to describe the motion of the *Luperci*.⁴⁸

Ziolkowski rightly warned that Dionysius' testimony is not very useful in reconstructing the course because he is imagining a Lupercalia celebration as it would appear in the primeval time of Evander's settlement, that is to say before a city was founded on the Palatine.⁴⁹ If we add the fact that this was tied to his ideological purpose of portraying Romans as originally Greek, no great conclusions should be drawn from this passage of Dionysius, as Michels (1953: 41–4) attempted in her detailed analysis. However, Ziolkowski (1998: 205) contradicts the ancient evidence by saying that the *Luperci* had no fixed route, but simply ran about 'everywhere people were gathered'. He adds that their visiting the Forum and the *Sacra Via* was a later development and a natural consequence of this area becoming the centre of political life (where most crowds would normally gather).

In fact, the ancient evidence points to quite the opposite conclusion. Tacitus' careful delineation of the ancient *pomerium* and Varro's note on the lustration thereof, as well as Augustine's observation of the *Luperci* on the *Sacra Via*, all in fact point to a great consistency in the route through the ages. As a lustration of the early Palatine city, the Lupercalia involved a circular motion

⁴⁷ E.g. CGL 1.306: lustrationes: circumlationes; Non. 335.16: lustrare: circumspicere. Lustrare est circumire; Serv. Aen. 6.229: ter socios puras circumtulit unda quia hoc ratio exigit lustrationis; Var. Ling. 6.22: Armilustrium ... id ab lu<d>>endo aut lustro, id est quod circumibant ludentes ancilibus armati. See Coarelli, 2005: 35; for the census and the lustration of the army see Ogilvie, 1961: 36–40; for these and other lustrations (of the fields, of the fleet and at the census) see Baudy, 1998.

⁴⁸ Rom. 21.4–5: καὶ γὰρ ἀρχομένους τῆς περιδρομῆς τοὺς Λουπέρκους ὀρῶμεν ἐντεῦθεν ὅπου τὸν Ῥωμύλον ἐκτεθῆναι λέγουσι.

⁴⁹ Ziolkowski, 1998: 201. Dion. Hal. Ant. Rom. 1.80.1: Εὕανδρος κατεστήσατο θυσίαν ἐνήδρευσαν τὸν καιρὸν ἐκεῖνον τῆς ἱερουργίας, ἡνίκα χρῆν τοὺς περὶ τὸ Παλλάντιον οἰκοῦντας τῶν νέων ἐκ τοῦ Λυκαίου τεθυκότας περιελθεῖν δρόμῷ τὴν κώμην γυμνοὺς ὑπεζωσμένους τὴν αἰδῶ ταῖς δοραῖς τῶν νεοθύτων. Nevertheless, Ziolkowski later uses Dionysius to reinforce his own conclusion that there was no prescribed course in the ritual (205–6).

around the hill and this trait was preserved in the ritual at least up to the time when Plutarch was writing his report. Augustine does not mention a circular motion because he is more concerned with his Christian interpretation, but he still places the *Luperci* on the *Sacra Via*, an area that they must have passed since the beginnings of the rite to perform the lustration of the Palatine, even before the *Sacra Via* itself became a city street.

However, Augustine's placing of the *Luperci* at this point presents a problem which Coarelli did not see because he (and many others) took it for granted that Augustine is citing Varro.⁵⁰ In imperial times, the whole of *summa sacra via* was built over first by the vestibule of Nero's *domus aurea*, and then by the temple of Venus and Rome (see map, Fig. 3) (Ziolkowski, 2004: 119–30; Coarelli, 2012: 29–35). Consequently, a considerable section of the *Sacra Via* disappeared, starting from the arch of Titus to the *Compitum Acilii*.⁵¹ Seemingly, that leaves the *Luperci* only with the descent of the remaining *Sacra Via* if they are coming from the *Curiae Veteres* (in the east; see map, Fig. 4) on their circular course. However, there are several possibilities here that do not necessitate positing a semicircular course as Michels and her followers did.

Firstly, it should be pointed out that there is no evidence whatsoever that Augustine ever in fact saw the *Luperci* running.⁵² His only stay in Rome came between the summer of AD 383 and autumn of AD 384 (when he was already in Milan), which would leave him with only one celebration of the Lupercalia to see, in February 384.⁵³ We do not know whether he used the possibility or not, but he certainly never claims that he did. In the above passage Augustine is twice referring to another source (*interpretantur*, *dicant*), not his own observation of events.⁵⁴ This Christian aetiology of the Lupercalia was created in the fourth century when this growing religion was looking for ways to explain old 'pagan' rituals within its own framework. The persistence of these rituals caused great unease to many Christians, a process that would culminate soon after Augustine's visit to Rome with the decrees of Theodosius I, and

⁵⁴ Ziolkowski's claim is unfounded: 'I am sure it was his own reminiscence' (1998–9: 206).

⁵⁰ In his two discussions on the course (Coarelli, 2005: 29–42; 2012: 139–45).

⁵¹ The new situation made the area just north of the arch of Titus the beginning of the now shortened *Sacra Via*. This is suggested by Plutarch (*Cic.* 16.3): προελθών δ' ό Κικέρων ἐκάλει τὴν σύγκλητον εἰς τὸ τοῦ Στησίου Διὸς ἱερόν, ὃν Στάτορα Ῥωμαῖοι καλοῦσιν, ἰδρυμένον ἐν ἀρχῆ τῆς ἱερᾶς ὁδοῦ πρὸς τὸ Παλάτιον ἀνιόντων and Galen (*De methodo medendi* 10. 942): ... κατὰ τὴν ἱερὰν ὁδὸν, ἥτις ἐκ τοῦ τῆς Ῥώμης ἱεροῦ κατάγει πρὸς τὰς ἀγοράς.

⁵² Which is merely an assumption made by those who discard the attribution of this citation to Varro (see note 38 above).

⁵³ Augustine's contemporaries attest that the Lupercalia was performed at this time, including Servius (*Aen.* 8.90) and St Jerome: *Ilico ego, velut postliminio, Ierosolymam sum reversus: et post Romuli casam et ludorum Lupercalia, diversorium Mariae et Salvatoris speluncam aspexi* (*Interpretatio Libri Didymi Alexandrini de Spiritu Sancto* 105); a passage which Carandini and Bruno, 2008: 105–19, stretch to argue that the two myths influenced each other. However, the apparent similarity between the representations of the two myths has much more to do with the fact that they are both foundation myths rather than their secondary interplay.

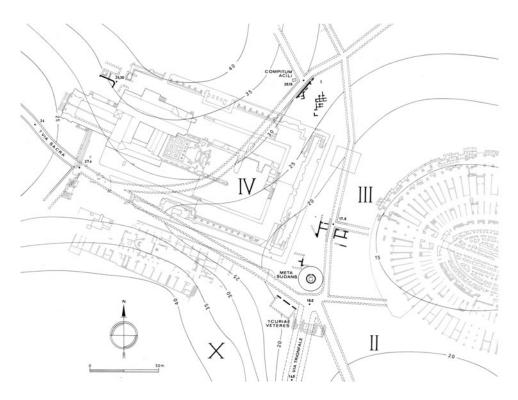


Fig. 4. Map of the northeast corner of the Palatine (after Ziolkowski, 2004: fig. 11, originally from Panella, 1990: 54, fig. 20). Reprinted by permission of the Ministero per i Beni e le Attività Culturali e il Turismo.

would still trouble Pope Gelasius more than a century later.⁵⁵ It is in this context that we find Augustine's citation of a source (written or oral?) that sought (like Augustine himself) to give a Christian meaning to an ancient ritual of the Lupercalia.

Thus, the ascent and descent in Augustine's description are of questionable value because they come from a secondary source and because they are a result of an attempt to fit the ritual into a preconceived Christian perspective. In this context, we should consider another possibility: Augustine was trying to make a Christian point ('even pagan rituals attest our beliefs') and he might not be aiming for the kind of precision of expression we would expect. Roman streets did not have signs as our streets do and it is quite possible that Augustine (or his source) would casually describe the climb from the *Curiae Veteres* to the arch of Titus (see Fig. 4) as an ascent of the *Sacra Via*, although this was technically not a part of that street. This alternative understanding is not an

⁵⁵ For a series of discussions on the relationship between pagans and Christians in late antiquity see Brown and Lizzi Testa, 2008. On Gelasius' (pope AD 492–6) letter against the senator Andromachus see McLynn, 2008: 161–75.

option one can easily dismiss, for we have seen above that Festus and Varro speak of two concurrent concepts of the *Sacra Via* in an earlier period.

However, even if we were to ignore these problems for the moment, and accept the note on 'ascent and descent', this still presents no good evidence for positing a semicircular course for the *Luperci* in the time of Augustine (let alone Varro). If the Luperci did in fact ascend and descend the Sacra Via and Augustine saw this himself while in Rome (which cannot be completely ruled out), this was most likely a consequence of this area being the centre of the celebration.⁵⁶ so the priests would have to spend a long time on the street and the Forum, going back and forth between the people desiring their blows. A ritual that involves running and playful striking can barely be a completely ordered event. It was more like a playful game than a solemn procession. However, this does not mean that it was completely devoid of rules, or that the course varied greatly from time to time. Granted, it is not impossible to imagine that the lustration aspect of the Lupercalia was forgotten at some point and that the changes of late antiquity also introduced a different course for the Luperci, but then one would need more to deduce such far-reaching conclusions than this ambiguous passage of Augustine. The bishop of Hippo does not say that he saw the Luperci running on the Sacra Via nor that he learnt this from Varro: both are assumptions made by modern scholars.

Thus, although Ziolkowski's cautionary note on the Lupercalia 'obviously' undergoing changes through time does have a general value, there is nothing to indicate that the particular course of the Luperci significantly changed.⁵⁷ No matter how strange this might seem to some modern scholars, it is fully in line with the conservative nature of Roman public ritual. Otherwise, how does one explain that Varro's note at the end of the Republic points to the lustration of the 'ancient' Palatine *pomerium* (which indicates the regal period)? Naturally, various aspects of the Lupercalia did undergo changes through the centuries of the empire, but when it comes to the course of the ritual Augustine's information need not be in contradiction to the Republican sources.⁵⁸ In fact, a note in the fifth-century calendar of Polemius Silvius still explains the month of February as dictus a febro verbo, quod purgamentum veteres nominabant quia tum Romae moenia lustrabantur.⁵⁹ This is still in tune with Varro and might even be directly or indirectly derived from him. The walls of the city of Rome in the fifth century went far from the ancient *pomerium*, so Polemius can only be referring to the walls of the city in the much older sense (the walls around

⁵⁶ As is clear from the celebration of 44 BC when Caesar waited (on the *rostra*) for the *Luperci* (led by Mark Antony) to reach the crowds in the Forum. Sources: Cic. *Phil.* 2.84–7; Plut. *Caes.* 61, *Anton.* 12; Appian *B Civ.* 2.16.109, 2.108.449; Suet. *Iul.* 79.3, Nicolaus *Vit. Caes.* 21; Liv. *Perioch.* 116.1; Dio 44.11. For a discussion see North, 2008: 144–60.

⁵⁷ 'It is obvious, however, that the significance of a festival as long-lasting as the Lupercalia underwent profound changes over time' (Ziolkowski, 1998: 204).

⁵⁸ On the changes that the Lupercalia underwent in the Empire see North and McLynn, 2008: 176–81.

⁵⁹ Fasti P. Silvii, in Degrassi, 1963: 265.

the Palatine) while the festival implied in *febro* can only be the Lupercalia.⁶⁰ Can we then reconstruct a route for the *Luperci* that would at least be a typical model, if not a fixed course they strictly adhered to through the long centuries of the ritual's performance?

In the most perceptive of the discussions on the issue, Coarelli (2005: 34–6) also recognized Varro as the most authoritative and explicit source, and consequently reconstructed the course as encircling the Palatine anticlockwise. Thus, the Luperci started from the Lupercal, ran along the Circus Maximus, then passed though the valley between the Palatine and the Caelian hill in the east (what is now Via di San Gregorio), before reaching the Sacra Via and the Forum. We cannot know whether they entered the Sacra Via at the Compitum Acilii and then proceeded the same way as the augurs did (according to Festus and Varro) or simply cut short to the summa Sacra Via ascending from the Curiae Veteres. In other words, the question is whether they passed the entire length of the Sacra Via in its longer version, or simply its shorter version, the Sacra Via in the popular sense. Coarelli (2005: 36) suggests the former option, but does not insist on it. Both options were viable until the fire under Nero and subsequent rebuilding, but after that the *Luperci* could no longer take the route from the Compitum Acilii, but would have to reach the summa Sacra Via ascending from the Curiae Veteres (see map, Fig. 4). In my view, this was a minor change in the context of the Palatine. What is important is that they had to encircle the Palatine in order for this to be a proper lustration, and that this is what Varro and Plutarch both attest.

Another possible piece of comparative evidence is the Lupercalia in Constantinople, usually ignored in the modern scholarship. Granted that the ritual was radically changed to suit the Christian capital (see now Graf, 2015: 175–83), it is interesting to note that it took the form of a circular course in the Hippodrome. Munzi argues that this (like many other topographical elements in the new capital) was modelled on the Roman performance of the rite: it takes account of the fact that the *Luperci* ran a circular course, but also that they started at the Lupercal (which Servius places *in Circo*) and proceeded along the *Circus* (equivalent of the Hippodrome) a great part of the way (Munzi, 1994: 347–64).⁶¹ In other words, if the Byzantine descendant of the Lupercalia can be used at all, it can only be adduced as additional evidence for the circular course of the *Luperci* in fourth-century Rome.

⁶⁰ We have seen above that Varro calls the Lupercalia *februatio* as he must have done in his Antiquities, Cardauns fr. 231=Aug. C.D. 7.18: Ideo Terminalia eodem mense Februario celebrari dicunt, cum fit sacrum purgatorium, quod vocant Februm, unde mensis nomen accepit. Febru(u)m here becomes a kind of synechdoche for the festival as a whole. This is echoed in Aug. c. Faustum 18.5: Porro Ianuarius a Iano appellatus est, Februarius a Februaris sacris Lupercorum. Ausonius (Eclogae 14.1–2): Primus Romanas ordiris, lane, kalendas / Februa vicino mense Numa instituit.

⁶¹ There was also a statue of the she-wolf in the Hippodrome, which would reflect the Roman Lupercal 'at the Circus'.

Reconstructing the course of the *Luperci* around the Palatine in an anticlockwise direction makes sense of all the facts at our disposal: they start the lustration at the Lupercal, run along the *Circus* and east of the Palatine up to the *Sacra Via* which gives access to the Forum. The people familiar with the fact would wait for them all around the hill, but especially in the last two places. The Forum features prominently in the description of the celebration in 44 _{BC},⁶² and a fig tree was planted there in front of the statue of Silvanus. Although the antiquity of Tacitus' precise delineation of the Palatine *pomerium* is debatable, there can be no doubt that the original *pomerium* went around the Palatine.⁶³ Thus, the wider area of the Forum was most probably visited by the *Luperci* in the celebrations that preceded the time when this became the centre of the city, which is archaeologically dated to the seventh century BC.⁶⁴

We have thus followed our Luperci as far as the Forum. The question that naturally arises is whether they stopped here and simply dispersed or returned to the Lupercal. Again, as the rite was a *lustratio*, it would require them to follow through with the circumambulation, and return to the place from which they had started. Coarelli has the priests go anticlockwise, as is typical of lustrations, but he does not give examples.⁶⁵ The direction of lustration is best illustrated on Trajan's Column, where three panels all clearly represent a lustration of the army going anticlockwise.⁶⁶ The same direction is taken in other rites that involve circumambulation. Tacitus refers the origins of the Palatine *pomerium* back to the mythical founding of Romulus, who ploughed the furrow starting from the Forum Boarium and proceeding anticlockwise to the Forum.⁶⁷ This ritual was in fact performed at the founding of Roman colonies to mark the *pomerium* of a new city.⁶⁸ The mausolea of both Augustus and Hadrian had annular corridors that rose in an anticlockwise direction towards the burial chamber. As Davies argues (2000: 124-7), this was not intended for construction purposes, but conveyed a religious idea: the visitor circled the tomb in an anticlockwise direction, in effect repeating the act of *decursio* that accompanied the burial. It is significant that Statius refers to decursio with the verb lustrare: lustrant ex more sinistro orbe rogum.⁶⁹ The

⁶² See note 56 above.

⁶³ For a discussion see Coarelli (2012: 15–29) who argues that Tacitus' note was shaped by Claudius' antiquarianism and reinvention of tradition, and that the course of the *Luperci* in fact more accurately reflects the ancient Palatine *pomerium*.

⁶⁴ For the archaeological evidence see Ammerman, 1990: 627–45.

⁶⁵ Coarelli writes (2005: 36): '... la corsa aggirava preliminarmente in senso antiorario (tipico dei riti lustrali) la collina'.

⁶⁶ Scenes 8, 53, 103. Casts are kept in Museo della Civiltà Romana, among others. For an accessible study with scenes reproduced see Settis, 1988.

⁶⁷ Tac. Ann. 12.24. See also Dion. Hal. Ant. Rom. 1.88; Plut. Rom. 11; Ov. Fasti 4.819–36.

⁶⁸ Cato at FRHist 5 F66 (= Serv. Aen. 5.755); Var. Ling. 5.143; Fest. 271–2L, 392L. Colonies also had their own *lustra*. See Gargola, 1995: 37, 71–80, 216–19.

⁶⁹ Theb. 6.215–16. Also in Declamationes Pseudo-Quintilianeae 329: universus denique populus lustret atque ambiat rogum.

equation clearly implies the two rites took the same direction. All this indicates that the anticlockwise direction of lustration would also be taken by the running *Luperci*.

To conclude, there are several reasons to believe that the course of the *Luperci* was not arbitrary, even if it was not completely fixed and immutable through the ages. The first is our sources' insistence on the connection to the Lupercal and other specific locations around the Palatine, the Forum and Sacra Via. The second is the use of the technical term *lustrare* by Varro, his and Plutarch's description of the ritual, and the connection to the Palatine pomerium. The ancient sources always interpret lustration as a ritual that takes a circular course, and the available evidence would indicate that it proceeded in an anticlockwise fashion. Although modern scholars take Augustine's statement on the Lupercalia as a citation of Varro, there is very little to support this hypothesis as the whole passage is fraught with a biased interpretatio Christiana. On this view, the Lupercal would be both the start and end point of the course. The cave is not to be identified with the grotto discovered in 2007, but its remains may be located in the south portion of the triangle enclosed by Scalae Caci in the east, the temple of Magna Mater in the north and Vicus Tuscus in the west, most likely close to the present church of St Anastasia and not far from the Circus Maximus.

Address for correspondence: Dr Krešimir Vuković (Independent scholar) kresovukov@gmail.com

Acknowledgements

This paper is the result of several years of intermittent research in Rome and Oxford. It started as a thesis chapter, and was considerably improved during my stay at the British School at Rome as a graduate student on the City of Rome course 2013. Funding for this was provided by the University of Oxford Clarendon Fund, Merton College and the Craven Fund of the Faculty of Classics. Access to ancient sites (arranged by the BSR, and granted by the Soprintendenza Archeologica di Roma) and a guided tour of the surrounding area completely transformed my perspective on Roman topography. Conversations with other participants, especially with the course director Robert Coates-Stephens, were very helpful in this respect. My supervisors, Stephen Heyworth and Anna Clark, read the paper at various stages and were instrumental in its formation. Nicholas Purcell and Christopher Pelling offered useful comments, as did Christopher Smith and Matthew Robinson, who acted as my thesis examiners. Finally, the Craven Fund again provided funding for a research stay at the American Academy in Rome in July 2016 so that I could transform the thesis chapter into a journal article. The hospitality of the American Academy and the help provided by its director Kim Bowes cannot go unnoticed. Enrico Prodi kindly corrected my pidgin Italian and facilitated obtaining permissions for some of the figures. I owe a great debt of thanks to all of these scholars and institutions as I do to both Mark Bradley (as PBSR editor in 2016-17) and Alison Cooley (as editor for the current 2018 issue) and three anonymous referees. The sole responsibility for all remaining mistakes lies with the author.

REFERENCES

- Albertson, F.C. (2012) Mars and Rhea Silvia in Roman Art. Brussels, Éditions Latomus.
- Aloisi, S. (2007) Italian expert skeptical of sacred Roman cave, http://in.reuters.com/article/2007/11/ 23/us-archaeology-cave-idINN2331072520071123 (Reuters article, 24 November, accessed on 5 May 2013).
- Ammerman, A.J. (1990) On the origins of the Forum Romanum. American Journal of Archaeology 94: 627–45.
- Ammerman, A.J. (1998) Environmental archaeology in the Velabrum, Rome: interim report. Journal of Roman Archaeology 11: 213–23.
- Bartoloni, G. (2010) (ed.) Nuove prospettive di studio. Incontro-dibattito in occasione della pubblicazione del volume di Anna Maria Carruba, La Lupa Capitolina: un bronzo medievale (Supplementi e Monografie della Rivista 'Archeologia Classica' 5 n.s. 2). Rome, 'L'Erma' di Bretschneider.
- Baudy, D. (1998) Römische Umgangsriten. Berlin and New York, Walter de Gruyter.
- Beard, M. (2007) The Roman Triumph. Cambridge (MA), Harvard University Press.
- Beard, M., J.A. North and S.R.F. Price (1998) *Religions of Rome*. Cambridge, Cambridge University Press.
- Beck, R. (2000) Ritual, myth, doctrine, and initiation in the mysteries of Mithras: new evidence from a cult vessel. *Journal of Roman Studies* 90: 145–80.
- Borghi, M.G. and I. Iacopi (1986) Le Pendici sud-occidentali del Palatino e via dei Cerchi. Bullettino della Commissione Archeologica Comunale di Roma 91: 481–5.
- Brown, P. and R. Lizzi Testa (2008) (eds) Pagans and Christians in the Roman Empire: The Breaking of a Dialogue. Münster, LIT Verlag.
- Busine, A. (2014) The conquest of the past: Christian attitudes towards civic history. In D. Engels and P. van Nuffelen (eds), *Religion and Competition in Antiquity*: 220–36. Brussels, Éditions Latomus.
- Carandini, A. (2004) Palatino, Velia e Sacra via. Rome, Edizioni dell'Ateneo.
- Carandini, A. and D. Bruno (2008) La casa di Augusto: dai 'Lupercalia' al natale. Bari, Editori Laterza.
- Coarelli, F. (1983) Foro Romano. Rome, Quasar.
- Coarelli, F. (2005) I percorsi cerimoniali a Roma in età regia. In E. Greco (ed.), *Teseo e Romolo: le origini di Atene e Roma a confronto* (Atti del convegno internazionale di studi Scuola archeologica italiana di Atene): 29–42. Athens, Scuola archeologica italiana di Atene.
- Coarelli, F. (2008) Ma questo non è il Lupercale, http://ricerca.repubblica.it/repubblica/archivio/ repubblica/2008/02/15/ma-questo-non-il-lupercale.html (*La Repubblica*, 15 February, accessed on 5 May 2013).
- Coarelli, F. (2012) Palatium. Rome, Quasar.
- D'Alessio, V. (2013) La componente infera di Faunus. In I. Baglioni (ed.), Monstra costruzione e percezione delle entità ibride e mostruose nel Mediterraneo Antico II: 121-8. Rome, Quasar.
- Davies, P.J.E. (2000) Death and the Emperor. Cambridge, Cambridge University Press.
- De Angelis d'Ossat, G. (1956) Geologia del Colle Palatino in Roma. Rome, Libreria dello Stato.
- Degrassi, A. (1963) Inscriptiones Italiae: Fasti et elogia (vol. 13). Rome, Libreria dello Stato.
- Ernoult, A. and A. Meillet (1979) *Dictionnaire étymologique de la langue latine* (fourth edition). Paris, Klincksieck.
- Flobert, P. (1983) Deux observations de Varron sur les Lupercales. In H. Zehnacker and G. Hentz (eds), *Hommages à Robert Schilling*: 93–9. Paris, Les Belles Lettres.
- Formigli, E. (2012) La Lupa Capitolina. Un antico monumento cade dal suo piedistallo e torna a nuova vita. *Römische Mitteilungen* 118: 505–30.
- Fraccaro, P. (1907) Studi varroniani: De gente populi romani. Padua, Angelo Draghi.

- Gargola, D.J. (1995) Lands, Laws and Gods. Chapel Hill and London, University of North Carolina Press.
- Giuliani, C.F. and P. Verduchi (1987) L'area centrale del Foro Romano. Florence, L.S. Olschki.
- Gori, F. (1867) Il Lupercale: lettera di Fabio Gori a G. Henzen. Bulletino dell'Instituto di Corrispondenza Archeologica May: 104–8.
- Gori, F. and J.H. Parker (1869) *The Lupercal of Augustus, the Cave of Picus and Faunus and the Mamertine Prison.* Rome, British Archaeological Society.
- Graf, F. (2015) Roman Festivals in the Greek East. Cambridge, Cambridge University Press.
- Haselberger, L. et al. (eds) (2002) Mapping Augustan Rome (Journal of Roman Archaeology Supplementary Series 50). Portsmouth (RI), Journal of Roman Archaeology.
- Heyworth, S.J. (2011) Roman topography and Latin diction. *Papers of the British School at Rome* 79: 43–69.
- Iacopi, I. (1997) Gli scavi sul colle Palatino. Milan, Electa.
- Jordan, H. (1871) Topographie der Stadt Rom im Altertum. Berlin, Weidmannsche Buchhandlung.
- Kershaw, K. (2000) *The One-eyed God: Odin and the (Indo-)Germanic Männerbünde* (Journal of Indo-European Studies, monograph 36). Washington, Journal of Indo-European Studies.
- Köves-Zulauf, T. (1990) Römische Geburtsriten. Munich, Beck.
- Leonardis, I. (2017) *Memoria e sapientia*: meccanismi e crisi della memoria in Varrone. *Biblioteca di Classico Contemporaneo* 5: 3–29.
- Liverani, P. (2007) Non gridate al lupo al lupo. Archeologia 25 November: 49.
- Maltby, R. (1991) A Lexicon of Ancient Latin Etymologies. Leeds, Cairns.
- Mazzoni, C. (2010) She-wolf: The Story of a Roman Icon. Cambridge and New York, Cambridge University Press.
- McLynn, N. (2008) Crying wolf: the Pope and the *Lupercalia*. Journal of Roman Studies 98: 161–75.
- Michels, A.K. (1953) The topography and interpretation of the Lupercalia. *Transactions of the American Philological Association* 84: 35–59.
- Munzi, M. (1994) Sulla topografia dei *Lupercalia*: il contributo di Constantinopoli. *Studii Classici e* Orientali 44: 347–64.
- North, J.A. (2008) Caesar at the Lupercalia. Journal of Roman Studies 98: 144-60.
- North, J.A. and N. McLynn (2008) Postscript to the Lupercalia: from Caesar to Andromachus. Journal of Roman Studies 98: 176–81.
- Oakley, S.P. (2005) A Commentary on Livy: Book X (vol. 4). Oxford, Oxford University Press.
- Ogilvie, R.M. (1961) Lustrum condere. Journal of Roman Studies 51: 31-9.
- Ogilvie, R.M. (1965) Commentary on Livy's Book 1-5. Oxford, Oxford University Press.
- Pache, C.O. (2010) A Moment's Ornament: The Poetics of Nympholepsy in Ancient Greece. Oxford, Oxford University Press.
- Panella, C. (1990) La valle del Colosseo nell' Antichità. Bollettino di Archeologia 1: 35-88.
- Parker, J.H. (1878) The Primitive Fortifications of the City of Rome and Other Buildings of the Time of the Kings. Oxford, Oxford University Press.
- Riposati, B. (1978) I 'Lupercali' in Varrone. In J. Collart (ed.), Varron, grammaire antique et stylistique latine: 57–70. Paris, Les Belles Lettres.
- Robinson, M.J. (2011) Commentary on Ovid's Fasti, Book 2. Oxford, Oxford University Press.
- Rodríguez Mayorgas, A. (2010) Romulus, Aeneas and the cultural memory of the Roman Republic. *Athenaeum* 98: 89–109.
- Settis, S. (1988) La colonna Traiana. Turin, G. Einaudi.
- Skutsch, O. (1985) (ed.) The Annals of Q. Ennius. Oxford and New York, Oxford University Press.
- Ulf, C. (1982) Das römische Lupercalienfest. Darmstadt, Wissenschaftliche Buchgesellschaft.
- Ustinova, J. (2009) Caves and the Ancient Greek Mind. Oxford, Oxford University Press.

- Whitehead, P.B. (1927) The church of S. Anastasia in Rome. *American Journal of Archaeology* 31: 405–20.
- Wiseman, T.P. (1995a) The god of the Lupercal. Journal of Roman Studies 85: 1-26.
- Wiseman, T.P. (1995b) Remus: A Roman Myth. Cambridge and New York, Cambridge University Press.
- Wiseman, T.P. (2009) The House of Augustus and the Lupercal. *Journal of Roman Archaeology* 22: 527–45.
- Witzel, M. (2010) Pan-Gaean Flood myths. In Binsbergen, W.M.J. and E. Venbrux (eds), New Perspectives on Myth: Proceedings of the Second Annual Conference of the International Association for Comparative Mythology, Ravenstein (The Netherlands) 19–21 August 2008: 225–42. Haarlem, Shikanda.
- Woodard, R.D. (2013) *Myth, Ritual, and the Warrior in Roman and Indo-European Antiquity.* Cambridge and New York, Cambridge University Press.
- Zevi, F. (2007) È uno splendido ninfeo, ma il Lupercale non era lì, http://rome.repubblica.it/ dettaglio/%C3%88-uno-splendido-ninfeo-ma-il-Lupercale-non-era-li/1392770 (interview in La *Repubblica*, 23 November, accessed on 5 May 2013)
- Ziolkowski, A. (1998–9) Ritual cleaning up of the city: from the Lupercalia to the Argei. *Ancient Society* 29: 191–218.
- Ziolkowski, A. (2004) Sacra Via Twenty Years After. Warsaw, Raphael Taubenschlag Foundation.