Environmental Conservation



cambridge.org/enc

Research Paper

Cite this article: Weiskopf SR, McCarthy JL, McCarthy KP, Shiklomanov AN, Wibisono HT, and Pusparini W (2019). The conservation value of forest fragments in the increasingly agrarian landscape of Sumatra. *Environmental Conservation* **46**: 340–346. doi: 10.1017/ S0376892919000195

Received: 2 January 2019 Revised: 23 June 2019 Accepted: 23 June 2019 First published online: 22 July 2019

Keywords:

Bukit Barisan Selatan National Park; camera trap; forest fragmentation; Indonesia; mammal biodiversity

Author for correspondence: Sarah R Weiskopf, Email: sarahrw@udel.edu

© Foundation for Environmental Conservation 2019.



The conservation value of forest fragments in the increasingly agrarian landscape of Sumatra

Sarah R Weiskopf¹, Jennifer L McCarthy², Kyle P McCarthy¹, Alexey N Shiklomanov³, Hariyo T Wibisono¹ and Wulan Pusparini⁴

¹Department of Entomology and Wildlife Ecology, University of Delaware, Newark, DE, USA; ²Department of Biology, Lincoln University, PA, USA; ³Joint Global Change Research Institute, Pacific Northwest National Laboratory, College Park, MD, USA and ⁴Wildlife Conservation Society, Indonesia Program, Bogor, Indonesia

Summary

Destruction of tropical rainforests reduces many unprotected habitats to small fragments of remnant forests within agricultural matrices. To date, these remnant forest fragments have been largely disregarded as wildlife habitat, and little is known about mammalian use of these areas in Sumatra. Here, we conducted camera trap surveys (2285 trap-nights) within Bukit Barisan Selatan National Park and five surrounding remnant forest fragments during 2010–2013 and used species composition metrics to compare use. We found 28 mammal species in the protected forest and 21 in the fragments. The fragments harboured a subset of species found in the protected forest and several species not observed in the protected forest. Critically endangered species such as Sunda pangolin (*Manis javanica*) and Sumatran tiger (*Panthera tigris sumatrae*) were found in the forest fragments, along with species of conservation concern such as marbled cat (*Pardofelis marmorata*) and Asiatic golden cat (*Pardofelis temminckii*). The biodiversity found within the fragments suggests that these small patches of remnant forest may have conservation value to certain mammal species and indicates the importance of further research into the role these habitats may play in landscape-level, multispecies conservation planning.

Introduction

Clearing tropical forest for agriculture is a growing problem worldwide, and Sumatra (Indonesia), which contains *c*. 10% of the world's remaining tropical rainforest (Hammond 1997), is not exempt. Although approximately a quarter of the island is part of a protected area network (Gaveau et al. 2012), deforestation still occurs within protected area boundaries and the surrounding landscape. Agriculture has contributed to an estimated loss of 17.6% of primary tropical forest across the island between 2000 and 2012, and with demand for products such as palm oil, coffee and timber continuing to rise, the loss will continue (Laumonier et al. 2010, Margono et al. 2014). This habitat loss has been linked to population declines in many mammals, including flagship species such as Sumatran tiger (*Panthera tigris sumatrae*), Sumatran rhinoceros (*Dicerorhinus sumatrensis*) and Asian elephant (*Elephas maximus sumatrensis*) (Kinnaird et al. 2003, Linkie et al. 2003, Hedges et al. 2005, Isnan et al. 2006).

In the face of substantial habitat loss, there have been conflicting ideas regarding how to most effectively conserve species in a human-dominated landscape. Contiguous, intact habitat is necessary for wildlife conservation in Southeast Asia. While further fragmenting of primary forest should be discouraged, small remnant forests located within agricultural landscapes are commonly disregarded as suitable wildlife habitat and are rarely considered during habitat assessments or when developing species conservation initiatives. However, there may be benefits to preserving remnant forest fragments (hereafter fragments) already present in the landscape. For example, low-intensity tropical agriculture that maintains fragments can support high levels of biodiversity, and fragments provide added ecosystem services such as biological pest control and pollination (Gilroy et al. 2014). Although forest patches are often too small to contain the home ranges of large animals, these patches may act as steppingstones during dispersal through a matrix of degraded habitat or as refugia for resting and possibly breeding (Dunning et al. 1992, Rajaratnam et al. 2007, Lees & Peres, 2009, Mohamed et al. 2013). In Indonesia and Malaysia, sun bears (Helarctos malayanus; Linkie et al. 2007a, 2007b), Sumatran tigers (Linkie et al. 2008, Wibisono et al. 2011, Sunarto et al. 2012), leopard cats (Prionailurus bengalensis; Rajaratnam et al. 2007) and Asiatic golden cats (Pardofelis temminckii; McCarthy 2013) use forest fragments or degraded forest. Maintaining fragments near plantations may also be important for the life cycles of birds and butterflies that inhabit the plantations, and they may act as population sources for these agricultural areas (Koh 2008). However, fragments surrounded by oil palm

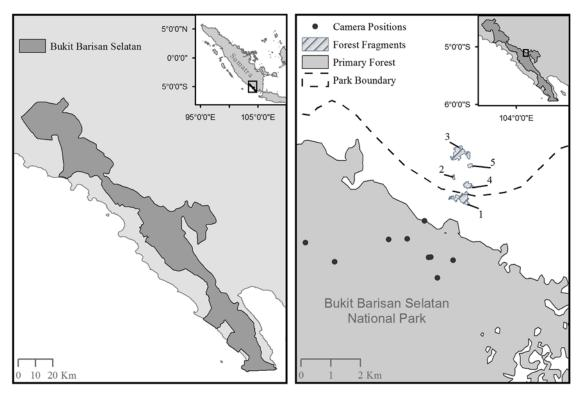


Fig. 1. A map of Bukit Barisan Selatan National Park, Sumatra (left) and a map showing the location of the camera traps inside the primary forest, as well as the five remnant forest fragments outside of Bukit Barisan Selatan National Park (right). Fragment sizes were as follows: Fragment 1 = 0.13 km²; Fragment 2 = 0.012 km²; Fragment 3 = 0.15 km²; Fragment 4 = 0.047 km²; Fragment 5 = 0.018 km². More fragments were present in this area, but we did not have GPS locations to add them to the map. The exact locations of the cameras within the forest fragments were lost; however, there were four camera locations in Fragment 1, six camera locations in Fragment 2, six camera locations in Fragment 3, five camera locations in Fragment 5.

plantations in Borneo had lower bird diversity and abundance than contiguous forest (Edwards et al. 2010).

Improved understanding of the value of fragments is essential for land-use planning, especially in biodiversity hotspots such as Indonesia. Although Indonesia contains 12% of global mammal diversity and the largest number of threatened mammal species, the majority of which depend on forest habitats, little is known regarding the effect of widespread landscape changes on Sumatran biodiversity as a whole (Sodhi et al. 2004, Ministry of Environment and Forestry Indonesia 2014). This information is of the utmost importance to managers faced with prioritizing the allocation of limited conservation resources in efforts to maintain diverse ecosystems.

Bukit Barisan Selatan National Park (BBSNP; Sumatra) is highly biodiverse and has been designated as an important habitat for species of conservation concern (Wibisono 2005, Dinerstein et al. 2006, McCarthy et al. 2012). Despite its importance, encroachment of coffee plantations into the protected primary forest has become a serious threat to the Park (WWF - Indonesia AREAS Bukit Barisan Selatan Programme 2007), especially because coffee plantations in the area have significantly lower tree, ant and bird diversity than the primary forest (Philpott et al. 2008). As extensive deforestation continues in and around BBSNP, many small remnant fragments of forest have been arbitrarily retained in the agricultural landscape. This is usually due to terrain that is not conducive to clearing or planting. These fragments vary in size and distance from the Park boundary and are often ephemeral. However, there have been no investigations into the mammalian presence in these fragments, and no consideration has been given to their utility in broad-scale conservation planning. In this study, we conducted camera trap surveys in BBSNP and five surrounding fragments. We compared the presence and relative abundance of species found within the Park and of those within the fragments to investigate whether forest-dwelling species used the fragments. As the fragments were small (between 0.012 and 0.152 km²), we suspected that small mammals would comprise the majority of species inhabiting the fragments, but that larger species might use them periodically for resources or as movement corridors. Determining which species utilize fragments is an important step in assessing the conservation value of the habitat.

Methods

Study area

BBSNP, encompassing 3245 km^2 , is the third largest protected area in Sumatra (Fig. 1). Located in southwest Sumatra between the coordinates $4^{\circ}31'$ to $5^{\circ}57'$ S and $103^{\circ}34'$ to $104^{\circ}43'$ E, the park covers 150 km along the Bukit Barisan Mountain Range, with topography ranging from coastline in the south to mountainous forest reaching up to 1964 m in the north (Government of the Republic of Indonesia 2004). BBSNP experiences seasonal rainfall ranging from 3000 to 4000 mm/year and temperatures of $22-35^{\circ}$ C (O'Brien et al. 2003). It is the major watershed for the southwest region of the island. BBSNP was declared a Wildlife Sanctuary in 1935, a National Park in 1982 and a UNESCO World Heritage Site in 2004. It is part of the Tropical Forest Heritage of Sumatra and contains some of the largest tracts of lowland tropical rainforest on the island (UNESCO World Heritage Centre n.d.). It is considered an important forest area for tiger conservation and is also a critical habitat for endangered species such as the Sumatran rhino, Sumatran striped rabbit (*Nesolagus netscheri*) and Sumatran elephant (Wibisono 2005, Dinerstein et al. 2006, McCarthy et al. 2012). The park is surrounded by villages, agricultural fields and oil palm plantations. With increases in coffee prices, many small-scale coffee farmers have moved to the area, and agricultural expansion for coffee production has been the major driver of deforestation in the Park in recent years (Suyanto 2007, Gaveau et al. 2009).

We also worked in five randomly selected fragments outside the Park (Fig. 1). Owing to the lack of mapping and other data, we chose fragments along the edge of BBSNP that represented a sample of the available fragment sizes and were varying distances from the border of BBSNP. Selected fragments were located 0.59–1.97 km from the border of the fragment to the border of the protected forest in BBSNP and were surrounded by coffee plantations. One of the fragments was partially located within the official Park boundary but was isolated from the contiguous forest due to significant illegal deforestation. Fragments ranged in size from 0.012 to 0.152 km². There are several small villages nearby (fewer than 20 houses per village) and scattered houses throughout the area. There are some limited small-scale food crops grown nearby, but the majority of the landscape is composed of coffee plantations.

Camera trapping

We conducted camera trapping within BBSNP between June and October 2010 (two cameras) and between January and September 2011 (seven cameras) using digital remote cameras (Reconvx HC500, Holmen, WI, USA). The cameras were motion-sensored and operated constantly, using infrared photography at night. The cameras took a series of five photographs each time they were triggered with a 1-s delay between pictures, and the date and time of the pictures being taken were automatically recorded. We placed cameras within a 20-km² sampling block (Fig. 1) that was the focus of a previous camera trapping study (McCarthy et al. 2015). We selected a random Universal Transverse Mercator (UTM) coordinate within the block and placed a camera within 100 m of that coordinate at the location determined to be most optimal for obtaining mammal photographs. These locations were generally along animal trails that showed signs of recent activity. We secured cameras on tree trunks 25 cm above the forest floor and checked them every 30-35 days. In some cases, we moved cameras to a new UTM coordinate within the subunit to get better coverage; in other cases, we changed their batteries but did not move the cameras. Scent lures (chicken body parts, Calvin Klein One perfume (CK) or a commercial scent lure) were placed directly in front of the cameras. We used scent lures to maximize the chance that mammals would step in front of the cameras to investigate the scent, but did not expect them to draw animals from any distance. Previous studies have indicated that a wide array of scent lures do not bias density estimates generated by camera trapping, meaning that there is a low probability that scent lures would draw an individual outside of their home range (Braczkowski et al. 2016, Jacques et al. 2016). In addition, more recent data have shown that the use of lures at camera trap stations does not significantly increase the detection rate of mammals in comparison to camera trap stations with no scent lures, indicating that our use of scent lures was likely ineffectual (Maxwell 2018).

We also conducted camera trapping in five fragments outside of BBSNP between June and September 2013 (Fig. 1). Within fragments, cameras (Reconyx HC500, Holmen, WI, USA, and Bushnell Trophy Cam HD, Overland Park, KS, USA) were set using the same settings described above, except that the cameras took a series of three photographs every time they were triggered. Two cameras were placed within each fragment for a total of ten camera trap stations. The small size of the remnant fragments made the positioning of cameras in remnant fragments somewhat irregular. The locations were chosen to be as far apart as possible in each fragment (the smallest minimum distance between cameras was c. 10 m for the smallest fragment that was c. 12 m in size), positioned along trails or in clearings. Cameras were deployed for 30-35 days, after which they were checked so that batteries or memory cards could be replaced, and in some cases cameras were moved to different locations within the fragment to improve coverage. We used solely CK scent lures at all camera trap stations in the forest fragments, but did not expect that the use of any scent lures would affect the species present in the forest fragments (Braczkowski et al. 2016, Jacques et al. 2016, Maxwell 2018).

The number of trap nights for each camera was calculated as the number of days between deployment and retrieval, or the date of the last photograph captured if this was not the retrieval date. Each photograph of a mammal was identified to the species level where possible. If we were unable to determine the species but were able to identify it as a separate taxonomic unit, we included it in the analysis as a separate species (e.g., Sciuridae sp., Tragulus sp.). Poor-quality photographs where we could not identify the animal to the order level were excluded. Photographs of the same species taken within 1 hour of the first picture were considered a single detection event if we were unable to identify it as a separate individual. If multiple individuals were seen in a photograph, we counted it as multiple independent photographs; for example, if there were two macaques in a photograph, we counted it as two independent photos.

Data analysis

All analyses were conducted in R version 3.2.0 (R Core Team 2016). To compare species composition in the protected forest and fragments, we constructed species accumulation curves using the function *specaccum* in the vegan library using Kindt's exact method (Oksanen et al. 2015). We used the function *poolaccum* in the vegan library to estimate overall species richness (including observed and unobserved species) in the protected forest and fragments. We computed the estimates using Chao's, jackknife and bootstrap methods. Chao's method is beneficial when many individuals are only captured a few times, because jackknife and bootstrapping tend to underestimate species richness if there are a high number of rare species or too few samples. However, Chao's method is less precise than the other two methods and may not work if average capture probability is large (Smith & van Belle 1984, Chao 1987).

To compare the relative abundances of each species between the protected forest and fragments, we calculated photograph rates as the number of photographs of the species per 100 trap nights. We then compared photo rates between the protected forest and fragments using a Poisson test (*stats::poisson.test* function in R) with a significance level of p < 0.05.

Results

We had a total of 904 trap nights (155 for Fragment 1, 218 for Fragment 2, 214 for Fragment 3, 187 for Fragment 4 and 131 for Fragment 5) and 386 independent photographs in the fragments (42.7 independent photographs/100 trap nights), and 1381 trap

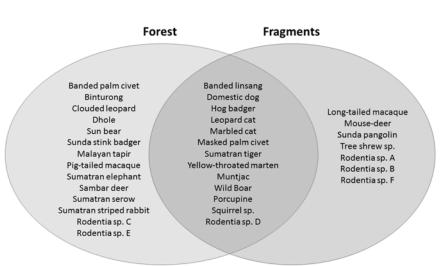


Fig. 2. A comparison of the mammalian species compositions of the primary forest of Bukit Barisan Selatan National Park (cameras deployed 2010–2011) and the five surrounding forest fragments (cameras deployed 2013).

nights and 247 independent photographs in the protected forest (17.9 independent photographs/100 trap nights). Twenty-eight mammal species were observed in the protected forest and 21 mammal species were observed in the fragments (Fig. 2 and Table 1), but species accumulation curves did not reach their asymptote in either location (Fig. 3). Estimates for total species richness were higher for the protected forest across most metrics (Table 2).

The number of species observed in each fragment ranged from 7 to 11 (Table 1). All fragments contained at least one felid species, with a leopard cat and a golden cat observed in the smallest fragment, and a Sumatran tiger and a leopard cat observed in the second smallest fragment. A marbled cat was seen only in the largest fragment. Sunda pangolins (*Manis javanica*) were also exclusively observed in the smallest two fragments.

Discussion

This study highlights the role of fragments and indicates their possible utility in landscape-level habitat management efforts in Sumatra.

Consistent with previous studies, we observed fewer species in the fragments than the intact protected forest (Fischer & Lindenmayer 2007, Sampaio et al. 2010). However, while camera trapping in the protected forest took place over multiple seasons, camera trapping in the remnant fragments only took place in June to September, and thus may have missed seasonal variation in fragment use. This could have contributed to the lower number of species observed. Interestingly, we did observe a greater photograph rate in the fragments than in the protected forest, although we note that photograph rates and other relative abundance indices do not account for differences in detectability between sites. This may have been a reflection of animals being funnelled into the fragments as they moved through limited habitat on the landscape. Our data do not allow us to substantiate this hypothesis, as we had limited camera trap coverage in the primary forest, but this observation is notable and deserves further investigation.

Because different species have different habitat size requirements, smaller habitat patches tend to support fewer species than larger ones, and the composition of smaller patches is often a subset of species in larger habitat patches (Fahrig 2003). The landscape matrix surrounding the fragments can also influence the species composition by influencing movement, survival and reproduction (Fahrig 2003). In some cases, species may not reside in these patches, but merely use them for food or temporary shelter. However, the lower species richness of the fragments does not necessarily indicate that fragments have low conservation value. While large mammals may be unable to survive in small remnant fragments, mid-sized generalist species were found to be more abundant in small neotropical forest fragments than in the primary forest, and small remnant patches (<100 ha) in Amazonian Brazil were found to support some forest bird and mammal species (Turner & Corlett 1996, Sampaio et al. 2010). Similarly, in our study area, we found several species to have greater or non-significantly different photograph rates in the fragments than in the protected forest (Table 1).

We did not observe dhole (*Cuon alpinus*), Malayan tapir (*Tapirus indicus*), Sumatran elephant (all endangered species) or sambar deer (*Rusa unicolor*, vulnerable species) in the fragments. It is likely that the fragments were not large enough to provide sufficient resources for large and wide-ranging species. Hunting pressure is greater in more disturbed areas such as fragments, which could also explain the absence of hunted species such as sambar deer (O'Brien et al. 2003). It is also possible that some of these species do utilize the fragments, but were not observed during the camera trapping period, as elephant signs were found in the fragments.

Four of the five felid species observed in the protected forest (golden cat, marbled cat, Sumatran tiger and leopard cat) were observed in the fragments. Leopard cats had a greater (though not significantly greater) photograph rate in the fragments. In previous studies, leopard cats were found in greater relative abundance closer to forest edges (Azlan & Sharma 2006, Pusparini et al. 2014, McCarthy et al. 2015). Our results are also consistent with the conclusions of Rajaratnam et al. (2007) that leopard cats may depend on forest fragments for survival; they are commonly found in close proximity to open areas and human settlements, and may use forest fragments as a refuge. While tigers may not depend on fragments to the same degree as leopard cats, their observation in the fragments indicates that they may use them for movement, supporting Sunarto et al.'s (2012) conclusion that fragments may act as steppingstones between suitable habitats.

In addition to felids, the fragments also contained several species that were not observed in the protected forest, including small rodents such as tree shrews, long-tailed macaques and the Sunda pangolin, the latter of which is considered critically endangered by the International Union for Conservation of Nature (IUCN) (Challender et al. 2014). This may be due to limited sampling in BBSNP, as several of these species, including Sunda pangolins, have been observed there (O'Brien & Kinnaird 1996). Sunda **Table 1.** Photograph rates per 100 trap nights of mammal species photographed in Bukit Barisan Selatan National Park (cameras deployed 2010–2011) and five surrounding forest fragments (cameras deployed 2013). Significantly different rates (calculated using a Poisson test with p < 0.05) are highlighted in bold. An 'X' indicates which forest fragments contained the species.

Common name	Scientific name	Primary forest photograph Forest fragment photograph rate rate		Fragment (size in km/distance to primary forest in km)				
				1 (0.13/ 0.594)	2 (0.012/ 1.315)	3 (0.15/ 1.967)	4 (0.047/ 1.145)	5 (0.018/ 1.826)
Banded linsang	Prionodon linsang	0.072	0.110	Х				
Banded palm civet	Hemigalus derbyanus	0.652	0.000					
Binturong	Arctictis binturong	0.072	0.000					
Clouded leopard	Neofelis diardi	0.145	0.000					
Dhole	Cuon alpinus	0.290	0.000					
Domestic dog	Canis lupus familiaris	0.072	0.331			Х		
Golden cat	Pardofelis temminckii	0.797	0.331	Х	Х			
Hog badger	Arctonyx collaris	0.072	0.110			Х		
Leopard cat	Prionailurus bengalensis	0.072	0.331		Х		Х	Х
Long-tailed macaqu		0.000	0.331		х	Х		
Malayan tapir	Tapirus indicus	1.810	0.000					
Marbled cat	Pardofelis marmorata	0.797	0.221			Х		
Masked palm civet	Paguma larvata	1.086	2.320	Х	Х		Х	
Mouse-deer	Tragulus sp.	0.000	6.630			Х		Х
Muntiac	Muntiacus muntjac	4.852	4.862	Х		Х	Х	Х
Sunda pangolin	Manis javanica	0.000	0.663		Х			Х
	Macaca nemestrina	1.376	0.000					
Porcupine	Hystrix sp.	0.507	0.110		Х			
Rodentia sp. A	J	0.000	0.110					Х
Rodentia sp. B		0.000	0.110			Х		
Rodentia sp. C		0.072	0.000					
Rodentia sp. D		0.072	0.110	Х				
Rodentia sp. E		0.072	0.000	~				
Rodentia sp. F		0.000	0.110				Х	
Sambar deer	Rusa unicolor	0.217	0.000				~	
Squirrel sp.	Sciuridae sp.	0.145	9.171	Х	х	х	Х	Х
Sumatran elephant		0.072	0.000	X	~	~	~	X
Sumatran serow	Capricornis sumatraensis	0.145	0.000					
Sumatran striped rabbit	Nesolagus netscheri	0.145	0.000					
Sumatran tiger	Panthera tigris sumatrae	0.290	0.110					Х
Sun bear	Helarctos malayanus	0.362	0.000					
Sunda stink badger	,	0.145	0.000					
Tree shrew sp.	Tupaiidae sp.	0.000	4.088		Х	Х	Х	Х
Wild boar	Sus scrofa	0.724	6.961	Х	X	X	X	X
Yellow-throated marten	Martes flavigula	0.145	0.552	x	x	x		

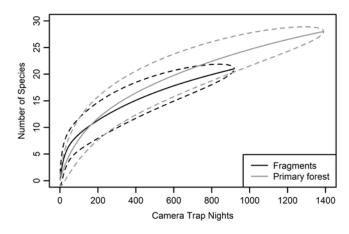


Fig. 3. Species accumulation curve for five forest fragments outside of Bukit Barisan Selatan National Park, Sumatra (black line). The curve was created using camera trap data collected in 2013. Species accumulation curve for the primary forest study site in Bukit Barisan Selatan National Park (grey line). The curve was created using camera trap data collected between 2010 and 2011. Dashed lines denote 95% confidence intervals.

Table 2. Estimated mammal species richness in the forested study area of Bukit Barisan Selatan National Park and five forest fragments in the surrounding landscape. 'Species' is the observed species richness. 'Chao', 'jackknife' and 'bootstrap' are species richness estimators that account for species that were unobserved by the camera traps.

Estimate type	Forest		Fragment		
	Estimate	Standard error	Estimate	Standard error	
Species	28	-	21	-	
Chao	35.13	5.90	36.98	16.50	
Jackknife	37.99	3.16	28.99	2.83	
Bootstrap	32.67	1.78	24.41	1.51	

pangolins are in serious decline throughout their range, and the biggest threat to them is illegal hunting for their meat and scales, mostly to supply the traditional medicine trade in China (Challender 2011). Much of this supply is obtained from Indonesia and Malaysia (Challender 2011). It is therefore notewor-thy that we captured multiple photographs of pangolins in the two smallest fragments in areas completely surrounded by coffee plantations and humans.

Our fragments were close to the intact primary forest. This may increase the number of species that can be supported, because individuals in our study area can utilize both the fragments and the protected forest, assuming they can cross non-forested areas. If individuals can use a network of interconnected fragments, it may increase ecosystem resilience by providing functional diversity and connectivity (del Castillo 2015). Maintaining interconnectedness in the landscape through a network of fragments surrounded by coffee plantations may be beneficial for mammal species in Sumatra, as it appears that some are able to move between them across the human-dominated matrix.

Our five small fragments outside BBSNP harboured a surprisingly high level of biodiversity, including species of conservation concern. The fact that pangolins, golden cats, marbled cats and Sumatran tigers were utilizing this habitat is significant, especially because habitat loss is such an important reason for decline in many species. Increasing habitat connectivity around BBSNP may help sustain populations of species with large home ranges and may alleviate problems associated with small populations and a lack of gene flow by connecting BBSNP to nearby primary forest (the closest being Bukit Balai Rejang Selatan, which is designated as a class II Tiger Conservation Landscape; Sanderson et al. 2006). Although studies of other forest fragments have found that smaller patches support less biodiversity and that greater distances between fragments or primary forest may decrease the number of species, these responses can be species specific and dependent on the landscape matrix (Laurance et al. 2002). Factors such as greater human density or increased disturbance in the matrix may decrease connectivity. It appears that many species are utilizing relatively small fragments surrounded by coffee plantations around BBSNP. Fragments such as these are present throughout Sumatra and therefore should be considered as part of the conservation landscape.

Our study was small in scale, yet it provides important information on the utility of remnant forests in landscape-level conservation initiatives. Future studies should examine whether fragments in areas farther from core forests and of varying sizes in Sumatra still support high levels of biodiversity and whether species are in fact utilizing the areas as steppingstones between core habitats. If so, this would indicate that remnant forests may play an integral part in the conservation of Sumatran wildlife.

Author ORCIDs. (D) Sarah R Weiskopf 0000-0002-5933-8191

Acknowledgements. We thank our field assistants Agus, Nedy and Teeunk, and the many others who helped us to set up our cameras in sometimes challenging conditions. We thank J Buler for his helpful comments.

Financial support. This study was supported by the Wildlife Conservation Society – Indonesia Program, the Mohammed bin Zayed Species Conservation Fund, Panthera, The Clouded Leopard Project, the United States Fish and Wildlife Service Tiger Conservation Fund, the National Fish and Wildlife Save the Tiger Fund, the University of Delaware, the Small Cat Conservation Fund, the Cat Action Treasury and Idea Wild. It was undertaken with cooperation with the University of Lampung, the staff of Bukit Barisan Selatan National Park, the Indonesian Ministry of Research and Technology and the Indonesian Ministry of Forestry.

Conflict of interest. None.

Ethical standards. None.

References

- Azlan JM, Sharma DSK (2006) The diversity and activity patterns of wild felids in a secondary forest in Peninsular Malaysia. Oryx 40: 36–41.
- Braczkowski AR, Balme GA, Dickman A, Fattebert J, Johnson P, Dickerson T, Macdonald DW, Hunter L (2016) Scent lure effect on camera-trap based leopard density estimates. *PLoS One* 11: e0151033.
- Challender D, Nguyen Van T, Shepherd C, Krishnasamy K, Wang A, Lee B, Panjang E et al. (2014) Manis javanica. The IUCN Red List of Threatened Species [www document]. URL http://www.iucnredlist.org/ details/12763/0
- Challender DWS (2011) Asian pangolins: increasing affluence driving hunting pressure. TRAFFIC Bulletin 23: 92–93.
- Chao A (1987) Estimating the population size for capture–recapture data with unequal catchability. *Biometrics* 43: 783–791.
- del Castillo RF (2015) A conceptual framework to describe the ecology of fragmented landscapes and implications for conservation and management. *Ecological Applications* 25: 1447–1455.
- Dinerstein E, Loucks C, Heydlauff A, Wikramanayake E, Bryja G, Forrest J, Ginsberg JR et al. (2006) Setting Priorities for the Conservation and Recovery of Wild Tigers: 2005–2015. A User's Guide. Washington, DC, and New York, NY, USA: WWF, WCS, Smithsonian and NFWF-STF.
- Dunning JB, Danielson BJ, Pulliam HR (1992) Ecological processes that affect populations in complex landscapes. *Oikos* 65: 169–175.
- Edwards DP, Hodgson JA, Hamer KC, Mitchell SL, Ahmad AH, Cornell SJ, Wilcove DS (2010) Wildlife-friendly oil palm plantations fail to protect biodiversity effectively. *Conservation Letters* 3: 236–242.
- Fahrig L (2003) Fragmentation on of habitat effects biodiversity. Annual Review of Ecology and Systematics 34: 487–515.
- Fischer J, Lindenmayer DB (2007) Landscape modification and habitat fragmentation: a synthesis. *Global Ecology and Biogeography* 16: 265–280.
- Gaveau DLA, Curran LM, Paoli GD, Carlson KM, Wells P, Besse-Rimba A, Ratnasari D, Leader-Williams N (2012) Examining protected area effectiveness in Sumatra: importance of regulations governing unprotected lands. *Conservation Letters* 5: 142–148.
- Gaveau DLA, Linkie M, Suyadi, Levang P, Leader-Williams N (2009) Three decades of deforestation in southwest Sumatra: effects of coffee prices, law enforcement and rural poverty. *Biological Conservation* 142: 597–605.
- Gilroy JJ, Edwards FA, Medina Uribe CA, Haugaasen T, Edwards DP (2014) Surrounding habitats mediate the trade-off between land-sharing and land-sparing agriculture in the tropics. *Journal of Applied Ecology* 51: 1337–1346.
- Government of the Republic of Indonesia (2004) Tropical Rainforest Heritage Nomination [www document]. URL https://whc.unesco.org/uploads/ nominations/1167.pdf
- Hammond D (1997) Asia-Pacific Forestry Sector Outlook Study: Commentary on Forest Policy in the Asia-Pacific Region (A Review for Indonesia, Malaysia, New Zealand, Papua New Guinea, Philippines, Thailand and

Western Samoa). Working Paper No: APFSOS/WP/22. Rome, Italy: Food and Agriculture Organization of the United Nations.

- Hedges S, Tyson MJ, Sitompul AF, Kinnaird MF, Gunaryadi D, Aslan (2005) Distribution, status, and conservation needs of Asian elephants (*Elephas maximus*) in Lampung Province, Sumatra, Indonesia. *Biological Conservation* 124: 35–48.
- Isnan MW, Subrata DD, van Strien NJ (2006) Annual Report 2006. Bogor, Indonesia: Indonesian Rhino Conservation Program.
- Jacques RJ, Kapfer JM, Eshelman BD (2016) Lack of response to olfactory lures among mammals in riparian habitat in southern Wisconsin. *The Canadian Field Naturalist* 130: 15–21.
- Kinnaird MF, Sanderson EW, Brien TGO, Wibisono HT, Woolmer G (2003) Deforestation trends in a tropical landscape and implications for endangered large mammals. *Conservation Biology* 17: 245–257.
- Koh LP (2008) Can oil palm plantations be made more hospitable for forest butterflies and birds? *Journal of Applied Ecology* 45: 1002–1009.
- Laumonier Y, Uryu Y, Stu M, Budiman A, Setiabudi B, Hadian O (2010) Eco-floristic sectors and deforestation threats in Sumatra: identifying new conservation area network priorities for ecosystem-based land use planning. *Biodiversity Conservation* 19: 1153–1174.
- Laurance WF, Lovejoy TE, Vasconcelos HL, Bruna EM, Didham RK, Stouffer PC, Gascon C *et al.* (2002) Ecosystem decay of Amazonian forest fragments: a 22-year investigation. *Conservation Biology* 16: 605–618.
- Lees AC, Peres CA (2009) Gap-crossing movements predict species occupancy in Amazonian forest fragments. *Oikos* 118: 280–290.
- Linkie M, Dinata Y, Nofrianto A, Leader-Williams N (2007a) Patterns and perceptions of wildlife crop raiding in and around Kerinci Seblat National Park, Sumatra. Animal Conservation 10: 127–135.
- Linkie M, Dinata Y, Nugroho A, Haidir IA (2007b) Estimating occupancy of a data deficient mammalian species living in tropical rainforests: sun bears in the Kerinci Seblat region, Sumatra. *Biological Conservation* 137: 20–27.
- Linkie M, Haidir IA, Nugroho A, Dinata Y (2008) Conserving tigers Panthera tigris in selectively logged Sumatran forests. Biological Conservation 141: 2410–2415.
- Linkie M, Martyr DJ, Holden J, Yanuar A, Hartana AT, Sugardjito J, Leader-Williams N (2003) Habitat destruction and poaching threaten the Sumatran tiger in Kerinci Seblat National Park, Sumatra. Oryx 37: 41–48.
- Margono BA, Potapov PV, Turubanova S, Stolle F, Hansen MC (2014) Primary forest cover loss in Indonesia over 2000–2012. *Nature Climate Change* 4: 730–735.
- Maxwell J (2018) The Allure of Lure and Its Impact on Perceived Community Composition When Monitoring Tropical Mammalian Diversity. Senior Thesis, University of Delaware, Newark, DE, USA.
- McCarthy JL (2013) Conservation and Ecology of Four Sympatric Felid Species in Bukit Barisan Selatan National Park, Sumatra, Indonesia. Dissertation, University of Massachusetts Amherst, Amherst, MA, USA.
- McCarthy JL, Fuller TK, McCarthy KP, Wibisono HT, Livolsi MC (2012) Using camera trap photos and direct sightings to identify possible refugia for the Vulnerable Sumatran striped rabbit *Nesolagus netscheri*. Oryx 46: 438–441.
- McCarthy JL, Wibisono HT, McCarthy KP, Fuller TK, Andayani N (2015) Assessing the distribution and habitat use of four felid species in Bukit Barisan Selatan National Park, Sumatra, Indonesia. *Global Ecology and Conservation* 3: 210–221.
- Ministry of Environment and Forestry Indonesia (2014) The Fifth National Report of Indonesia to The Convention on Biological Diversity. Jakarta, Indonesia: Ministry of Environment and Forestry [www.document]. URL https://www.cbd.int/doc/world/id/id-nr-05-en.pdf
- Mohamed A, Sollmann R, Bernard H, Ambu LN, Lagan P, Mannan S, Hofer H, Wilting A (2013) Density and habitat use of the leopard cat (*Prionailurus*

bengalensis) in three commercial forest reserves in Sabah, Malaysian Borneo. *Journal of Mammalogy* 94: 82–89.

- O'Brien TG, Kinnaird MF (1996) Birds and mammals of the Bukit Barisan Selatan National Park, Sumatra, Indonesia. *Oryx* 30: 207–217.
- O'Brien TG, Kinnaird MF, Wibisono HT (2003) Crouching tigers, hidden prey: Sumatran tiger and prey populations in a tropical forest landscape. *Animal Conservation* 6: 131–139.
- Oksanen J, Blanchet FG, Kindt R, Legendre P, Minchin PR, O'Hara RB, Simpson GL *et al.* (2015) vegan: Community Ecology Package [www document]. URL http://cran.r-project.org/package=vegan
- Philpott SM, Bichier P, Rice RA, Greenberg R (2008) Biodiversity conservation, yield, and alternative products in coVee agroecosystems in Sumatra, Indonesia. *Biodiversity Conservation* 17: 1805–1820.
- Pusparini W, Wibisono HT, Reddy GV, Tarmizi T, Bharata P (2014) Small and medium sized cats in Gunung Leuser National Park, Sumatra, Indonesia. *CATnews* 8: 4–9.
- R Core Team (2016) R: a language and environment for statistical [www document]. URL http://www.r-project.org/
- Rajaratnam R, Sunquist M, Rajaratnam L, Ambu L (2007) Diet and habitat selection of the leopard cat (*Prionailurus bengalensis borneoensis*) in an agricultural landscape in Sabah, Malaysian Borneo. *Journal of Tropical Ecology* 23: 209–217.
- Sampaio R, Lima AP, Magnusson WE, Peres CA (2010) Long-term persistence of midsized to large-bodied mammals in Amazonian landscapes under varying contexts of forest cover. *Biodiversity and Conservation* 19: 2421–2439.
- Sanderson EW, Forrest J, Loucks C, Ginsberg J, Dinerstein E, Seidensticker J, Leimgruber P et al. (2006) Setting priorities for tiger conservation: 2005–2015. In: Tigers of the World: The Science, Politics, and Conservation of Panthera tigris, eds RL Tilson, PJ Nyhus, pp. 143–161. New York, NY, USA: Elsevier/Academic Press.
- Smith EP, van Belle G (1984) Nonparametric estimation of species richness. *Biometrics* 40: 119–129.
- Sodhi NS, Koh LP, Brook BW, Ng KL (2004) Southeast Asian biodiversity: an impending disaster. Trends in Ecology and Evolution 19: 654–660.
- Sunarto S, Kelly MJ, Parakkasi K, Klenzendorf S, Septayuda E, Kurniawan H (2012) Tigers need cover: multi-scale occupancy study of the big cat in Sumatran forest and plantation landscapes. *PLoS ONE* 7: e30859.
- Suyanto S (2007) Underlying cause of fire: different form of land tenure conflicts in Sumatra. *Mitigation and Adaptation Strategies for Global Change* 12: 67–74.
- Turner IM, Corlett RT (1996) The conservation value of small, isolated fragments of lowland tropical rain forest. *Trends in Ecology and Evolution* 11: 330–333.
- UNESCO World Heritage Centre (n.d.) Tropical Rainforest Heritage of Sumatra [www document]. URL http://whc.unesco.org/en/list/1167/
- Wibisono HT (2005) Population Ecology of Sumatran tigers (Panthera tigris sumatrae) and Their Prey in Bukit Barisan Selatan National Park, Sumatra, Indonesia. Amherst, MA, USA: University of Massachusetts Amherst.
- Wibisono HT, Linkie M, Guillera-Arroita G, Smith JA, Sunarto, Pusparini W et al. (2011) Population status of a cryptic top predator: An island-wide assessment of tigers in Sumatran rainforests. PLoS ONE 6: e25931.
- WWF- Indonesia AREAS Bukit Barisan Selatan Programme (2007) Gone in an Instant: How the Trade in Illegally Grown Coffee Is Driving the Destruction of Rhino, Tiger, and Elephant Habitat, Bukit Barisan Selatan National Park Sumatra, Indonesia [www document]. URL https://www. wwf.or.jp/activities/lib/pdf_forest/deforestation/CoffeeReport_final.pdf