Steve Pickering D, Seiki Tanaka D and Kyohei Yamada

THE IMPACT OF MUNICIPAL MERGERS ON LOCAL PUBLIC SPENDING: EVIDENCE FROM REMOTE-SENSING DATA

Abstract

How are resources distributed when administrative units merge? We take advantage of recent, large-scale municipal mergers in Japan to systematically study the impact of municipal mergers *within* merged municipalities and, in particular, what politicians do when their districts and constituencies suddenly change. We argue that when rural and sparsely populated municipalities merge with more urban and densely populated municipalities, residents of the former are likely to see a reduced share of public spending because they lost political leverage through the merger. Our empirical analyses detect changes in public spending before and after the municipal mergers with remote sensing data, which allows for flexible units of analysis and enables us to proxy for spending *within* merged municipalities. Overall, our results show that politicians tend to reduce benefits allocated to areas where there are a small number of voters, while increasing the allocation to more populous areas. The micro-foundation of our argument is also corroborated by survey data. The finding suggests that, all things being equal, the quantity rather than quality of electorates matters for politicians immediately after political units change.

Keywords

municipal merger, size of political unit, urban-rural divide, remote-sensing data, Japan

INTRODUCTION

Politics is the art of deciding who gets what, when, and how (Lasswell 1986), and politicians in democracies have to make choices about the allocation of government goods and services in order to maximize their chance of winning elections. This article looks at what happens to the allocation of services and goods by local government when political units merge, using the concurrence of municipal mergers in Japan. We argue that boundary consolidations lead to a transformation in the allocation of public spending because they involve a change in the demographic distribution within the jurisdiction, thereby affecting politicians' calculations as to who gets what, when, and how.

© The Author(s) 2020. This is an Open Access article, distributed under the terms of the Creative Commons Attribution-NonCommercial-NoDerivatives licence (http://creativecommons.org/licenses/by-nc-nd/4.0/), which permits non-commercial re-use, distribution, and reproduction in any medium, provided the original work is unaltered and is properly cited. The written permission of Cambridge University Press must be obtained for commercial re-use or in order to create a derivative work.

In particular, we contend that incumbent politicians will aim to garner votes from the more populous areas of a merged unit in order to maximize their chances of reelection. Because they will want to muster as many votes as possible under the new situation, with an updated set of voters within a new jurisdiction, we argue that, all things being equal, they are likely to allocate more public spending to the parts of the merged unit where there are a larger number of voters, and less to areas where there are a smaller number of voters. To demonstrate this empirically, we exploit the fact that there were a large number of municipal mergers in Japan in the 2000s.

Understanding the effects of concurrent changes in political units and demographics within the units has been an important area of inquiry for scholars for many years. The oretically, there are positive features that tend to come with a larger population size, such as the more efficient provision of public goods and services due to economies of scale, while there are also some potentially negative features, such as a higher degree of the heterogeneity of residents' preferences (Alesina and Spolaore 2003; Dahl and Tufte 1973; Newton 1982). But it has been challenging to test the impact of size empirically because factors correlated with the population size of political units—such as the degree of urbanness, residents' income levels, and tax revenues—also seem to affect the outcome variables we are interested in, such as the provision of public services.¹ Similarly, people who live in areas governed by small local governments may have chosen to move there or acted together to oppose mergers in the past because they prefer features associated with a smaller size and, similarly, because they believe that smaller local governments are able to offer such benefits (Blom-Hansen, Houlberg and Serritzlew 2014).²

Despite these challenges, there has been a growing number of empirical studies trying to nail down the effect of boundary consolidation. In particular, recent studies take advantage of the concurrence of municipal consolidations, which allows researchers to investigate the consequences of a sudden change in the population size in a systematic way. Focusing on the concurrence of mergers is useful because it allows us to exploit variation in mergers, where some municipalities are merged, while others remain intact; the intact municipalities can be used as a "control group." For example, scholars have examined the impact of changes of political boundaries and corresponding demographic changes on the level of spending (Allers and Geertsema 2016; Hanes 2015; Miyazaki 2018; Moisio and Uusitalo 2013; Reingewertz 2012), specific categories of expenditure (Blesse and Baskaran 2016; Blom-Hansen, Houlberg and Serritzlew 2014; Slack and Bird 2013), fiscal balance (Hansen, Houlberg and Pedersen 2014), and the perceived level of public services (Yamada 2018). Others have investigated the consequences of changes in administrative unit size for democracy and political participation, such as voter turnout in national elections (Horiuchi, Saito and Yamada 2015), share of female politicians (Matsubayashi and Ueda 2012), legislative performance (Suzuki and Ha 2018), internal political efficacy (Lassen and Serritzlew 2011), political trust (Hansen 2013), and satisfaction with municipal government (Hansen 2015; see also Tavares 2018 for a review of empirical studies that examine impacts of municipal mergers).

Our study follows this growing literature on boundary consolidations but is unique in at least two ways. First, while many of the previous studies have focused on cases in Europe, our work focuses on Japan and contributes to a growing body of work on boundary changes, both in Japan and in non-European states more generally.³ Second, we examine the potentially uneven impact of mergers *within* merged municipalities: this

has not been fully investigated in the literature on municipal mergers. Empirically, it is difficult to investigate the effect of municipality mergers within merged municipalities, because data for former administrative boundaries usually cease to exist post-mergers. To deal with the issue, we employ remote-sensing data which have not been utilized before in studies of boundary consolidations. Remote-sensing data are especially useful in this line of inquiry because they are not constrained by the current administrative boundaries and thus allow us to track how variables have changed before and after mergers within a merged entity.

A small number of studies have examined the consequences of municipal consolidations within a post-merger municipality. For example, Suzuki and Sakuwa (2017) examine whether the population growth rates after mergers are different across areas within post-merger municipalities. Voda and Svačinová (2019) focus on the spatial distribution of representatives in Czech municipalities after several decades of amalgamations and find that peripheral areas have a smaller number of representatives per capita than municipal centers, while Jakobsen and Kjaer (2016) show that in postmerger Danish municipalities, less populous pre-merger municipalities had a larger number of representatives than their population shares. Our study aims to complement these recent empirical works in several ways. First, by focusing on the case of Japan, we suggest that a different electoral system (e.g., single-member district and proportional representation) may lead to a different outcome in terms of the number of representatives. Second, drawing on the literature about the impact of mergers on the number of representatives, we argue that uneven political leverage through different numbers of representatives within a post-merger municipality also leads to uneven allocation of public spending. Third, by using a novel data set of satellite imagery of the earth at night, which are the most fine-grained and disaggregated data available, we identify how nighttime light images change before and after municipal mergers, and use this information as a proxy for changes in the distribution of public spending. We are aware that the proxy also captures other variables such as general economic activities, and more direct measures of public spending, if available, may thus be a better option. But we reduce the concern of measurement error by combining with original surveys and demonstrate that our political mechanism is indeed plausible.

Our study is also relevant to the literature on distributive politics, which suggests that politicians deliver more benefits to either core or swing voters. Our argument diverges from the previous studies on this topic; we claim that core and swing voters among the new population are unknown to the incumbent in cases of political unit change. Under the new strategic environment, politicians would have to target a new set of unspecified voters. Limited budgets force local governments to select the beneficiaries of public spending, and we speculate that the incumbent has strong incentives to distribute benefits in the most populous geographic areas. As a result, public spending is expected to increase after a merger in locations where the highest numbers of voters live within the newly created municipality, and to decrease in neighborhoods and communities where fewer voters live. Although this expectation is certainly contingent on many other factors, such as electoral rules, partisan composition, and voters' socioeconomic characteristics, this article suggests that, all things being equal, politicians who are uncertain about new constituencies after political unit changes may tend to target more populous areas to receive electoral support.

ARGUMENT AND HYPOTHESES

Municipal mergers inevitably change the electoral distribution of a municipality, generating a new set of voters. Therefore, municipal politicians (i.e. mayors and assembly members)⁴ in the municipalities that experienced mergers face a situation that requires them to change their electoral strategy to gain popularity. This article focuses on one particular strategy that incumbent municipal politicians may adopt in this situation: to increase and/or protect their electoral bases through the distribution of public spending.⁵ This is not an easy task for politicians because mergers may mean an overall decline in resources available to some new merged entities particularly if a merger is undertaken based on the belief that the economies of scale allow the new entities to achieve the same objectives with less spending, thereby leading to distributional conflicts over the limited resources within the merged entities.

In these circumstances, we argue that local politicians tend to allocate public spending to more populous areas because they have relatively more political leverage in a new merged entity. The change in power distribution happens because less populous areas within the same merged entity experience the following two things: (1) a relative decrease in the number of voters; and (2) a decrease in the number of local assembly members. Here, it is important to note that in Japan, municipal politicians can exert substantial influence on the allocation of public spending within a municipality, although national and local bureaucrats and national politicians can certainly influence the *size* of local public spending.⁶ To demonstrate our argument, let us consider a hypothetical scenario in which two areas (i.e., pre-merger municipalities), A and B, merge to form a new municipality X. We assume that Area A is smaller than Area B in population size. Following Dur and Staal (2008) and Yamada (2018), we argue that the political power of residents who live in municipalities with a small population size is likely to decline substantially after the merger. Voters in the former small municipalities (Area A), by definition, have a smaller number of votes than those from more populous areas of the postmerger municipality X (e.g., 5,000 voters in Area A and 20,000 voters in Area B).⁷ Therefore, in municipality-level elections after a merger, all things being equal, politicians may have less incentive to deliver benefits to and receive votes from those smaller areas than from larger areas (see below for another indirect mechanism). And this tendency should be more pronounced under several conditions: if there is no malapportionment within a municipality; if one's preference is associated with his or her geographic location; and if voters in the same geographic area tend to support the same candidate(s).

The hypothetical scenario suggests that our expectation depends to some degree on electoral rules. The rules used in Japan's municipal elections are indeed likely to encourage politicians to put more emphasis on populous areas of a post-merger municipality than on less populous areas. Mayors are elected using the first-past-the-post rule, while assembly members are elected by the single non-transferrable vote (SNTV) rule from a municipality-wide, at-large district.⁸ Therefore, there is no malapportionment in which some areas within a municipality are allowed to elect a larger or smaller number of politicians per resident than other areas in the same municipality. This implies that municipal politicians in the post-merger municipalities do not have strong incentives to seek votes from *Area A* due to their small number of votes.

The distributional change in public spending is also facilitated by an indirect mechanism that affects political power: places like the geographic area A are also likely to lose assembly members. Given the SNTV rule in the assembly election, municipal politicians in Japan tend to divide support bases geographically; they typically develop personal support networks that are concentrated in certain geographic areas (Curtis 1971; Horiuchi 2005). This implies that the number of representatives that a given locality can elect is roughly proportional to its size. While there is no malapportionment within a municipality, the number of assembly members per person varies across municipalities, where smaller municipalities tend to have a larger number of assembly members per person (Saito and Yamada 2011).⁹

In sum, two important factors emerge. First, as the size of municipality increases, so does the number of votes required for securing a seat. Second, municipal mergers almost always lead to a reduction in the assembly size per person, and the extent to which the assembly size per person declines after mergers is greater for areas with smaller population size. Thus, we expect that small areas that experienced mergers (such as our fictitious *Area A*) will be unable to elect as many assembly members as they could before the mergers, leading to a decrease in their political leverage to local governments, which in turn leads to a decrease in the public spending allocated to those areas.¹⁰

Accordingly, we arrive at our first hypothesis:

H1: The level of public spending delivered to areas with a small population size that experienced mergers decreases after the merger.

Our argument also implies that municipal politicians have electoral incentives to cater to the residents of the area that used to be *Area B*. The second hypothesis is thus:

H2: The level of public spending delivered to the area of the municipality that was largest in population size before the merger increases after the merger.

Finally, our argument is based on the premise that the number of votes that a group of voters (in our case, people who live in the geographic area) can provide in municipal elections, relative to the number of votes that other groups can provide, matters. So, the size of a pre-merger municipality relative to that of the post-merger municipality should have decisive impacts on the political power of the area following the merger. Suppose *Area A* is smaller than *Area B* but by a small margin (for example, populations of 5,000 and 5,500, respectively). In this case, *Area A* is likely to preserve influence within the post-merger municipality because of the relatively large number of votes they can offer in elections and the capacity to elect a high percentage of members in the post-merger assembly. Thus, we have our third hypothesis:

H3: Among those small areas that experienced mergers, the level of benefits decreases more substantially in small areas that merged with disproportionately larger areas than in small areas that merged with areas similar in population size.

We note that population size is just one of the factors that explains the effect of a merger on public spending, and we acknowledge the importance of other factors. For example, even with the same population size, some areas within a municipality may receive more public services if the areas have strong local politicians who have strong ties with national politicians of the incumbent party. Alternatively, if areas are high in social capital, then they may be better at organizing collective action and receiving more public services. Still, all things being equal, we believe that population size affects politicians' calculations and the number of assembly members, and thereby the allocation of public spending within a merged entity.

Before moving to our empirical analyses, we theoretically discuss several alternative explanations, which should also clarify our argument. First, one might wonder why geographic voting is fixed along the pre-merger municipal boundaries. Instead, residents of a smaller area might be able to team up with residents of a larger area who live close to the border between the two areas, support the same candidate, and secure representation. We acknowledge that such cooperation may be feasible. However, we expect that the magnitude of the decrease in the number of politicians per person is very large for many of the small areas that experienced mergers. Although they may be able to secure representation by electing one or two assembly members, the impact would not be large enough to sub-stantially mitigate or overturn the negative impacts of the merger. Indeed, we implicitly test the above concern in Hypothesis 3. If the relative population size of the pre-merger area is large, then the residents would be more able to preserve their political power.¹¹

Second, the literature on Japanese politics and elections suggests that voter turnout tends to be higher in rural areas (e.g., Horiuchi 2005). Thus, one might wonder if the higher turnout rate in less populous areas could allow voters there to preserve their political powers. If an area with 1,000 voters (*Area A*) vote at 100 percent, while its merger partner of 2,000 (*Area B*) voters vote at 50 percent; then the number of people who turn out to vote in the election is the same. In that case, politicians may have strong incentives to cater to *Area A* as well. We do not exclude this possibility and would like to carry out further analyses that consider turnout in local elections in more detail in future works. However, if the difference in turnout between rural and urban areas is very large, we should find evidence against our expectations. We hypothesize that small municipalities that experienced mergers would experience a decline in the benefits allocated to the areas; unlike our expectation, if their political powers are somehow preserved due to high voter turnout, then it would be less likely to detect a relative decline in the public spending.

RESEARCH DESIGN

In order to test our hypotheses, we first employ a nationwide survey conducted in 2011-2012 that examines the proposed mechanism of our argument – if a merger decreases political leverage in small areas that merged with large areas, then we should expect that residents in the small areas *perceive* a decline in public services as well as political activities, compared to the counterparts in non-merged similar-size areas.

The survey randomly selected 46 rural municipalities that merged and 43 rural municipalities that did not merge, and asked voters in each group about the change in politicians' behaviors as well as the level of public services after municipal mergers. The sample size is 1,913 for the merger group and 1,832 for the non-merger group.¹²

First the survey asked whether or not the respondents observed a change in the level of public services such as construction and maintenance of roads. Although both the merger and non-merger groups observed a decline in the level of public services, the respondents

in the merger group overall show more dissatisfaction with the municipalities' public services. Specifically, 41.4 percent of the respondents in the merger group answered that the quality of public services had deteriorated in the past ten years and only 13.7 percent answered that it had improved. By contrast, 21.8 percent of the respondents in the non-merger group answered that it had deteriorated, and 23.6 percent said that it had improved. In terms of road construction and maintenance, 31.5 percent in the merger group answered that the conditions of roads had deteriorated in the past ten years; only 19.2 percent answered that they had improved. On the other hand, 16.8 percent in the non-merger group answered that the roads had deteriorated, while 35.6 percent reported that they had improved. These survey findings are largely consistent with our argument.

Next the survey asked questions related to our indirect mechanism: the frequency of interactions between municipal assembly members and voters as reported by the respondents. The percentage of the respondents in the merger group that "frequently" or "occasionally" interacted with municipal assembly members dropped by 24.4 percentage points (45.0 percent to 21.6 percent), whereas it remained rather stable in the intact group (34.6 percent to 33.7 percent). Similarly, the percentage of the respondents in the merger group who "rarely interacted" or "did not interact with them at all" increased from 51.2 percent to 74.7 percent, while the percentage in the non-merger group dropped only marginally (by 1.4 percentage points). The results are again consistent with the mechanism, which may be driving the change in the allocation of public spending: politicians altered the allocation because of the decrease in the need to receive votes from where there are a small number of voters.

The survey results thus provide the first piece of evidence for the proposed political mechanism, but we are also aware that the survey suffers from several shortcomings. First, the survey relies on subjective perceptions about public services and politicians' behavior, and the perceptions may not be driven by actual changes in these activities or public spending more generally. For example, it is possible that residents in merged areas expected more from a merger and thus were more disappointed at the merger outcomes, which may in turn explain the survey results. Second, the survey is also based on a cross-sectional, (subjective) retrospective assessment and it does not allow us to isolate a change in the distribution of public spending over time while controlling for time-invariant variation in factors between merged and non-merged municipalities.

Building on the survey results, we thus move to comparing the distribution of public spending within merged municipalities and matched non-merged municipalities by using a more objective time-series measure: nighttime light images. As explained in more detail below (along with some downsides of the measure), the measure permits us to measure public spending more objectively and allows us to track changes in it over time even before and after a jurisdiction change.

In the following, we conduct three different analyses based on: (1) a comparison between small merged and small non-merged areas; (2) a comparison between small merged and large merged areas; and (3) a ratio between small merged and large merged areas. The first counterfactual inference corresponds to a test for H1. If our hypotheses are correct, we should observe a decrease in the distribution of public spending proxied with nighttime light images in the small, merged areas, while the spending level should remain constant in the small, non-merged areas.

for H2, and we conduct a within-merger case analysis by comparing small, merged areas with larger, merged areas. In this case, we expect to observe a decrease in levels of public spending in the small, merged areas, with spending levels remaining unchanged or even increasing in the larger, merged areas. By contrast, if we observe an increase in the distribution of benefits in small areas that merged, that should serve as sufficient counterevidence for our argument. Lastly, the third analysis corresponds to a test for H3, and we expect that the larger the ratio of the initial population size of the pre-merger municipalities, the larger a decline in public spending we observe in merged small areas.

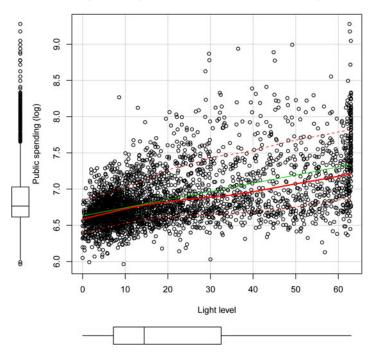
DATA

Ideally, we would use public spending data to construct our dependent variable. However, due to an administrative boundary change after a merger, we cannot trace how the distribution of public spending changes within a municipality before and after the merger. For this reason, we use the degree of change in satellite nighttime light images as a proxy. The data come from the National Geophysical Data Center of National Oceanic and Atmospheric Administration (NGDC-NOAA). The NGDC Earth Observation Group (EOG) specializes in nighttime observations of lights and combustion sources worldwide. The group started working with the Defense Meteorological Satellite Program (DMSP) data in 1994 and has produced a time series of annual cloud-free composites of DMSP nighttime lights.

Light images are captured at an altitude of 830 km above the earth. These images reflect outdoor lights, fires, and gas flares at a fine resolution of 0.56 km and a smoothed resolution of 2.7 km.¹³ Yet, since the satellites only capture lights that are stable, the light images in the paper only show human-made light-sources.¹⁴ The values of the data range from 1 to 63, with background noise replaced with a zero. While several studies confirm that nighttime light images can be used as a proxy of several variables, such as energy consumption, population, gross domestic product, and levels of development or poverty (Elvidge et al. 1997), we argue that they are a reasonable indicator of public spending (e.g., provision of infrastructure and public works). For example, politicians may reduce the number of streetlights in unimportant areas after a boundary change, while they may increase public works in more strategically important areas. Both actions can be captured by the nighttime light images.¹⁵

There is no inherent reason to pre-suppose that nighttime lights can only be used to proxy economic activity or development. The first proposed use of nighttime light data was for the "monitoring of natural resources, society, or geophysical phenomena" (Croft 1979, 55). In recent works, such data have been used for increasingly diverse reasons, such as to measure vulnerability to floods (Ceola, Laio and Montanari 2014) or to look at the relationship between foreign aid and growth (Civelli, Horowitz and Teixeira 2018). Our argument is that nighttime light data are uniquely able to proxy the spatial distribution of public spending. While this relationship has not yet been established for Japan, Min (2015) finds that for Italy, "nighttime light output reflects public investments into electrical infrastructure and is not simply a proxy for private economic activity or industrial output" (Min 2015, 59). Similarly, for the United States, "nighttime light output reflects government investments in public services and not simply private economic activity" (Min 2015, 63). To examine the plausibility of this claim that the satellite

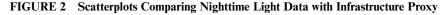
FIGURE 1 Scatterplots Comparing Nighttime Light Data with Spending Proxy

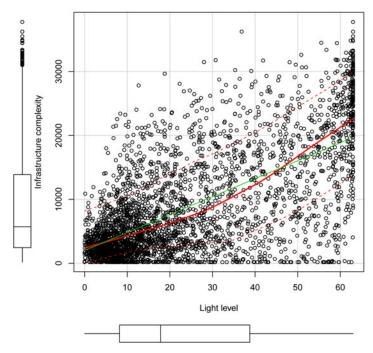


nighttime images at least in part capture the distribution of public spending, we first correlate our nighttime light images with local public spending data at the premerger municipality level in Figure 1 and confirm that they are positively correlated and nighttime light images can capture some variation in public spending.

Because infrastructure development—including road maintenance and construction suggested by the survey finding—is one of the major tools for politicians to distribute benefits in Japan, and nighttime light images are likely to capture such large development, we also construct a separate measure of infrastructure as a proxy of public services and compare it with our nighttime satellite image variables. We apply a new method which we believe is better able to capture levels of infrastructure development than the existing widely used proxy (see Appendix for more details). Here, we analyze the complexity of online map images, using the Google Maps server, and find that the more complex the image, the more developed the infrastructure.¹⁶ For the purposes of this comparison, a map is analyzed based on the coordinates of the centroid of each municipality to give an indication of infrastructure development for that area. Figure 2 shows a scatterplot for the comparison. We see the two variables are also positively correlated, thereby increasing our confidence in our variable.

These points suggest that variation in nighttime light images can be in part explained by variation in public sector activities, but previous studies also caution us to think that some of the overall variation can also be explained by various private activities—both commercial and residential. Still, we assume that a merger does not exogenously affect these private activities in the short-term before and after a merger. Instead, if we



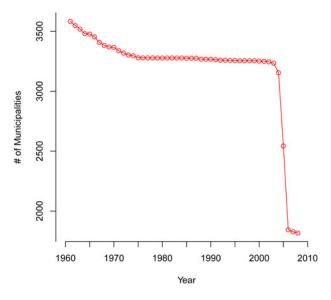


observe an increase in private economic activities, it may be attributed to an increase (or decrease) in localized public services and benefits after a merger. For example, local politicians may decide to install new roads in an area after a merger, and it can lead to more public work as well as private economic activities. Similarly, construction of the new city office building and other public facilities in the city center likely stimulate economic activities (e.g. new restaurants, stores, and housing).¹⁷ It would be ideal, of course, for the variable to capture only public spending; but for these theoretical reasons, as long as local public spending and private activities are positively correlated and merger is in part responsible for the positive relationship, we believe that the use of the variable is justified and satellite nighttime images can be a reasonable, if not perfect, proxy for the distribution of public spending. Another important caveat is that because we cannot separate the post-merger effect of public spending from the post-merger effect of private activities, we are likely to over-estimate the *direct* effect of mergers on public spending in terms of its effect size.

METHODS

Before presenting our research method and analysis in more detail, we first discuss an overview of municipal mergers in Japan to contextualize our case. As Figure 3 shows, the number of municipalities in Japan suddenly dropped between 2003 and 2006. Due to uncertainty over the merger process, some small and large municipalities merged,

FIGURE 3 Number of Municipalities in Japan, 1961–2008



while other similar sized areas remained intact. The central government, particularly the ruling Liberal Democratic Party (LDP), promoted mergers with strong financial incentives, and municipalities had a very limited amount of time in which to decide whether to merge (Nishio 2007).¹⁸ The high degree of uncertainty about possible consequences of mergers impeded the ability of residents of small municipalities and local politicians to precisely anticipate the consequences of mergers with larger municipalities. According to the abovementioned survey of residents in post-merger rural communities, 57 percent of the respondents in rural, merged municipalities were dissatisfied or somewhat dissatisfied with the fact that their municipalities merged, while only 17 percent said they were satisfied or somewhat satisfied with mergers. This implies that it was difficult for residents to clearly and accurately anticipate the impacts of mergers, and it justifies our baseline empirical approach to treat municipal mergers as an exogenous independent variable.¹⁹ We follow the observation and begin by estimating the treatment effect of a merger on public spending in a simple differencein-difference setting. Yet, because we cannot fully disregard a possibility that municipalities that were about to lose public spending were more likely to merge, we reduce the concern by using matching methods (see below for more details).

Based on the contextual information, we now detail our econometric models for evaluating the effects of a municipal merger on the distribution of public spending. Basically, we estimate a cross-sectional model in which the dependent variable is the difference between light levels pre-merger and light levels post-merger within each municipality. Given that our dependent variable is continuous, we employ a linear regression.²⁰

As mentioned above, our main empirical framework is based on a counterfactual analysis between "control" (non-merged municipalities) and "treatment" (merged municipalities) groups, and we employ a difference-in-difference framework (i.e., a test for H1). Our dependent variable comes from the nighttime lights data and measures a change in light images for each municipality. The size of each municipality is an independent variable of our interest, which measures the pre-merger municipality's population size (i.e., the logarithm of population size). The merger variable is a binary indicator flagging whether each municipality experiences a municipal merger. To examine the effect of a municipal merger, we use an interaction term of the municipality size and merger variables. To reduce the concern that omitted variables bias our estimate, we include a vector of control variables in some of the specifications. We also check the parallel trend assumption and confirm that the average nighttime light differences in the premerger trends of the merger and non-merger groups are similar, thereby not leading to a biased estimator (see Figure A.1 in the Appendix). It is also possible that unlike our expectation, the differences between the merged, large and small areas reflect some overtime trends from pre-merger periods. For example, some small areas have been losing economic activities over time, thereby leading to the decision to merge with larger and wealthier, neighboring areas. The difference in our dependent variable we may detect may potentially reflect the existing trends. However, we confirm that this is not the case (see Figure A.1 in the Appendix).

In addition to the main specification, to detect the effect of mergers on the distribution of goods and services within a merged municipality, we compare originally large municipalities with originally small municipalities within those municipalities that merged (i.e., a test for H2). The main difference between the first model and the second is that the latter deals only with municipalities that experience a merger; two variables related to merger are thus not included.

For the municipality size variable, we consider two possibilities. First, as in the first model, we measure the actual size of the pre-merger area's population for each area, and this allows us to test H2 directly. Second, to test H3, we use the ratio of the initial population size of the pre-merger area to the population size of all the pre-merger areas involved in the same merger. This variable ranges from 0 to 1. A smaller population ratio indicates that the size of the post-merger area is relatively large. For example, if an area with 5,000 people merged with another area that had 5,000 people, then the population ratio is 0.5 (5,000 divided by 10,000). If the area merged with the other areas which, in total, had 95,000 people, then the population ratio is 0.05 (5,000 divided by 100,000). Our theory suggests that the political power of voters in a geographic area within a merged municipality should be negatively associated with the population ratio, as the number of votes that the locality can provide is relatively small compared to the entire electorate.

Lastly, although the sudden decrease in the number of municipalities provides us with an opportunity to examine the impact of mergers on public spending, it is possible that the decisions of the mergers are not exogenous and thus the analyses suffer from a selection bias problem. For example, areas that are fiscally wealthy at the time of municipality mergers may be less likely to decide on a merger despite fiscal incentives provided by the central government (Yamada 2016). To address the problem, as a robustness check, we also employ an entropy balancing method (Hainmueller 2012). Entropy balancing enables us to control for imbalances in covariates and focus on estimating the impact of mergers on public spending. Specifically, we use the *Merger* variable as a binary treatment variable and entropy balancing re-weights covariates, so that a treatment group (municipalities that decided to merge) and a control group (municipalities that decided not to merge) share the same mean.

CONTROL VARIABLES

The main specifications include two geographical variables which may affect decisions to merge and levels of nighttime lights: *Ruggedness* and *Distance to Capital*. The presence of mountainous or rugged terrain in a region has long been regarded as an important factor affecting interaction opportunities (see for example Lemke 1995; Merritt 1974; Starr 2003), and accordingly, a measure of such terrain is useful as a control variable. We quantify rugged terrain by analyzing the elevation variance within each municipality. This technique compares the elevation of each pixel to that of each of the immediately surrounding pixels. A mean is then calculated for the municipality.

Distance to capital is also used as a control variable because of its wide support in the social sciences and in Japan studies (e.g., Alesina and Spolaore 2003; Buhaug, Cederman and Rød 2008; Le Billon 2001). As with the infrastructure proxy variable, this figure is based on the coordinates of the centroid of the municipality.²¹

Further, in addition to the Ruggedness and Distance to Capital variables, our entropy balancing analyses control for the following factors that may affect the municipalities' decisions to merge: Revenue Size, LDP Vote Share, Surface Area, and Island Dummy. First, as mentioned above, we include the Revenue Size variable that captures the per capita revenue size of each municipality government, since wealthy municipalities should have less incentive to merge. Similarly, municipalities where the ruling Liberal Democratic Party (LDP) secures the majority of votes may be less likely to merge with other municipalities. In Japan, local politicians are considered as important actors in national politicians' election campaigns. Since municipal mergers theoretically lead to a decrease in the number of local politicians, it is costly for the LDP's national politicians to gamble on municipal mergers and lose important activists for their campaigns—to the extent that they are still dependent on their mobilization. If electorally stronger incumbent LDP Diet members were more successful in preventing mergers in their home districts than others, we should observe a lower chance of mergers in places where the LDP's vote shares were higher prior to the municipal mergers. We thus include the LDP Vote Share variable which is the average of the ruling parties' vote shares for each municipality in the 1990 and 1993 Lower House elections. We also control for two additional geographical variables: Surface Area and Island Dummy. For the former, municipalities that have small surface areas may have more incentive to merge with other municipalities for economies of scale. For the latter, small isolated islands may have technical difficulty in merging with other municipalities, and including them may affect our analysis.

RESULTS

For all the models, we use a sequential modeling strategy and increase complexity in every successive model. The first model is a baseline model without any control variables. Table 1 reports the main results of the counterfactual analysis. First, we find substantial consistency for the results across the models, indicating that our analyses are not sensitive to model specifications. Specifically, with positive significant coefficients of *Population*Merger*, the estimates from Model 1 to Model 3 provide consistent evidence that municipal mergers lead to a decrease in the distribution of public spending proxied

TABLE 1 Entropy Balancing Analysis			
	(1)	(2)	(3)
ln(Population)	0.298***	-0.037	-0.191***
	(0.000)	(0.564)	(0.004)
Merger	-5.059***	-4.628 * * *	-5.442^{***}
	(0.000)	(0.000)	(0.000)
ln(Population)*Merger	0.614***	0.578***	0.659***
	(0.000)	(0.000)	(0.000)
Ruggedness		-0.238***	-0.238***
		(0.000)	(0.000)
Distance from Capital			-0.002***
			(0.000)
Constant	-0.597	4.077***	6.475***
Observations	3242	3241	3241
adj. <i>R</i> 2	0.073	0.13	0.162
BIC	16908.4	16702.7	16591.2

256 Steve Pickering, Seiki Tanaka, and Kyohei Yamada

by nighttime light images in smaller areas. In other words, the distribution of benefits would be more likely to decrease in a small area with a merger than in a similar area without a merger. This result is consistent with H1.²² For the control variables *Ruggedness* and *Distance from Capital*, as expected, more mountainous areas are likely to lose the distribution of benefits. The area that are further away from Tokyo are also likely to experience decreased levels of public spending.

In terms of substantive effects, we simulate the expected change in lights caused by a merger, while holding other explanatory variables at their median. A merger results in a decrease in nighttime light by 5.4 percent.²³ Since it is difficult to interpret an interaction effect from the table (Berry, DeMeritt and Esarey 2010; Brambor, Clark and Golder 2006), we plot a marginal effects figure to show the impact of merger status on the probability of affecting light levels across a range of population sizes. Figure 4 illustrates a clear interaction effect of a merger on light levels: A merger has a negative impact on the amount of light when the size of the population is small, but this negative effect decreases as population size becomes larger and moves toward a positive impact on the amount of nighttime light.

In a test of H2 and H3, Tables A.3 and A.4 in the Appendix report the results for the within-merger analysis. First, Table A.3 suggests that among areas that merged, larger areas are likely to see more public spending proxied with nighttime lights than smaller ones, which is consistent with H2. In substantive terms, according to Model 3, an increase in population size from the 25th percentile to the 75th percentile results in an increase in light images by 45.6 percent. Similarly, Table A.4 shows the main results for the within-merger analysis with the population ratio variable. The table shows that the variable is positive and significant in all three models, which suggests that larger municipalities that merged with smaller ones are more likely to see an increase in public spending than those that merged with municipalities of a similar size. This is consistent with H3. In terms of substantive effects, an increase in population ratio from the 25th percentile to the 75th percentile to the 75th percentile to the 75th percentile is positive and substantive effects, an increase in population ratio from the 25th percentile to the 75th percentile to the 75th percentile (i.e., when the difference becomes larger) results in an increase in light images by 24.7 percent.

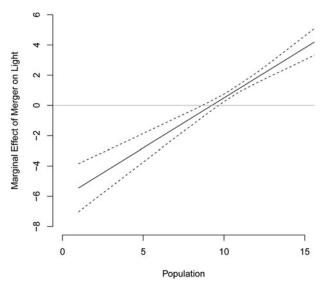


FIGURE 4 Marginal Effect of Merger on Light Images

The analysis has so far found evidence that is consistent with our argument. However, a possible selection bias may lead to biased estimators—municipalities that merged and did not merge may be significantly different from each other. Thus, we now turn to entropy balancing methods that allow us to improve our causal inference by controlling for imbalances in covariates between the merger group and the non-merged group.²⁴

Table 2 reports the results that replicate Model 1 of Tables 1, A.3, and A.4, but adjusts the covariates by entropy balancing. The covariates that are included in each model are: *Ruggedness, Distance to Capital, Revenue Size, LDP Vote Share, Surface Area,* and *Island Dummy.* As can be seen, the entropy balancing analyses show similar results to the previous analyses. Model 1 finds that municipal mergers lead to a decline in public spending proxied by nighttime lights, in particular in small areas. Model 2

	(1)	(2)	(3)
ln(Population)	0.735***	0.912***	
	(0.000)	(0.000)	
Population Ratio			5.789***
			(0.000)
Merger	-1.196		
	(0.202)		
Population*Merger	0.177*		
	(0.071)		
Constant	-4.460^{***}	-5.656^{***}	-2.113***
Observations	3241	2095	2024
adj. <i>R</i> 2	0.081	0.097	0.028
BIC	16991.7	10895.4	10661.7

TABLE 2 Main Analysis




FIGURE 5 Comparison of Light Change before and after Merger: A Case of Toyooka

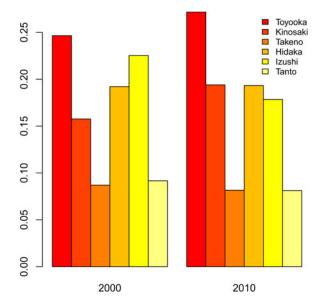
finds that among areas that merged, larger areas are likely to see more public spending than smaller ones. Finally, Model 3 shows that larger areas that merged with smaller ones are more likely to see an increase in public spending than those that merged with areas of a similar size.

To illustrate how a merger results in a change in light images, we now describe an example. Figure 5 shows a temporal change in nighttime light images before and after a merger that the city of Toyooka, Hyogo Prefecture, experienced in 2005. The area previously included six different pre-merger municipalities: Toyooka, Kinosaki, Takeno, Hidaka, Izushi, and Tanto. Toyooka was the largest city among the six and had a population of 47,308 in 2000. Hidaka, Izushi, Takeno, and Tanto follow Toyooka in size and had populations of 18,410, 11,207, 5,751 and 5,731, respectively. Kinosaki had the lowest population, with 4,345 residents. If our argument is correct, we would expect that Toyooka experienced an increase in light images, while the other cities observed a decrease in light images.

First, the left-panel of Figure 5 shows the pre-merger map of Toyooka taken in 2000 and the right-panel shows the post-merger map captured in 2010. Although we observe some changes in night images and an increase in the amount of light in Toyooka after the merger, the human eye has difficulty in determining these differences.

Figure 6 therefore reports the amount of each municipality's light images divided by the total amount of light for both 2000 and 2010. We see that Toyooka, the largest city, previously accounted for 24.6 percent of total lights in the area. The second and third largest cities, Hidaka and Izushi, produced relatively large amounts of light in 2000 (i.e., 19.2 percent and 22.5 percent, respectively). However, the distribution changed after the merger in 2005. Toyooka accounted for 27.2 percent of total lights in the area for an increase in light by 2.6 percentage points following the merger. By contrast, and consistent with our theoretical expectations, we see the smaller cities experience a reduction in the amount of their nighttime lights, except in the case of Kinosaki. While Kinosaki is the smallest area among the six, the area somehow experienced an increase in nighttime light by 3.6 percentage points. Yet, we do not consider Kinosaki a counter-example for our argument, since it is a famous, historic hot spring destination that receives many tourists every year. This geographic location has characteristics that make it attractive to residents of other localities. In other words, we claim that a majority of the post-merger municipality has incentives to cater to the Kinosaki area not because of

FIGURE 6 Ratio of Light for Each Municipality in Toyooka for 2000 and 2010



an electoral monitoring strategy or socioeconomic redistribution, but because of an asset (the hot springs) tied to this specific location that cannot be relocated. Generalizing and testing this point are beyond the scope of this article and left for future work. Yet, overall, the discussion suggests that Toyooka, as the largest city, has more public spending, while the smaller cities except Kinosaki receive less public spending after the merger.

Overall, our empirical analyses have shown that the findings are consistent with our argument. However, it is still possible that other explanations can explain the findings. For example, municipal mergers might have led to a shift in the center of administrative and economic activities and our nighttime light measure partially captures this. Alternatively, due to economies of scale, the overall budget for public spending might have declined after a merger, and local public officials, not politicians, might have decided to provide public goods more efficiently and allocate more resources to larger areas within the merged entity. Still, although we cannot examine the alternative explanations in this article, combined with the survey results above, we believe our empirical analyses have demonstrated that our political mechanism is also plausible.

CONCLUSIONS

Empirically, it is difficult to examine the effect of boundary consolidations within merged municipalities. Accordingly, this area is notably under-examined. This article has sought to address this issue. We have argued that municipal mergers alter the electoral incentives of municipal politicians and result in a change in the allocation of public spending within a merged municipality. Incumbent politicians are likely to allocate a larger amount of public spending to more populous areas and a smaller amount to less populous areas of the post-merger municipality in order to maximize their chances of reelection. The number of assembly members who have support bases in less populous areas of the post-merger municipality is also expected to decrease and this contributes to the change in the spending allocation. Using remote-sensing data and original surveys, we demonstrated that the observed patterns of the allocation of benefits were consistent with our expectations. We acknowledge the limitations of our measures, and we encourage local governments to keep track of data from previous administrative boundaries even after a boundary consolidation, and to make those data publicly available. Still, despite the limitations, we believe this article provides the foundations for future comparative research about the effect of mergers within merged boundaries.

We believe our article and results are related to other important questions on municipal consolidations. Here, we discuss two of them. First, what are the conditions under which local governments with small population size are able to remain small? Our article found that small areas that merged tended to experience a decrease in the level of public spending allocated to their areas. However, one might wonder why those municipalities had chosen to merge instead of remaining intact if they had expected that their political power would become weaker and the level of benefits might decline as a result after the merger. Immediate reason would include the strong financial incentives by the central government to induce mergers of small areas, along with some ways to mitigate opposition from incumbent municipal politicians such as allowing all the incumbent assembly members to stay in office for two years after mergers without election (Yamada 2016). However, this leads to another puzzle: despite having been providing generous transfers to small areas for decades, why did the Japanese government suddenly decide to raise their cost of remaining autonomous, such that many of those small areas with weak fiscal conditions had to choose mergers?²⁵ While investigating this question is beyond the scope of our article, we offer a speculation based on our findings. In general, one of the publicly stated objectives of municipal mergers-in Japan and elsewhere-is to achieve efficiency gains. We showed that the benefits allocated to areas within merged municipalities that have smaller population sizes declined more substantially. Another way to interpret our results would be that those areas used to have a smaller number of residents per municipal politician and thus had been over-represented; compared with municipalities with more residents, they had a larger number of municipal politicians representing them relative to the population size. In that sense, municipal mergers corrected for uneven distributions of municipal politicians and political powers across space. To the extent that sustaining a large number of small municipalities and their politicians is costly, municipal mergers could help the government reduce spending for inter-regional redistribution in the long-run. So, what might have motivated the government—and the LDP, the party in power when municipal mergers were designed and implemented-to alter spatial distribution of powers? One possible factor would be the reapportionment in 1994, which reduced the seat share allocated to rural areas (Horiuchi and Saito 2003). Given the declining electoral importance of rural voters, it was possible, or even necessary, for the LDP to curtail municipalities and municipal politicians in rural areas, which used to be their core supporters (Horiuchi, Saito and Yamada 2009; Rosenbluth, Saito and Yamada 2011).

Second, the impacts of municipal mergers might be moderated by electoral rules. In Japan, all the municipalities use the SNTV rule to elect their assembly members; a candidate's reelection directly depends on the number of votes he or she obtains in comparison with other candidates. Therefore, it is difficult for them to get reelected only by catering to and receiving votes from an area with a small population size. However, if a different electoral rule is used, mergers might not lead to a swift and substantial change in politicians' electoral incentives as well as the allocation of benefits within a post-merger municipality.

For example, Jakobsen and Kjaer (2016) argue that in Denmark, after the wave of municipal consolidations, areas corresponding with pre-merger municipalities of smaller size tended to have a larger number of representatives per person than areas corresponding with pre-merger municipalities of larger population size. Municipalities in Denmark use proportional representation (PR) to elect assembly members. In general, under PR, political parties exert substantial influence on which individuals are included in the party lists presented to the voters. Therefore, PR might make it possible for areas with smaller population size to preserve their political powers, at least in the short-run, to the extent that incumbents from those areas can have influence within their political parties. If so, it is possible that less populous areas of a post-merger municipality receive a higher level of benefits under PR than under SNTV. Future work may test this observable implication and examine whether or not electoral rules mitigate the impact of municipal mergers.

Steve Pickering (steve.pickering@brunel.ac.uk) is Senior Lecturer in the Department of Social and Political Sciences at Brunel University London and was previously Assistant Professor at Kobe University, Japan. He earned a Ph.D. in International Relations from Lancaster University in 2010. His research uses big data and geospatial methods to look at conflict and other political issues.

Seiki Tanaka (S.Tanaka@rug.nl) is Assistant Professor in the Department of International relations and Organization at the University of Groningen and was previously lecturer at the University of Leeds. He earned a PhD in international relations from the University of Tokyo in 2013. His research examines the microfoundations of conflicts.

Kyohei Yamada (kyamada@iu.ac.jp) is Associate Professor in the Graduate School of International Relations at International University of Japan and was previously Specially Appointed Associate Professor in the College of Business at Rikkyo University. He earned a PhD in political science from Yale University in 2013. His research focuses on local government and politics, intergovernmental relations, and Japanese Politics.

Conflicts of Interest

Steve Pickering, Seiki Tanaka, and Kyohei Yamada declare none.

Acknowledgement

The authors are listed in alphabetical order, implying equal authorship. Earlier versions of the article were presented at the Annual Midwest Political Science Association National Conference, the Annual Conference of the European Political Science Association, and the Japanese Association of Electoral Studies Annual Meeting. We are grateful for comments and suggestions from Kristy Buzard, Mihail Chiru, Dawn Dow, Chris Elvidge, Justin Fisher, Shana Gadarian, Seth Jolly, Marie Kjærgaard, Gladys McCormick, Dan McDowell, Anoop Sadanandan, and Abbey Steele. We also appreciate Leigh Newman for her research assistance. The project is funded by the Japanese Association of Electoral Studies International Joint Research Grant.

262 Steve Pickering, Seiki Tanaka, and Kyohei Yamada

SUPPLEMENTARY MATERIAL

The supplementary material for this article can be found at https://doi.org/10.1017/jea. 2020.1.

NOTES

1. We observe that larger municipalities tend to provide a higher level of public services, but this might be due to a higher level of tax revenues they collect, which could be because of their location (urban) and the larger number of companies paying local taxes.

2. For example, municipalities where residents preferred to remain in a homogeneous society but were willing to accept a higher cost of providing public services might have chosen not to merge in the past.

3. Municipal mergers in Japan have received attention from scholars of Japanese politics, as they resulted in a substantial decrease in the number of local politicians and weakened the local support bases of political parties (e.g., Shimizu 2012).

4. In Japanese municipalities, the executive head and the legislative body are directly elected by voters. Thus, throughout this article, "municipal politicians" are used interchangeably with "mayors and municipal assembly members."

5. This does not exclude other electoral strategies such as grassroots electoral campaigning, but this article focuses on the allocation of public spending.

6. More generally, mayors are considered to be the most influential in local decision-making process in Japan, as they are the only actor who can propose a draft budget to the assembly and have veto power over legislative decisions (Hirano 2012). A survey of local politicians in Northeastern Japan also reveals that mayor is perceived as the most influential actor in decision-making of the municipality (Ono and Yamada 2015).

7. As of the pre-merger data (March 2000), the mean and median municipal population sizes were 39,360 and 10,798, respectively. The mean and median among those municipalities that would eventually experience mergers were 26,486 and 8,967. The ratio between the pre-merger municipality's population size and the sum of the population sizes of all the municipalities involved in the same merger (*Area A*'s population size divided by *Area A* and *Area B*'s population sizes combined) was, on average, 0.29. The median was 0.18.

 Municipalities in Japan are diverse in socioeconomic characteristics, yet institutional structures are identical across the country (Saito and Yamada 2011).

9. For example, the average number of assembly members is 47.1 for cities whose population size is greater than 500,000 (not including cities designated by ordinance – large cities whose responsibilities are similar to prefectures) and 40.7 for cities whose population size is between 400,000 and 500,000. However, for cities whose population size is between 50,000 and 100,000 or below 50,000, the average assembly size is 22.1 and 18.3, respectively (Ministry of Internal Affairs and Communications 2015).

10. More precisely, the number of assembly members who have support bases in *Area A* is likely to decrease after the merger because the number of voters in *Area A* is not large enough to elect as many representatives as the area used to elect before the merger.

11. In future works, we hope to further delve into this issue using more detailed information such as the geographic size of the municipality and patterns of settlement within the municipality. To do so, we propose to use population and satellite imagery data at lower levels of aggregation such as census enumeration districts, and to compare benefits delivered to areas in the pre-merger small municipality closer to the city center of the post-merger municipality and benefits delivered to areas further away from the city center.

12. See Yamada (2018) for detailed explanations of the survey and the results.

13. http://ngdc.noaa.gov/eog/dmsp_docs.html. Gas flares were so bright in the earliest attempt to gather digital data on nighttime lights that they presented calibration issues; see Croft (1979), who, even more surprisingly, finds highly illuminated Japanese squid-fishing boats showing up in the data near to the coast of New Zealand.

14. Note that since the amount of nighttime lights human beings use changes every day, the time-series data of the nighttime light images do not follow a simple linear trend and show some temporal variation. However, to ensure accuracy, we conduct the following analysis based on two time points that are the most difficult to find a significant difference.

15. Further, as positive externalities, some scholars find that an increase in street lighting results in crime reduction and prevention (e.g. Farrington and Welsh 2002; see also the recent randomized experiment in New York City by Chalfin, Hansen, Lerner, and Parker 2019), and this benefits only those who live close to improved streetlights.

16. Several methods were considered to measure the complexity of these map images (such as standard deviation of each of the color channels), but the method eventually settled on was the most straightforward: the file size. Larger map files are more complex than smaller map files; accordingly, maps taking more memory have higher levels of infrastructure than maps taking less memory. Additional information on this measure is provided in the Appendix. For an explanation of how data from online map servers can better proxy infrastructure than previous measures, see Pickering 2016; for details on how to apply this method using Google, Bing, OpenStreetMaps and Sina maps, see Pickering 2017.

17. From a voter's perspective, such a change will correspond to a change in the level of his or her overall wellbeing – either directly through better public services and better job opportunities, or indirectly through other private economic activities (e.g. new restaurants and shopping malls). In turn, such improvements (or conversely deterioration) in the areas are likely to affect the decision to support incumbent candidates or not. We assume politicians are well aware of this point.

18. Specifically, the government significantly cut intergovernmental transfers to small municipalities, and offered one-time benefits for mergers such as the repayment of bonds for new construction projects (Saito and Yamada 2011).

19. We provide further information on the timeline of mergers and basic institutional settings of Japanese local government in the Online Appendix.

20. According to the NGDC-NOAA, the digital number values of the satellite images are not strictly comparable from one year to the next and Elvidge et al. (2009; 2014) propose a calibration method to address the issue. However, since our inference is based on within-merger variation in nighttime lights and the overall differences in nighttime light images should not affect our estimates, we employ the nighttime satellite images without using this calibration (see the above-cited NGDC-NOAA website for more details). The robustness check with the calibrated data is reported in Table A.2 in the Appendix. To correct for a lack of independence within units, we run each regression with robust standard errors, clustered by municipality, which improves the reliability of the standard errors when observations are not independent within municipality.

21. These two variables are theoretically relevant in the Japanese context as well. Reapportionment in 1994 mitigated over-representation of rural areas and substantially increased the share of urban constituencies, which induced the ruling parties and the government to allocate more resources to urban areas Horiuchi and Saito (2003). Rural areas likely have larger value of these two variables. Therefore, *Ruggedness* and *Distance to Capital* are expected to have negative impact on our dependent variable.

22. The results do not change even if we include Lightt 1 on the right-hand side.

23. As described above, we are likely to over-estimate the effect. This is the same for subsequent substantive interpretations.

24. Figure A.9 in the Appendix reports the standardized differences in the means before and after entropy balancing. It confirms that imbalances in the control variables are correctly adjusted in all the variables.

25. See Saito and Yamada (2011) for a review of the competing arguments.

References

Alesina, Alberto, and Enrico Spolaore. 2003. The Size of Nations. Cambridge, MA: MIT Press.

- Alkemade, Rob, Mark van Oorschot, Lera Miles, Christian Nellemann, Michel Bakkenes, and Ben ten Brink. 2009. "GLOBIO3: a Framework to Investigate Options for Reducing Global Terrestrial Biodiversity Loss." *Ecosystems* 12 (3):374–390.
- Allers, Maarten A., and J. Bieuwe Geertsema. 2016. "The Effects of Local Government Amalgamation on Public Spending, Taxation, and Service Levels: Evidence from 15 Years of Municipal Consolidation." *Journal of Regional Science* 56 (4):659–682.
- Berry, William D., Jacqueline H. R. DeMeritt and Justin Esarey. 2010. "Testing for Interaction in Binary Logit and Probit Models: Is a Product Term Essential?" American Journal of Political Science 54 (1):248–266.
- Blesse, Sebastian, and Thushyanthan Baskaran. 2016. "Do Municipal Mergers Reduce Costs? Evidence from a German Federal State." *Regional Science and Urban Economics* 59: 54–74.

264 Steve Pickering, Seiki Tanaka, and Kyohei Yamada

- Blom-Hansen, Jens, Kurt Houlberg, and Søren Serritzlew. 2014. "Size, Democracy, and the Economic Costs of Running the Political System." *American Journal of Political Science* 58 (4):790–803.
- Brambor, Thomas, William Roberts Clark, and Matt Golder. 2006. "Understanding Interaction Models: Improving Empirical Analyses." *Political Analysis* 14 (1): 63–82.
- Buhaug, Halvard, and Jan Ketil Rød. 2006. "Local Determinants of African Civil Wars, 1970–2001." Political Geography 25 (3): 315–335.

—, Lars-Erik Cederman and Jan Ketil Rød. 2008. "Disaggregating EthnoNationalist Civil Wars: A Dyadic Test of Exclusion Theory." *International Organization* 62b(3): 531–551.

- Ceola, Serena, Francesco Laio, and Alberto Montanari. 2014. "Satellite Nighttime Lights Reveal Increasing Human Exposure to Floods Worldwide." *Geophysical Research Letters* 41 (20): 7184–7190.
- Chalfin, Aaron, Benjamin Hansen, Jason Lerner, and Lucie Parker. 2019. "Reducing Crime Through Environmental Design: Evidence from a Randomized Experiment of Street Lighting in New York City." Working Paper 25798 National Bureau of Economic Research. www.nber.org/papers/w25798.
- Civelli, Andrea, Andrew Horowitz, and Arilton Teixeira. 2018. "Foreign Aid and Growth: A Sp P-VAR Analysis Using Satellite Sub-National Data for Uganda." Journal of Development Economics 134: 50–67.
- Croft, Thomas A. 1979. The Brightness of Lights on Earth at Night, Digitally Recorded by DMSP Satellite. Technical Report US Geological Survey.
- Curtis, Gerald. 1971. *Election Campaigning Japanese Style University Press*. New York: Columbia University Press.
- Dahl, Robert Alan, and Edward R. Tufte. 1973. Size and Democracy. Stanford, CA.: Stanford University Press.
- de Sherbinin, Alex. 2011. "The biophysical and geographical correlates of child malnutrition in Africa." *Population, Space and Place* 17 (1): 27–46.
- Dixon, Matthew F., Spencer P. Aiello, Funmi Fapohunda, and William Goldstein. 2014. "Detecting Mobility Patterns in Mobile Phone Data from the Ivory Coast." *Mobile Phone Data for Development, Analysis of Mobile Phone Datasets for the Development of Ivory Coast* 9: 656–665.
- Dur, Robert, and Klaas Staal. 2008. "Local Public Good Provision, Municipal Consolidation, and National Transfer." *Regional Science and Urban Economics* 38 (2):160–173.
- Elvidge, Christopher D., Kimberly E. Baugh, Eric A. Kihn, Herbert W. Kroehl, Ethan R. Davis and Craig W. Davis. 1997. "Relation between Satellite Observed Visible-near Infrared Emissions, Population, Economic Activity and Electric Power Consumption." *International Journal of Remote Sensing* 18 (6):1373–1379.
- —, Feng-Chi Hsu, Kimberly E. Baugh, and Tilottama Ghosh. 2014. National Trends in Satellite Observed Lighting: 1992–2012. In Global Urban Monitoring and Assessment Through Earth Observation, ed. Qihao Weng. Boca Raton: CRC Press.
- —, Daniel Ziskin, Kimberly E. Baugh, Benjamin T. Tuttle, Tilottama Ghosh, Dee W. Pack, Edward H. Erwin and Mikhail Zhizhin. 2009. "A Fifteen Year Record of Global Natural Gas Flaring Derived from Satellite Data." *Energies* 2 (3): 595–622.
- Farr, Tom G, Paul A Rosen, Edward Caro, Robert Crippen, Riley Duren, Scott Hensley, Michael Kobrick, Mimi Paller, Ernesto Rodriguez, Ladislav Roth, David Seal, Scott Shaffer, Joanne Shimada, Jeffrey Umland, Marian Werner, Michael Oskin, Douglas Burbank, and Douglas Alsdorf. 2007. "The Shuttle Radar Topography Mission." *Reviews of Geophysics* 45(2).
- Farrington, David P. and Brandon C. Welsh. 2002. "Improved Street Lighting and Crime Prevention." Justice Quarterly 19 (2): 313–342.
- Hainmueller, Jens. 2012. "Entropy Balancing for Causal Effects: A Multivariate Reweighting Method to Produce Balanced Samples in Observational Studies." *Political Analysis* 20 (1): 25–46.
- Hanes, Niklas. 2015. "Amalgamation Impacts on Local Public Expenditures in Sweden." *Local Government Studies* 41 (1): 63–77.
- Hansen, Sune Welling. 2013. "Polity Size and Local Political Trust: A Quasi-Experiment Using Municipal Mergers in Denmark." Scandinavian Political Studies 36 (1): 43–66.
 - —. 2015. "The Democratic Costs of Size: How Increasing Size Affects Citizen Satisfaction with Local Government." *Political Studies* 63 (2): 373–389.
 - ——, Kurt Houlberg, and Lene Holm Pedersen. 2014. "Do Municipal Mergers Improve Fiscal Outcomes?" Scandinavian Political Studies 37 (2): 196–214.
- Hirano, Junichi. 2012. "Shicho no shokureki, tohasei no henyo" [Changes in mayors' career path and partisanship]. *Nenpo Gyosei Kenkyu* 47: 89–114.

- Horiuchi, Yusaku. 2005. Institutions, Incentives and Electoral Participation in Japan: Cross-Level and Cross-National Perspectives. New York: Routledge.
 - —, and Jun Saito. 2003. "Reapportionment and Redistribution: Consequences of Electoral Reform in Japan." *American Journal of Political Science* 47 (4): 669–682.

—, Jun Saito, and Kyohei Yamada. 2009. "Politics of Municipal Mergers in Japan: The Electoral Resource Allocation of the Dominant Party." Paper Presented at the Annual Meeting of the American Political Science Association, Toronto, September 3–6.

——. 2015. "Removing Boundaries, Losing Connections: Electoral Consequences of Local Government Reform in Japan." *Journal of East Asian Studies* 15 (1): 99–125.

Hou, Quan, and Si-Ming Li. 2011. "Transport Infrastructure Development and Changing Spatial Accessibility in the Greater Pearl River Delta, China, 1990–2020." *Journal of Transport Geography* 19 (6): 1350–1360.

- Jakobsen, Morten, and Ulrik Kjaer. 2016. "Political Representation and Geographical Bias in Amalgamated Local Governments." *Local Government Studies* 42 (2): 208–227.
- Kalipeni, Ezekiel, and Leo C Zulu. 2012. "HIV and AIDS in Africa: A Geographic Analysis at Multiple Spatial Scales." *GeoJournal* 77 (4): 505–523.

Langaas, Sindre. 1995. Completeness of the Digital Chart of the World (DCW) Database. UNEP/GRID-Arendal.

Lassen, David D., and Søren Serritzlew. 2011. "Jurisdiction Size and Local Democracy: Evidence on Internal Political Efficacy from Large-Scale Municipal Reform." *American Political Science Review* 105 (2): 238–258.

Lasswell, Harold D. 1986. Psychopathology and Politics. Chicago: University of Chicago Press.

Le Billon, Philippe. 2001. "The Political Ecology of War: Natural Resources and Armed Conflicts." *Political Geography* 20 (5): 561–584.

Lemke, Douglas. 1995. "The Tyranny of Distance: Redefining Relevant Dyads." *International Interactions* 21 (1): 23–38.

- Matsubayashi, Tetsuya, and Michiko Ueda. 2012. "Shishoson Gikai Ni Okeru Josei No Sannyu" [Female Candidacy and Representation in Municipal Assemblies]. Japanese Journal of Electoral Studies 28 (2): 94–109.
- Merritt, Richard L. 1974. "Locational Aspects of Political Integration." In *Locational Approaches to Power and Conflict*, ed. Kevin R. Cox, David R. Reynolds, and Stein Rokkan, 187–212. London: Sage.
- Min, Brian. 2015. Power and the Vote: Elections and Electricity in the Developing World. Cambridge: Cambridge University Press.
- Ministry of Internal Affairs and Communications. 2015. Chiho Gikai ni Kansuru Kenkyukai Hokokusho (Kankei Shiryo) [Report by the Study Group on Local Assemblies (Related Materials)] URL: www. soumu.go.jp/main_content/000354666.pdf, accessed February 13, 2020.
- Miyazaki, Takeshi. 2018. "Examining the Relationship between Municipal Consolidation and Cost Reduction: An Instrumental Variable Approach." *Applied Economics* 50 (10): 1108–1121.
- Moisio, Antti, and Roope Uusitalo. 2013. "The Impact of Municipal Mergers on Local Public Expenditures in Finland." *Public Finance and Management* 13 (3): 148–166.
- Newton, Kenneth. 1982. "Is Small Really So Beautiful? Is Big Really So Ugly? Size, Effectiveness, and Democracy in Local Government." *Political Studies* 3 (2): 190–206.

Nishio, Masaru. 2007. Chiho Bunken Kaikaku [Decentralization Reform]. Tokyo: University of Tokyo Press.

Okayasu, Tomoo, Toshiya Okuro, Undarmaa Jamsran, and Kazuhiko Takeuchi. 2010. "Desertification Emerges Through Cross-Scale Interaction." *Global Environmental Research* 14: 71–77.

Ono, Yoshikuni, and Kyohei Yamada. 2015. "Survey Results of Municipal Council Members in Tohoku Region of Japan" [Tohoku Chiho ni Okeru Shichoson Gikaigiin no Chousa Kekka Houkoku]. *Hōgaku, The Journal of Law and Political Science* 79 (3): 30–100.

Pickering, Steve. 2016. "Introducing SpatialGridBuilder: A New System for Spatial Analysis." Conflict Management and Peace Science 33 (4): 423–447.

- Reingewertz, Yaniv. 2012. "Do Municipal Amalgamations Work? Evidence from Municipalities in Israel." Journal of Urban Economics 72 (2): 240–251.
- Rosenbluth, Frances, Jun Saito, and Kyohei Yamada. 2011. "Electoral Adaptation in Japan: Party Strategy after Electoral Rule Change." *The Journal of Social Science (Shakai Kagaku Kenkyu)* 62 (1): 5–23.
- Rowhani, Pedram, Olivier Degomme, Debarati Guha-Sapir, and Eric F Lambin. 2011. "Malnutrition and Conflict in East Africa: The Impacts of Resource Variability on Human Security." *Climatic Change* 105 (1–2): 207–222.

266 Steve Pickering, Seiki Tanaka, and Kyohei Yamada

- Saito, Jun, and Kyohei Yamada. 2011. "Local Government in Japan." In Routledge Handbook of Japanese Politics, ed. Alisa Caunder, 103–114. London: Routledge.
- Shimizu, Kay. 2012. "Electoral Consequences of Municipal Mergers." Journal of East Asian Studies 12 (3): 381–408.
- Slack, Enid, and Richard Bird. 2013. "Does Municipal Amalgamation Strengthen the Financial Viability of Local Government? A Canadian Example." *Public Finance & Management* 13 (2).
- Starr, Harvey. 2003. "The Power of Place and the Future of Spatial Analysis in the Study of Conflict." Conflict Management and Peace Science 20 (1): 1–20.
- Suzuki, Kohei and Hyesong Ha. 2018. "Municipal Merger and Local Democracy: An Assessment of the Merger of Japanese Municipalities." *Lex Localis* 16(4):759–784.
- Suzuki, Kohei and Kentaro Sakuwa. 2017. "Impact of Municipal Mergers on Local Population Growth: An Assessment of the Merger of Japanese Municipalities." Asia Pacific Journal of Public Administration 38 (4):223–238.
- Tavares, Antonio F. 2018. "Municipal Amalgamations and Their Effects: A Literature Review." Miscellanea Geographica 22 (1): 5–15.
- Voda, Petr, and Petra Svačinová. 2019. "To Be Central or Peripheral? What Matters for Political Representation in Amalgamated Municipalities?" Urban Affairs Review, 1–31, online at https://doi.org/10.1177/ 1078087418824671.
- Yackulic, Charles B, Samantha Strindberg, Fiona Maisels, and Stephen Blake. 2011. "The Spatial Structure of Hunter Access Determines the Local Abundance of Forest Elephants (Loxodonta africana cyclotis)." *Ecological Applications* 21 (4): 1296–1307.
- Yamada, Kyohei. 2016. "Crucial Decisions By Small Towns and Villages: Why Did Some Municipalities Choose to Merge But Others Did Not During the Nationwide Wave of Municipal Mergers in Japan?" International Journal of Public Administration 39 (6): 480–491.
- 2018. "From a Majority to a Minority: How Municipal Mergers in Japan Changed the Distribution of Political Powers and the Allocation of Public Services Within a Merged Municipality." Urban Affairs Review 54 (3): 560–592.