Cultural Keystone Places and the Chumash Landscapes of Kumqaq', Point Conception, California

Torben C. Rick , Todd J. Braje, Lain Graham, Kelly Easterday, Courtney A. Hofman, Brian E. Holguin, Alexis M. Mychajliw, Leslie A. Reeder-Myers, and Mark D. Reynolds

The places in which people live and spend time are steeped in history, memory, and meaning from the intersection of daily life, environmental interactions, cultural practices, and ritual. Geologic features, plants, animals, and ecosystems merge with these cultural histories, forming critical parts of the landscape and areas of "high cultural salience," or "cultural keystone places" (CKPs). We identify Kumqaq' (Point Conception) and the surrounding area in California as a Chumash CKP. Ethnohistoric accounts and contemporary Chumash community members have long demonstrated the importance of Point Conception in Chumash worldview and identity, whereas biologists, ecologists, and conservationists reference the area's rich biodiversity and significance as a biogeographical boundary. Recent archaeological survey of the coastline surrounding Kumqaq' highlights these connections, identifying over 50 archaeological sites—including shell middens, villages, lithic scatters, and rock art—with at least 9,000 years of occupation. Ongoing collaborations among archaeologists, the Nature Conservancy, and Chumash community members help document and understand the long-term linkages between cultural and biological diversity and how integrating these perspectives can help ensure the resilience of this nexus of human and natural history in the Anthropocene future.

Keywords: landscape archaeology, historical ecology, archaeological survey, radiocarbon dating, Anthropocene

Los lugares en los que las personas viven y pasan el tiempo están impregnados de historia, memoria y significado desde la intersección de la vida cotidiana, las interacciones ambientales, las prácticas culturales y los rituales. Los elementos geológicos, las plantas, los animales y los ecosistemas se fusionan con estas historias culturales, formando parte importante del paisaje y áreas de "alta relevancia cultural" o lugares clave de la cultura. Identificamos Kumqaq' (Point Conception) y el área circundante en California, como lugares clave de la cultura Chumash. Los relatos etnohistóricos y los miembros de la comunidad actual Chumash han demostrado la importancia de Point Conception dentro de su cosmovisión e identidad, mientras que los biólogos, ecólogos y conservacionistas hacen referencia a la rica biodiversidad e importancia del área como un límite biogeográfico. Un estudio arqueológico reciente de la línea costera que rodea Kumqaq' destaca estas conexiones, identificando más de 50 sitios arqueológicos, incluidos basureros concheros, pueblos, dispersiones líticas y arte rupestre, que poseen al menos 9,000 años de ocupación. Las colaboraciones continuas entre arqueólogos, la organización The Nature Conservancy y miembros de la comunidad de Chumash ayudan a documentar y comprender los vínculos a largo plazo entre la

Torben C. Rick ■ Department of Anthropology, National Museum of Natural History, Smithsonian Institution, Washington, DC, USA; Department of Archaeology, Max Planck Institute for the Science of Human History, Jena, Germany (rickt@si.edu, corresponding author)

Todd J. Braje ■ Department of Anthropology, San Diego State University, San Diego, CA, USA

Lain Graham ■ Esri, Vienna, VA, USA; Department of Anthropology, National Museum of Natural History, Smithsonian Institution, Washington, DC, USA

Kelly Easterday and Mark D. Reynolds ■ The Nature Conservancy, Lompoc, CA, USA

Courtney A. Hofman ■ Department of Anthropology, University of Oklahoma, Norman, OK; Laboratories of Molecular Anthropology and Microbiome Research, University of Oklahoma, Norman, OK, USA

Brian E. Holguin ■ Department of Anthropology, University of California, Santa Barbara, CA, USA

Alexis M. Mychajliw ■ Departments of Biology and Environmental Studies, Middlebury College, Middlebury, VT, USA Leslie A. Reeder-Myers ■ Department of Anthropology, Temple University, Philadelphia, PA, USA

American Antiquity 87(3), 2022, pp. 487-504

Copyright © Smithsonian Institution and The Author(s), 2022. To the extent this is a work of the US Government, it is not subject to copyright protection within the United States. Published by Cambridge University Press on behalf of the Society for American Archaeology. This is an Open Access article, distributed under the terms of the Creative Commons Attribution licence (https://creativecommons.org/licenses/by/4.0/), which permits unrestricted re-use, distribution, and reproduction in any medium, provided the original work is properly cited.

doi:10.1017/aaq.2021.154

diversidad cultural y biológica y cómo la integración de estas perspectivas puede ayudar a garantizar la resiliencia entre la historia humana y natural en el futuro del Antropoceno.

Palabras clave: arqueología del paisaje, ecología histórica, reconocimiento arqueológica, datación por radiocarbono, Antropoceno

n a time of rapid global change, understanding connections between the places people Live and the relationships they form with local ecosystems through time is important for enhancing conservation biology and human and environmental welfare. Landscapes help shape identity, subsistence and ecology, settlement and land use, and cultural and ritual systems. Archaeologists have long recognized the significance of persistent places—locations that have long-term occupations and that have played a special role in human settlement systems and cultural practices (Gamble 2017; Moore and Thompson 2012; Schlanger 1992; Thompson 2010). Building on earlier work on cultural keystone species (Garibaldi and Turner 2004), Cuerrier and colleagues (2015; see Lepofsky et al. 2017:449) presented the term "cultural keystone places" (CKPs), which is defined as follows:

A given site or location with high cultural salience for one or more groups of people and which plays, or has played in the past, an exceptional role in a people's cultural identity, as reflected in their day to day living, food production and other resource based activities, land and resource management, language, stories, history, and social and ceremonial practices [Cuerrier et al. 2015:431].

CKPs and persistent places are related but distinct frameworks that emphasize the deep time links among place, culture, and ecology. Specifically, Cuerrier and colleagues (2015:432) established 10 indicators of a CKP (Table 1). These indicators emphasize the important relationships and knowledge that Indigenous peoples have with the land-scapes they inhabit. CKPs also emphasize that people actively shape and are shaped by the world around them. CKP designations are especially important because they highlight the connections between biological and cultural diversity that can aid in environmental conservation and cultural preservation (Cuerrier et al. 2015; Lepofsky et al. 2017).

Although CKPs have been described for several locations in Canada, particularly the Pacific Northwest (Cuerrier et al. 2015; Lepofsky et al. 2017), the framework has received limited application in other areas in part because it is relatively new. Here, we draw on an archaeological survey, ethnohistoric data, and contemporary Chumash perspectives to document long-term patterns of coastal land use and settlement spanning at least 9,000 years near Kumqaq', Point Conception, California (Figure 1). Point Conception is a biogeographical boundary point for many coastal and marine species, it harbors unique biodiversity, and it has long been recognized as an area of conservation priority (Dawson 2001; Elsberry et al. 2018). Until recently, the land surrounding Kumqaq' was a private ranch for over a century, and the point itself was owned by the US government. Moreover, few studies had been published about the archaeology of this coastline compared to areas to the north and east.

Kumqaq' is of great importance to the Chumash -particularly the Shmuwich and Samala Chumash—and it is known to some as the Western Gate, or where souls bathe prior to departing for the afterlife (Blackburn 1975; Haley and Wilcoxon 1997, 1999). Flanking the point at the mouths of two large drainages are two historic period Chumash villages: Shilimaqshtush and Shisholop. These villages and a third closely related satellite settlement of Shisholop called 'Upop were described by early Euro-American explorers and in mission records, yielding a variety of ethnohistorical information on the Chumash who lived near Kumqaq' (Gamble 2008; Hudson et al. 1977; Johnson 1988; King and Craig 1978). In the 1970s, members of Chumash bands, activists, and other supporters occupied an area near Point Conception to protest a proposed liquefied natural gas plant, which was ultimately canceled. While working on a Traditional Cultural Property nomination (a formal National Register designation administered by the US National Park Service), Haley and Wilcoxon

Table 1. Ten Indicators of a Cultural Keystone Place Following Cuerrier and Colleagues (2015:432) and the Correlates Identified at Kumqaq'.

10 Indicators of a CKP	Correlate at Kumqaq'			
Agreement within a cultural group about the importance of a place	Strong significance documented by historical and contemporary Chumash community members			
Occurrence in language and discourse	Formally named by the Chumash with different spelling among ethnolinguistic groups			
Intensity and frequency of use	~9,000 years of occupation and >50 recorded sites on the coastline, including two major village complexes			
Diversity of use	Villages, stone tool production sites, a ritual center, rock art sites, etc., attest to the diverse use			
Antiquity of use	At least 9,000 years of occupation through the present day			
Extent of traditional resource management undertaken	Intensive fishing, hunting, shellfish, and plant collecting documented (topic deserves more research)			
Uniqueness	Cultural dividing point for various technologies and exchange; known to some as "Western Gate"			
Ecological diversity	Highly diverse ecosystems and organisms at a biodiversity hotspot and transition zone			
Role in trade and cultural exchange	Xalam and Shisholop were important trading villages with strategic locations			
Role in cultural protocols	Direct connections to specific Chumash ethnolinguistic groups. Ritual center at Point Conception is a sacred spot			

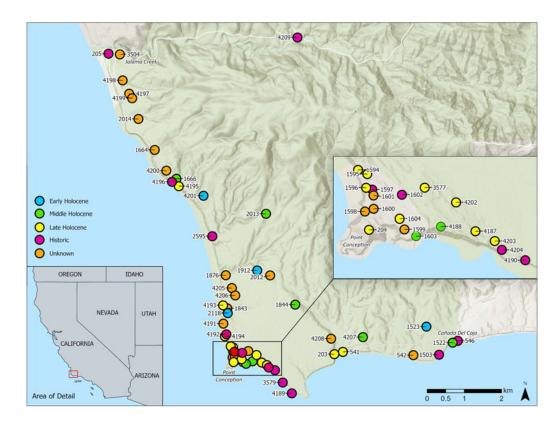


Figure 1. Coastal archaeological sites in Point Conception and their age based on radiocarbon dates or artifact associations. Some dates have multiple components. See Supplemental Table 1 or Figure 4 for other site components. All site numbers should be preceded by CA-SBA-. Site numbers correspond to site descriptions in Table 2 and radiocarbon dates in Supplemental Table 1. Area in green corresponds to the JLDP boundaries. Dots are deliberately large to obscure precise site locations and should be considered as approximate locations. (Drafted by Lain Graham.)

(1997, 1999) revisited the ethnohistory of Kumqaq' and argued that anthropologists had created much of the knowledge around the significance of the area and that the importance of Point Conception among some bands of the Chumash might not have been widespread until recent decades. The Traditional Cultural Property was not formalized, but the research and perspectives from this work generated considerable debate about the making of Chumash identity and traditional customs (see Erlandson et al. 1998; Haley and Wilcoxon 1997), providing a foundation for our work and a means to explore the significance of Kumqaq' over two decades later.

Largely missing from this discussion of the cultural significance of Kumqaq' is an overview and assessment of the archaeology of the region. Several compliance and other archaeology projects have been conducted in and around Point Conception (Erlandson and Vellanoweth 2002; Erlandson et al. 1993; Glassow 1978; Lathrap and Hoover 1975; Nocerino et al. 2016; Ruth 1936; Wilcoxon 1990). However, the area between Jalama Creek and Cañada del Cojo generally appears blank on reviews of Santa Barbara Channel archaeology site maps (see Glassow et al. 2007:Figure 1). Additionally, studies of fishing and shellfishing that explore the importance of the Point Conception biogeographic divide on human subsistence present no data from within this area (Glassow and Wilcoxon 1988; Gobalet 2000). To help fill this void, we present the results of an archaeological survey and radiocarbon dating project focused on a 13 km stretch of coastline surrounding Kumqaq', within an area now known as the Jack and Laura Dangermond Preserve (JLDP), owned and managed by the Nature Conservancy (TNC). Conducted in collaboration with TNC and the Santa Ynez Band of Chumash Indians (SYBCI), our research is guided by two overarching questions:

- (1) Where and when did people settle along the coast on either side of Kumqaq'?
- (2) How do archaeological data on past settlement and land use potentially articulate with ethnohistoric and contemporary Chumash perspectives and the making of a CKP?

We place our work in the context of other collaborative approaches in archaeology and environmental conservation, demonstrating the value of integrating biological and cultural perspectives in an era of rapid environmental and climatic change (Douglass et al. 2019; Gonzalez et al. 2018; Lepofsky et al. 2017; Lightfoot, Cuthrell, et al. 2013).

Context and Background

Point Conception and the JLDP are located on the southern California coast in Santa Barbara County. The JLDP is roughly 24,329 acres, with approximately 13 km of coastline and a mountainous interior. It is bounded by Vandenberg Air Force Base (VAFB) to the north and the Hollister Ranch, an area of private estates, to the east. A small (29.6 acres) parcel of land immediately surrounding Point Conception and its lighthouse is managed by VAFB. We use the term Kumqaq' to refer to Point Conception and the 29.6 acres of land surrounding it. We use the terms Kumqaq' Region or surrounding area to reference the JLDP, which is the larger coastline and interior associated with Kumqaq' and the location of the major Chumash villages that were closest to the Point (Figure 1).

The California coastline at Point Conception makes an abrupt shift to the east-west trending Transverse Range. The coastline north of Point Conception is dominated by surf-swept, sandy beaches flanked by kelp forest and rocky intertidal habitat. In contrast, areas to the east of it are considerably more sheltered, with the Northern Channel Islands oriented as a chain of four islands just offshore. This area marks a mixing of colder northern and warmer southern ocean currents and approximates a biogeographic dividing point for many coastal and marine organisms (Dawson 2001; Elsberry et al. 2018). Terrestrial plant communities in and around Point Conception also harbor unique biodiversity. This location is a biodiversity hotspot, with a high number of endemic species and biogeographic crossroads that serves as a "mixing" zone—or ecotone—between cooler, more maritime climate-adapted terrestrial and freshwater species of the Central Coast and species adapted to the warmer and drier South Coast and Northern Baja California region (Butterfield et al. 2019; Gatewood et al. 2017).

Kumqaq' and the larger Santa Barbara Channel region have been inhabited by the Chumash and their ancestors for at least 13,000 years (Erlandson et al. 2011; Lebow et al. 2015). Chumash refers to a language family with at least three branches (Northern, Central, and Island) and six different languages (Obispeño, Purismeño, Samala/Ineseño, Shmuwich/Barbareño, Isleño/Cruzeño, and Mitsqanaqan/Ventureño), corresponding to different Chumash tribal groups (Golla 2007:80). The JLDP is in the southern part of Purismeño territory (Gamble 2008; Glassow 1978:6, 1996; Johnson 1988). Chumash villages north of Point Conception generally had smaller populations than those to the east along the Santa Barbara Channel (Glassow and Wilcoxon 1988; Johnson 1988). The Kumqaq' area is home to three primary Chumash villages and one satellite village: Shilimaqshtush to the north of Point Conception, Shisholop and the satellite settlement of 'Upop to the southeast of the point, and Xalam in the interior (Gamble 2008; Hudson et al. 1977; Johnson 1988; King 1975; Lathrap and Hoover 1975; Wilcoxon 1994).

Ethnohistoric accounts provide insight into the Chumash people who lived at these villages, but especially Shisholop and Shilimaqshtush. Mission period baptism and census records provide estimates of the number of people living at these villages and direct genealogical ties to contemporary Chumash tribal members, particularly the SYBCI (Johnson 1989a). McLendon and Johnson (1999) noted that there were 106 baptisms associated with Shilimaqshtush and 197 with Shisholop, with population estimates for both villages between 150 and 250 individuals (Brown 1967; Gamble 2008:74; Johnson 1988:113, 115). Shisholop is described as a capital village with at least one chief (Johnson 1988:120) and Crespí, a Franciscan missionary, noted 5-6 canoes and 38 grass houses at the site in AD 1770 (Gamble 2008:75). In addition to these villages, there was a mission period vineyard, olive and walnut orchards, and possibly a winery along Jalama Creek that were aligned with Mission La Purísima, which was located several kilometers to the north (Harrison 1960; Ruhge 2009).

As with the biogeographic divisions, Point Conception marks the approximate location of a number of important cultural differences. It

was a likely dividing point for the use of the tomol (redwood plank canoe)—a technology linked to maritime trade, offshore fishing, and the rise of sociopolitical complexity in the Santa Barbara Channel region. People to the north of the Point used tule reed canoes instead of plank boats, but groups to the east along the Santa Barbara Channel and Northern Channel Islands relied heavily on plank boats (Brown 1967; Gamble 2002, 2008; Landberg 1965). Geographic variation in watercraft types needs further research, but it is supported by differences in archaeological finfish remains from sites to the north and east of Point Conception (Gobalet 2000). The analysis of shellfish remains also demonstrates significant differences in the nearshore habitats that were utilized on either side of the point, although no data from the JLDP were available for either the finfish or shellfish studies (Glassow and Wilcoxon 1988). The offshore waters near Point Conception have produced a number of artifacts identified by local divers. These include net weights that may be from discarded fishing gear along with sandstone bowls and a charmstone that may be from ritual discard, suggesting that the waters off Point Conception are also culturally significant (Hudson 1976, 1979).

Methods and Approach

An important step toward understanding the Kumqaq' region CKP is documenting where and when people lived at various localities and how long-term cultural landscapes were created. In 2019 and early 2020, we conducted a systematic pedestrian survey of the entire 13 km stretch of coastline of the JLDP from Jalama Creek in the north to Cañada del Cojo Creek and to the interior for 0.3–0.75 km, depending on terrain (Rick et al. 2021). Our research was conducted in consultation with the SYBCI Elder's Council, Chumash archaeological consultants, and TNC's JLDP staff.

Survey transects consisted of people spaced out with gaps of 8–10 m between each individual, comparable to other surveys in the region (Perry et al. 2019:584). Archaeological sites were identified through the presence of faunal remains, artifacts, dark soil, and architectural

features on the surface with no subsurface testing. Dense vegetation, recent dune sand or other sediment, road construction, and other obstacles obstructed the identification of archaeological sites or site boundaries in some locations. In these areas, we looked for rodent tailings and other ground disturbances or exposures to help identify site boundaries. Nonetheless, vegetation cover, dune sand, and other sediments hindered our ability to define site boundaries precisely and may have precluded relocation of a few previously recorded or unidentified sites (Rick et al. 2021). Given ongoing erosion and the dense vegetation (iceplant) and recent sand, we anticipate that additional undocumented sites within our survey area are buried or obscured and that additional sites will be identified in the coming years.

Graham built a platform for recording site information in Esri's Collector and Survey123 mobile platforms. This allowed us to record information digitally in the field on a tablet enabled by external Bluetooth GPS, with accuracy of around 1 m. The information recorded in the field was then output into the California Department of Parks and Recreation (DPR) site record format. This required some trial and error to establish proper protocols but proved an important means for digital collection of data that should be instrumental for future surveys and monitoring at JLDP and beyond. Archaeologists are increasingly using Esri's Collector, Survey123, and other GIS mobile applications to record information on handheld devices in the field (Lindsay and Kong 2020). To our knowledge, this is the first project in California to integrate this information digitally into state DPR forms.

In discussion with Chumash consultants, we collected marine shells from eroding deposits or from small probes at sites that had not been previously excavated to obtain in situ samples for radiocarbon dating. Although a few sites contain beads, projectile points, or other objects that can be used to determine approximate ages of a given site, radiocarbon dates provide a means to understand the general chronology of a site and associated activities of people. For the few sites in the area that have been excavated, we also dated materials housed in the repository at the University of California Santa Barbara

(UCSB) or synthesized previously reported radiocarbon dates.

All radiocarbon samples were from single California mussel (Mytilus californianus) or black abalone (Haliotis cracherodii) shells analyzed using accelerator mass spectrometry (AMS) at the NOSAMS radiocarbon facility at Woods Hole Oceanographic Institute. Marine samples were calibrated in OxCal 4.4 using the Marine20 calibration curve and applying a local Santa Barbara Channel reservoir correction of 128 ± 104 (Bronk Ramsey 2009; Heaton et al. 2020). The reservoir correction was obtained from the 14Chrono database and is based on the Marine20 curve applied to three known-age samples from Ingram and Southon (1996) that were used to calculate the updated ΔR value for a previous value that was long used in the Santa Barbara Channel region (225 ± 35; Erlandson 1997; Glassow 1997). When necessary (Supplemental Table 1), we used a sequence to produce modeled dates/posteriors that take into account a likely end of occupation at AD 1835 \pm 5, roughly corresponding to the end of the mission period. We used OxCal to estimate the boundaries of phases and their durations (Supplemental Table 2). For sites with more than one radiocarbon date, we estimated the span of occupancy, including boundary start and end dates. We evaluated support for the presence of two phases/a gap in occupancy based on our radiocarbon dating and grouped 13 dates into the Early Holocene and 37 into the Middle and Late Holocene (including the historic period; Supplemental Table 3).

We used the R package rearbon (Crema and Bevan 2020; Crema et al. 2017) to generate a summed probability distribution (SPD) of radiocarbon dates. Although our data are limited by a small number of dates—or even a single date—from many of the sites, the SPD helps visualize general patterns and identify gaps and priorities for future sampling to refine the phase patterns identified in OxCal. We used the function spd() to aggregate calibrated radiocarbon dates using Marine20 and our marine reservoir correction, with a cutoff window of 115 cal BP to exclude the post—mission period. Given the coarseness of our sampling, we display a rolling average of 500 and 1,000 years for smoothing to explore

Table 2. Archaeological Sites Discussed in the Article, Including Site Type and Chronology.

Site (CA-)	Site Type	Age (cal BP, 2σ) ^a	Site (CA-)	Site Type	Age (cal BP, 2σ) ^a
SBA-203	Midden/village	1690–1090	SBA-2118	Midden	8620-8050
SBA-203/541	Midden/village	1340-280	SBA-2595	Lithic scatter/midden	470-120
SBA-204	Midden/lithic scatter	3540-2150	SBA-3504	Lithic site	Unknown
SBA-205	Midden/village	370-110	SBA-3577	Shell/lithic scatter	3900-3310
SBA-542	Shell scatter	Unknown	SBA-3579 ^b	Historics/lithic scatter	Unknown/H
SBA-546	Midden/village	LH/H	SBA-4187	Midden/lithic scatter	960-490
SBA-1503	Midden/village	390-110	SBA-4188	Midden	4520-3890
SBA-1522	Midden/village	6660-6050/H?	SBA-4189	Midden	320-110
SBA-1523	Midden	8960-8360	SBA-4190	Midden/historics	220-110
SBA-1594	Midden	2790-2140	SBA-4191	Lithic scatter	Unknown
SBA-1595	Midden	1990-1350	SBA-4192	Shell/lithic scatter	450-120
SBA-1596	Midden	1850-1310	SBA-4193	Midden/lithic scatter	660-200
SBA-1597	Midden/historics	320-110	SBA-4194	Midden	900-220
SBA-1598	Midden	Unknown	SBA-4195	Midden	1810-1290
SBA-1599	Shell/lithic scatter	Unknown	SBA-4196	Midden	310-110
SBA-1600	Shell/lithic scatter	Unknown	SBA-4197	Lithic scatter	Unknown
SBA-1601	Lithic scatter	Unknown	SBA-4198	Lithic scatter	Unknown
$SBA-1602^{2}$	Lithic scatter	Unknown/H	SBA-4199	Lithic scatter	Unknown
SBA-1603	Midden	7040-6460	SBA-4200	Lithic scatter	Unknown
SBA-1604	Midden	3780-3170	SBA-4201	Midden	8990-8390
SBA-1664	Lithic scatter	Unknown	SBA-4202	Midden	1580-1060
SBA-1666	Midden	7780-6050	SBA-4203	Midden	2040-1450
SBA-1843	Midden/lithic scatter	Unknown	SBA-4204 ^b	Lithic scatter/historics	Unknown/H
SBA-1844	Midden/lithic scatter	7890-7150	SBA-4205	Lithic scatter	Unknown
SBA-1876	Lithic scatter	Unknown	SBA-4206	Lithic scatter	Unknown
SBA-1912	Lithic scatter	TP/EH/U	SBA-4207	Midden	7160-6590
SBA-2012	Lithic scatter	Unknown	SBA-4208	Lithic scatter	Unknown
SBA-2013	Lithic scatter/midden	7250-6700	SBA-4209	Midden/village	390-110
SBA-2014	Shell/lithic scatter	Unknown		_	_

 $^{^{}a}$ 2σ age ranges are presented with detailed radiocarbon data provided in Supplemental Table 1. Some sites list general chronological information based on artifact associations. H = Historic, LH = Late Holocene, TP = terminal Pleistocene, and EH = Early Holocene. "Historics" refers to historical artifact and debris scatters that postdate the mission period. Future research is needed at SBA-1597 and -4190 to determine if the date on the shellfish is actually associated with the shell midden. b Historic artifacts likely associated with later Euro-American occupation.

general patterns and avoid overinterpreting the data.

Coastal Settlement through Time

Our survey draws on 57 archaeological sites that document the long-term Chumash landscapes of the Kumqaq' region (Table 2). Although our focus is on sites along the immediate coastline, we also discuss a few sites that are further to the interior. Archaeological sites attest to diverse cultural land use across the coastline, including small and large sites (lithic scatters, shell middens, and villages) exposed in sea cliffs, on high coastal hilltops, and in dunes/blowouts (Figures 2 and 3). Fifty radiocarbon dates from

33 sites establish a chronology from approximately 9000 cal BP to the early nineteenth century (Supplemental Table 1; Figures 4 and 5).

Three sites on the JLDP produced radiocarbon dates in excess of 8000 cal BP. CA-SBA-1523 and CA-SBA-4201 are both hillsites overlooking the ocean. CA-SBA-2118 is located at the mouth of a small canyon (Table 2; Supplemental Table 1; Supplemental Figure 1; Figure 4). All three contain mostly California mussel shell, with a few chert flakes and trace amounts of barnacle. Erlandson (1994; Erlandson et al. 1993) reported a chipped stone eccentric crescent obtained during excavations at CA-SBA-1912. Although previously obtained radiocarbon dates from the site



Figure 2. Early and Middle Holocene sites and current landscapes: (*left*) an approximately 8,600-year-old hilltop site at CA-SBA-4201 looking out toward Point Conception in the distance; (*top right*) a 6,800-year-old hilltop site at CA-SBA-4207, which contained California mussel and Washington clam; (*bottom right*) under the iceplant in the foreground is an approximately 8,300-year-old site at CA-SBA-2118, with interior mountains visible in the background; (*bottom left inset*) a mano/groundstone found on the surface near CA-SBA-4207. (Photos by Torben Rick. Figure prepared by Todd Braje.)

were Late Holocene in age—likely from bird activity or a later cultural component—eccentric crescents date to between 12,000 and 7500 cal BP in coastal California, indicating an Early Holocene occupation for this site (Erlandson 1994; Erlandson et al. 2011).

Following a small gap in dated components between 8050 and 7890 cal BP, seven sites contain components dated to the Middle Holocene (8000–4000 cal BP; Supplemental Table 1; Figure 4). This includes shell midden sites such as CA-SBA-1666 (Erlandson and Vellanoweth 2002); CA-SBA-1844, located on a canyon rim; CA-SBA-2013 and CA-SBA-4207, located on hilltops; and CA-SBA-4188, located in a dune field. The Middle Holocene occupation contains the largest gap in the trans-Holocene sequence between 6050 and 4520 cal BP. This roughly 1,500-year gap is around the time of the Altithermal and apparent drying conditions (Erlandson 1997; Glassow 1997; Rick et al. 2020), but future dating and excavation at JLDP could help fill this chronological gap. Excavated data from CA-SBA-1666 (Erlandson and Vellanoweth 2002), CA-SBA-1522 (Erlandson et al. 1993), and surface observations at the other sites demonstrate that, like the Early Holocene sites, most are dominated by rocky intertidal California mussels. Two sites contain estuarine shellfish (CA-SBA-1844 and CA-SBA-4207), suggesting that, similar to other areas of the western Santa Barbara coast, people took advantage of newly formed estuaries following postglacial sea-level rise (see Erlandson 1994, 1997).

Like most other areas of the Santa Barbara coast and northern Channel Islands, the number of archaeological sites dramatically increases during the Late Holocene (4000 cal BP–present; Erlandson and Rick 2002; Glassow 2002). Fourteen sites contain components dated between 3900 and 400 cal BP (Table 2; Figure 4). A few sites have age ranges that extend from the Late Holocene into the historic period and vice versa. We have grouped these sites in the figures depending on where the majority of the age range falls. Late Holocene sites are found throughout the JLDP in sand dunes, sea cliff



Figure 3. Late Holocene and historical sites and current landscapes on the JLDP coastline: (*left*) a dense midden exposure dated from 1340 to 280 cal BP at CA-SBA-203/541, with midden present in the entire unvegetated exposure; (*top right*) a lithic scatter and early twentieth-century historical debris scatter is present in the patches of bare sand overlooking Point Conception and lighthouse just visible in the center left of the photo; (*bottom right*) a dense midden and village site at CA-SBA-203 dated to 1690–1090 cal BP and overlooking a sandy beach and the mountains in the distance on the eastern end of the JLDP; (*bottom left inset*) a close-up of a dense midden exposure (~40 cm thick) at CA-SBA-4194 dated to 900–220 cal BP. (Photos by Torben Rick, Figure prepared by Todd Braje.)

exposures, and along creek banks, but no Late Holocene sites have yet to be identified on hilltops. However, we caution that the vast majority of the interior of the JLDP has not been surveyed. There are a few small gaps in the Late Holocene radiocarbon sequence (e.g., 2940–2790 and 2140–2040 cal BP), but we suspect that many of these may result from the lack of additional sampling.

Nine sites have radiocarbon dates in the protohistoric and historic periods between about 400 and 110 cal BP (Table 2). Four other sites produced historical artifacts (e.g., CA-SBA-546), but at three of these (CA-SBA-1602, -3579, -4204), those objects appear to be from a later Euro-American occupation (Figure 4). Badly eroding and remnant shell middens at CA-SBA-2595, CA-SBA-4192, and CA-SBA-4195 might be seasonal or satellite localities where people processed shellfish, made tools, and engaged in other activities. This is a pattern noted during the latter half of the Late Holocene, where a variety of smaller shell middens are found alongside large village sites such as CA-SBA-203/541. Our work and other studies confirm the location of Shilimagshtush at CA-SBA-205 and Shisholop/'Upop at the complex of sites that includes CA-SBA-546, CA-SBA-1503, CA-SBA-1522, and CA-SBA-203/541. Finally, we recorded one new site about 4 km to the interior on Jalama Creek that contains a dense midden dated to the seventeenth to nineteenth centuries and that may be part of the village of Xalam and perhaps associated with adjacent CA-SBA-206. There have long been questions about the location of Xalam, which has not received as much attention as Shilimaqshtush or Shisholop. Johnson (1988:97, 99) raised the possibility that CA-SBA-1190 at Salsipuedes Creek farther to the interior—rather than Jalama

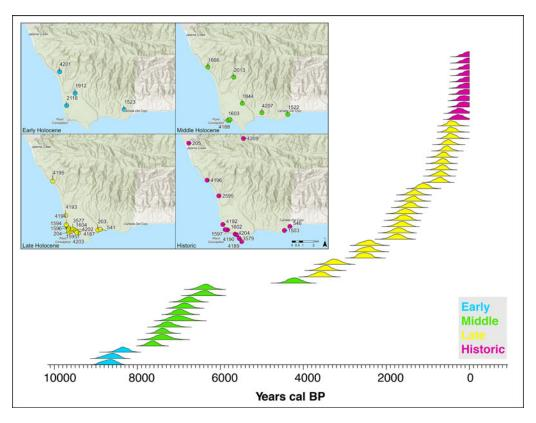


Figure 4. Archaeological site locations by time period based on radiocarbon dates and artifact associations (four maps in upper left). Distribution of radiocarbon-dated components through time (bottom and right panel; see also Supplemental Figure 1). All site numbers should be preceded by CA-SBA-. Site numbers correspond with site descriptions in Table 1 and radiocarbon dates in Supplemental Table 1. Area in green corresponds to the JLDP boundaries. Dots are deliberately large to obscure precise site locations and should be considered as approximate locations. Date distributions produced using R package rearbon. See Supplemental Figure 1 for an alternative view of date distribution through time with sites labeled; see Supplemental Table 2 for the data used to create the date distribution. (Maps drafted by Lain Graham. Radiocarbon distribution by Alexis Mychajliw.)

Creek—may have been the location of Xalam. Our radiocarbon dating of CA-SBA-4209, the site location along Jalama Creek, and the diverse contents of the midden suggest that CA-SBA-4209 may be the location of Xalam. Future research is needed to evaluate this assertion and investigate the linkages to the Jalama vineyards and orchards (Harrison 1960; Ruhge 2009).

Discussion: Kumqaq' as a Cultural Keystone Place

Our work focused on two overarching questions:

(1) Where and when did people settle along the coast on either side of Kumqaq'?

(2) How do archaeological data on past settlement and land use potentially articulate with ethnohistoric and contemporary Chumash perspectives and the making of a CKP?

When placed in the context of ethnohistoric accounts and contemporary Chumash communities, our archaeological survey and radiocarbon data provide a comprehensive picture of coastal settlement and land use, the creation of trans-Holocene Chumash landscapes, and the Kumqaq' region as a CKP. This is a story of the region's historical ecology and the long-term persistence and renewal of Chumash peoples at a CKP. Collectively, these archaeological and ethnohistoric data demonstrate that the Kumqaq'

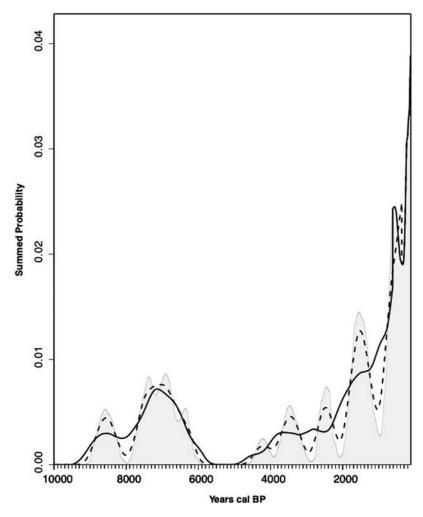


Figure 5. Summed probability model of radiocarbon dates from the JLDP produced using the R package rearbon. The solid black line is a 1,000-year running average and the dotted line is a 500-year running average. (Prepared by Alexis Mychajliw.)

region satisfies all 10 cultural indicators for a CKP (Table 1).

The archaeological sites of the Kumqaq' region document an archaeological record that attests to diverse Chumash landscapes created over 9,000 years, including the dense villages and satellite sites of the Late Holocene that persist into the historic period communities described in ethnohistoric accounts (Craig et al. 1978; Gamble 2008; Johnson 1988; King and Craig 1978). The Sudden Flats Site (CA-SBA-1547), located on VAFB near Point Arguello about 12 km northwest of the JLDP, produced a series of radiocarbon dates and a

chipped stone crescent dating to 10,700 cal BP (Lebow et al. 2015). The proximity of the Sudden Flats Site to the JLDP suggests that people were likely at Kumqaq' in excess of 10,000 years as well. The trans-Holocene Chumash landscapes around the Kumqaq' coastline contain shell middens, lithic scatters, villages, and a range of other sites. When extended to the interior, there are lithic quarries and workshops, rock art localities, and other sites that represent a diverse range of activities from hunting to plant gathering to ritual and ceremony.

The Chumash villages documented in the eighteenth and nineteenth centuries integrate

coastal and interior landscapes at two major drainages, including Shisholop, Shilimaqshtush, and Xalam. Population estimates based on mission census and baptismal data suggest that together these villages were home to approximately 500 people during the mission period (Brown 1967; Johnson 1988; McLendon and Johnson 1999). These villages were important locations that connected to other villages in the area in complex social networks that included ceremony, ritual, exchange, and intermarriage (see Gamble 2008; Johnson 1988; McLendon and Johnson 1999). Kumqaq' was also a distinct sacred site, especially to Shmuwich and Samala Chumash community members (Erlandson et al. 1998; Haley and Wilcoxon 1997, 1999). People engaged in a broad swath of activities—from fishing, shellfishing, and tomol construction to feasting, ritual, and ceremony-that shaped the cultural landscapes and persistent places of the area (Gamble 2017; Schlanger 1992). The complex of sites near the mouth of Cañada del Cojo with some 8,000 years of occupation through to Shisholop, the roughly 6,000 years of occupation at Point Conception proper, and likely other areas that remain to be fully explored also fit the definition of a persistent place (Schlanger 1992; Thompson 2010).

On Santa Cruz Island, El Montón has been documented as a Chumash persistent place, where for 4,000 years people built a mounded landscape complete with a dance floor and cemetery, and there is evidence of feasting and a wide variety of other activities (Gamble 2017). Similar to other discussions of shell middens in the southeastern United States, of Puebloan sites in the American Southwest, and of Paleolithic Europe, these persistent places and the archaeological sites that characterize them are far more than just ancient refuse. They are the physical remains of the social, cultural, political, and ecological activities of the people who left them behind (Gamble 2017; Moore and Thompson 2012; Schlanger 1992; Shaw et al. 2016; Thompson 2010). They are places of memory and meaning making that are imbued with deep cultural importance. The villages of the Kumqaq' area at Shilimaqshtush and Shisholop document this dense and sustained occupation of daily activities, ritual, ceremony, and all facets of social

life, but they cannot be removed from the context of the broader landscape, changing environmental conditions, and the numerous diverse sites in the area that reflect a wide range of human activities. Smaller shell middens and lithic scatters attest to the seasonal and other movements of people around the landscape that were actively shaping, managing, and influencing the Point Conception area as part of everyday life and broader ritual and ceremony. Collectively, these activities and the sites or persistent places that represent them create the Chumash landscapes of the area and the making of the CKP.

The establishment of the vineyards and orchards in Jalama Canyon during the mission period and the persistent effects of colonialism and mission activities at Kumqaq' began a new era of change—one that resulted in the dramatic alteration of local and regional ecosystems and removed many of the original Chumash inhabitants and stewards from the system they had shaped for the entire Holocene (Dartt-Newton and Erlandson 2013; Gamble 2008; Harrison 1960; Johnson 1989b). The ensuing Mexican and American periods ushered in a century of ranching, agriculture, lighthouse construction and activities, and the effects of the Southern Pacific Railroad. Despite disenfranchisement of the Chumash by the missions and dramatic changes to Chumash lifeways due to disease, missionization, and alteration, Chumash descendants continued to visit, live, and work in the area. Fernando Librado Kitsepawit, a wellknown Chumash tribal member who was born at the Santa Buenaventura Mission, had Chumash parents from Santa Cruz Island. He was a Mitsqanaqan (Ventureño) and Isleño/Cruzeño speaker, worked on ranches near Point Conception, had broad knowledge of the area, and met extensively with ethnographer John Harrington in the early 1900s (Haley and Wilcoxon 1999:216; Hudson et al. 1977; Johnson 1982). Similarly, Maria Solares, a Samala Chumash tribal member who also worked with Harrington, visited Point Conception at least twice as a midwife for the lighthouse caretaker's wife and on a family camping trip, and she provided great insight into the sacred nature of Kumqaq' (Haley and Wilcoxon 1997, 1999). Fast-forward to the late 1970s, Chumash tribal members again

asserted the importance of Kumqaq' and the area to Chumash life and culture by protesting and successfully preventing the construction of a liquefied natural gas pipeline in the area (Erlandson et al. 1998; Haley and Wilcoxon 1997). Today, several Chumash tribal members, particularly from the SYBCI, are direct descendants of Maria Solares or people who lived at Shisholop and have other deep ties to the cultural landscapes and legacies of the Kumqaq' region. The Chumash ties to the Kumqaq' region are woven into the shell middens and lithic scatters of the past 9,000 years or more through the villages of the mssion era and into present-day communities. The broader landscapes of Kumqaq' offer a testament to Chumash persistence and renewal over roughly 10,000 years, a story that is key to the persistence of other California tribes and Indigenous peoples throughout the Americas and beyond (Lightfoot, Panich, et al. 2013; Panich 2016; Schneider 2015).

The story of cultural persistence and connection to the Kumqaq' region is deeply intertwined with the ecology of Point Conception. As colonialism has worked to remove Indigenous peoples, their histories, and their culture from the landscape, the CKP designation offers a way to further build or rebuild those linkages and to show the deep connections between people and place and between cultural and biological diversity (Cuerrier et al. 2015). An important first step in this work and more effectively managing and preserving the ecosystems and organisms of Point Conception is recognizing the long-term links to the Chumash people, their legacies on the landscapes and coastal ecosystems, and the changes that ensued during the mission, ranching, and modern periods. The CKP framework demonstrates the connections between area's landscapes and ecosystems and the importance of the area to the Chumash from Shisholop to Shilimaqshtush and throughout the past 9,000 years (Cuerrier et al. 2015; Lepofsky et al. 2017). Whereas we have focused on archaeological sites as physical manifestations of the Chumash landscapes of Kumqaq', Lepofsky and colleagues (2017) noted that the contemporary plants, animals, and geological features are also crucial to the Pacific Northwest CKPs. This is true for the Kumqaq'

region as well, and it will be a crucial component of work documenting the area's historical ecology through collaboration among the Chumash, TNC, researchers, and other community members in the coming years and decades.

CKPs are an informal designation (i.e., not sanctioned by governments), and some may ask why this designation matters, especially if more formal governmental or other constructs exist. For instance, the 26 acres at Point Conception itself, including the archaeological sites, are an Archaeological District on the National Register of Historic Places (Glassow 1978). That same area was also proposed as a Traditional Cultural Property, another federal designation, but was never formalized (Haley and Wilcoxon 1997; Wilcoxon 1994). We argue that the less formal CKP designation allows for the recognition of the importance of the larger coastline at Point Conception, including the sacred nature of Kumqaq', but also the major nearby villages and the cultural landscapes left behind that manifest in the stone tools and other artifacts, faunal remains, plants, animals, and natural features that blanket the landscape of the area. CKP is also a designation that is not static, that recognizes that the past provides a framework with which to understand how we arrived at the present and that can help shape the future, and that does not preclude other more formal governmental designations such as Traditional Cultural Properties (Cuerrier et al. 2015; Lepofsky et al. 2017). In this sense, the Kumqaq' region CKP recognizes, promotes, and celebrates the continued cultural and environmental renewal by contemporary Chumash peoples and ensuing generations. This perspective can also help overturn centuries of erasure of Chumash and other Indigenous peoples from the landscapes of their traditional homelands (see Tonielo et al. 2019).

Finally, as Lepofsky and colleagues (2017; see also Cuerrier et al. 2015) discuss for CKPs of the Pacific Northwest, recognizing the Kumqaq' region as a CKP does not mean that it is the only CKP in Chumash territory or that other parts of the area are also not significant. There are likely many others, which should be explored for their significance to California's historical ecology and the legacies of the Chumash past, present, and future written in the landscape.

Conclusions

Identification of 57 archaeological sites and an occupation history spanning 9,000 years or more documents the long-term Chumash histories at Point Conception and the continuum from the deep past, the historic and mission periods, and the present day. The Chumash landscapes of Point Conception manifest in the rich archaeological record of the region and attest to a landscape filled with history, memory, and meaning that coalesce in a CKP (Gamble 2017; Lepofsky et al. 2017; Thompson 2010). The Kumqaq' region and indeed much of the world are a complex web of human and natural processes that create long-term landscapes that are a mix of cultural and natural processes. Recent global mapping demonstrates that people affected roughly 75% of terrestrial ecosystems around the world by at least 12,000 years ago, and that a key to more effective management is integrating historical ecology and traditional knowledge (Bliege Bird and Nimmo 2018; Ellis et al. 2021). Archaeologists continue to emphasize the importance of archaeological research to conservation science and practice and a wide variety of other issues in the Age of Humans, or Anthropocene (Armstrong and Veteto 2015; Armstrong et al. 2017; Boivin and Crowther 2021; Braje 2015; Lightfoot, Cuthrell et al. 2013). Meanwhile, we are working to preserve the cultural heritage (archaeology, ethnohistory, contemporary knowledge) that is central to this endeavor but threatened by climate change, development, acculturation, and a myriad of other processes (Erlandson 2008; McGovern 2018). The CKP framework offers an important means to link cultural and biological diversity, demonstrate the power of archaeology to help understand place, and help Indigenous communities assert their heritage, stewardship, and cultures in a postcolonial world (Cuerrier et al. 2015; Lepofsky et al. 2017).

Earlier, we noted that CKPs have received relatively limited attention outside of Canada, a factor due in part to the relatively recent development of the concept (Cuerrier et al. 2015). Our work at Kumqaq' expands the relevance of CKPs for Native American peoples in California and provides a framework for collaboration that allows Indigenous peoples, archaeologists,

anthropologists, and others to assert the cultural and ecological significance of particular places and highlight that significance to the public, governments, and other groups. CKPs can be used in tandem with other designations such as Traditional Cultural Property and Historic Register nominations, but it is also a stand-alone concept that offers fluidity to link the past and present and allow for building histories on the landscape into the future. We hope that others will explore the CKP concept as a tool for linking the long-term cultural and environmental significance of particular places around the world and providing a framework that can empower Indigenous peoples to assert their sovereignty and deep ties to their ancestral homelands. Although CKPs have been used to describe places of significance to Indigenous peoples of North America, Cuerrier and colleagues' (2015) definition is open ended and does not preclude using CKP for other contexts. Future studies could seek to explore an even broader use of CKPs as they apply to a wide range of culturally and environmentally significant places.

Our own work at the JLDP is just beginning, and we anticipate future collaboration among the Chumash, archaeologists, biologists, and others to help restore the long-term natural and cultural environmental links at Point Conception. This collaboration will enhance stewardship and management strategies of the JLDP in an era of rapid change and uncertainty. Point Conception and the JLDP are rich in biodiversity and ecosystems, with bears, mountain lions, bobcats, coyotes, deer, oak woodlands, kelp forests, and rocky intertidal and sandy beaches all playing a pivotal role in the biogeography and ecology of California and the eastern Pacific Coast. The area is also alive with people's history and tradition-from the Chumash to the ranching period to the JLDP. The legacy of Chumash land use, spanning the Holocene, persists throughout the region and continues today with contemporary Chumash communities. The key moving forward is integrating these perspectives to help preserve the ecosystems and Chumash legacies of the Kumqaq' CKP.

Note

1. Kumqaq' has several different spellings (e.g., humkak, humqaa'a, kumkak', kunq'aq') (see Applegate 1974; Haley and Wilcoxon 1999), with the derivation *kumqaq'* translating to "the ravens come" (see Applegate 1974:200; Blackburn 1975; Haley and Wilcoxon 1999). Haley and Wilcoxon (1997, 1999) and Blackburn used the Shmuwich spelling of "Humqaq" in their discussions of the ethnohistory of the Point Conception area. Following consultation with the Santa Ynez Band of Chumash Indians Elders' Council, we use the Samala spelling of Kumqaq' (see Applegate 1974). We have capitalized the word throughout in recognition of it being a formal place, although Chumash words are not generally capitalized. Other Chumash words in the text use the spelling that is generally most common in the published literature.

Acknowledgments. We thank the Santa Ynez Band of Chumash Indians Elders' Council for its help, guidance, and collaboration throughout this research. We are particularly grateful to Elise Tripp for detailed comments and thoughtful guidance. We appreciate the support of the Jack and Laura Dangermond Preserve (JLDP) and the Point Conception Institute. At the Nature Conservancy, we thank Michael Bell, Jay Carlson, Bill Leahy, Moses Katkowski, Karin Lin, Amy Parks, and Laura Riege. Emma Elliott Smith, Elysia Petras, and Hugh Radde provided invaluable help with some of the survey. We also thank Chumash consultants Andrew Mendoza (January survey) and Richard Palato (October survey) for all of their help in the survey. Brian Barbier, Jon Erlandson, Mike Glassow, Brian Haley, John Johnson, Chris Ryan, David Stone, and Larry Wilcoxon provided important insight into past work at the JLDP. Mike Glassow, in particular, was instrumental in locating key documents related to past archaeological research. We thank Erin Sears for help with the Spanish translation of the abstract and keywords. Finally, we thank Lynn Gamble, John Johnson, two anonymous reviewers, and the editorial staff of American Antiquity.

Data Availability Statement. All of the survey data for this article, including radiocarbon dates, are presented in the article, tables, or supplementary materials. A more detailed confidential report (Rick et al. 2021) and California Department of Recreation site records are available at the Central Coast Information Center, Santa Barbara Museum of Natural History.

Supplemental Material. For supplemental material accompanying this article, visit https://doi.org/10.1017/aaq.2021.154.

Supplemental Table 1. Trans-Holocene Radiocarbon Data for Point Conception Sites.

Supplemental Table 2. Estimates of Site Occupation Spans Using OxCal Boundary Function for Sites with More than One Radiocarbon Date.

Supplemental Table 3. Modeled Interval Gap between the Early and Middle Holocene and the Middle and Late Holocene.

Supplemental Figure 1. Site Spans for all radiocarbon dates at the JLDP grouped by Early, Middle, Late Holocene, and historic periods (produced using the R Package ggplot2).

References Cited

Applegate, Richard B.

1974 Chumash Placenames. *Journal of California Anthropology* 1:187–205.

Armstrong, Chelsey Geralda, Anna C. Shoemaker, Iain McKechnie, Anneli Ekblom, Péter Szabó, Paul J. Lane, Alex C. McAlvay, et al.

2017 Anthropological Contributions to Historical Ecology: 50 Questions, Infinite Prospects. *PLoS ONE* 12(2):e0171883. DOI:10.1371/journal.pone.0171883.

Armstrong, Chelsey Geralda, and James R. Veteto

2015 Historical Ecology and Ethnobiology: Applied Research for Environmental Conservation and Social Justice. *Ethnobiology Letters* 6:5–7.

Blackburn, Thomas C.

1975 December's Child: A Book of Chumash Oral Narratives. University of California Press, Berkeley.

Bliege Bird, Rebecca, and Dale Nimmo

2018 Restore the Lost Ecological Functions of People. *Nature Ecology and Evolution* 2:1050–1052.

Boivin, Nicole, and Alison Crowther

2021 Mobilizing the Past to Shape a Better Anthropocene. *Nature Ecology and Evolution* 5:273–284.

Braje, Todd J.

2015 Earth Systems, Human Agency, and the Anthropocene: Planet Earth in the Human Age. *Journal of Archaeological Research* 23:369–396.

Bronk Ramsey, Christopher

2009 Bayesian Analysis of Radiocarbon Dates. *Radiocarbon* 51:337–360.

Brown, Alan K.

1967 The Aboriginal Population of the Santa Barbara Channel Region. University of California Archaeological Survey 69. University of California Archaeological Research Facility, Berkeley.

Butterfield, H. S., M. Reynolds, M. G. Gleason, M. Merrifield, B. S. Cohen, W. N. Heady, D. Cameron, et al.

2019 Jack and Laura Dangermond Preserve Integrated Resources Management Plan. Nature Conservancy. Lompoc, California. Electronic document, https://www.scienceforconservation.org/assets/downloads/tnc_Dangermond_Preserve_ IRMP.pdf, accessed March 1, 2020.

Craig, Steve, Chester King, and Staff of the Santa Barbara Indian Center

1978 The Religious and Historical Significance of the Point Conception–Shisholop Area to Native Americans. Report on file, Central Coast Information Center, Santa Barbara Museum of Natural History, Santa Barbara, California.

Crema, Enrico R., and Andrew Bevan

2020 Inference from Large Sets of Radiocarbon Dates: Software and Methods. *Radiocarbon* 63:23–39.

Crema, Enrico R., Andrew Bevan, and Stephen Shennan

2017 Spatio-Temporal Approaches to Archaeological Radiocarbon Dates. *Journal of Archaeological Science* 87:1–9.

Cuerrier, Alain, Nancy J. Turner, Thiago C. Gomes, Ann Garibaldi, and Ashleigh Downing

2015 Cultural Keystone Places: Conservation and Restoration in Cultural Landscapes. *Journal of Ethnobiology* 35:427–448.

Dartt-Newton, Deana, and Jon M. Erlandson

2013 Little Choice for the Chumash: Colonialism, Cattle, and Coercion in Mission Period California. American Indian Quarterly 30:416–430.

Dawson, Michael N.

2001 Phylogeography in Coastal Marine Animals: A Solution from California? *Journal of Biogeography* 28:723–736.

- Douglass, Kristina, Jonathan Walz, Eréndira Quintana Morales, Richard Marcus, Garth Myers, and Jacques Pollini
 - 2019 Historical Perspectives on Contemporary Human-Environment Dynamics in Southeast Africa. *Conservation Biology* 33:260–274.
- Ellis, Erle C., Nicolas E. Gauthier, Kees Klein Goldewijk, Rebecca Bliege Bird, Nicole Boivin, Sandra Díaz, Dorian Q. Fuller, et al.
 - 2021 People Have Shaped Most of Terrestrial Nature for at Least 12,000 Years. *PNAS* 118:e2023483118. DOI:10. 1073/pnas.2023483118.
- Elsberry, Laura A., Robin J. Fales, and Matthew E. S. Bracken
 - 2018 Changes in Biodiversity and Species Associations along a Latitudinal Gradient. Frontiers in Biogeography 20:1–2. DOI:10.21425/F5FBG37952.

Erlandson, Jon M.

- 1994 Early Hunter-Gatherers of the California Coast. Plenum Press, New York.
- 1997 The Middle Holocene on the Eastern Santa Barbara Coast. In *The Archaeology of the California Coast during the Middle Holocene*, edited by Jon Erlandson and Michael Glassow, pp. 91–110. Cotsen Institute of Archaeology, University of California, Los Angeles.
- 2008 Racing a Rising Tide: Global Warming, Rising Seas, and the Erosion of Human History. *Journal of Island and Coastal Archaeology* 3:167–169.
- Erlandson, Jon, Richard Carrico, Roy Dugger, Lori Santoro, George Toren, Theodore Cooley, and Timothy Hazeltine
 - 1993 Archaeology of the Western Santa Barbara Coast: Results of the Chevron Point Arguello Project Cultural Resources Program, Volumes I and II. Santa Barbara: Ogden Environmental and Energy Services. Report on file at the Central Coast Archaeological Information Center, Department of Anthropology, University of California, Santa Barbara.
- Erlandson, Jon M., Chester King, Lillian Robles, Eugene E. Ruyle, Diana Drake Wilson, Robert Winthrop, Chris Wood, Brian D. Haley, and Larry R. Wilcoxon
 - 1998 The Making of Chumash Tradition: Replies to Haley and Wilcoxon. Current Anthropology 39:477–510.

Erlandson, Jon M., and Torben C. Rick

- 2002 Late Holocene Cultural Developments along the Santa Barbara Coast. In Catalysts to Complexity: Late Holocene Societies of the California Coast, edited by Jon Erlandson and Terry Jones, pp. 166–182. Cotsen Institute of Archaeology, University of California, Los Angeles
- Erlandson, Jon M., Torben C. Rick, Todd J. Braje, Molly Casperson, Brendan Culleton, Brian Fulfrost, Tracy Garcia, et al.
 - 2011 Paleoindian Seafaring, Maritime Technologies, and Coastal Foraging on California's Channel Islands. *Science* 331:1181–1185.

Erlandson, Jon M., and René L. Vellanoweth

2002 Archaeological Investigations at CA-SBA-1666: A Large Middle Holocene Shell Midden on the Western Santa Barbara Coast. Proceedings of the Society for California Archaeology 15:35–42.

Gamble, Lynn H.

2002 Archaeological Evidence for the Origin of the Plank Canoe in North America. *American Antiquity* 67: 301–315.

- 2008 The Chumash World at European Contact: Power, Trade, and Feasting among Complex Hunter-Gatherers. University of California Press, Berkeley.
- 2017 Feasting, Ritual Practices, Social Memory, and Persistent Places: New Interpretations of Shell Mounds in Southern California. American Antiquity 82:427–451.

Garibaldi, Ann, and Nancy Turner

- 2004 Cultural Keystone Species: Implications for Ecological Conservation and Restoration. *Ecology and Society* 9(3):1. http://www.ecologyandsociety.org/vol9/iss3/art1/, accessed December 1, 2019.
- Gatewood, Brooking, Frank Davis, John Gallo, Sharyn Main, Joseph McIntyre, Anna Olsen, Greg Parker, Dustin Pearce, Steve Windhager, and Chet Work
 - 2017 Santa Barbara County Conservation Blueprint: Creating a Landscape of Opportunity. Figshare. DOI:10. 6084/m9.figshare.5318269.

Glassow, Michael A.

- 1978 An Archaeological Survey of U.S. Coast Guard Property at Point Conception, Santa Barbara County, California. Social Process Research Institute, University of California, Santa Barbara.
- 1996 Purismeño Chumash Prehistory: Maritime Adaptations along the Southern California Coast. Harcourt Brace, San Diego.
- 1997 Middle Holocene Cultural Developments in the Central Santa Barbara Channel Region. In *The Archaeology of the California Coast during the Middle Holocene*, edited by Jon Erlandson and Michael Glassow, pp. 73–90. Cotsen Institute of Archaeology, University of California, Los Angeles.
- 2002 Late Holocene Prehistory of the Vandenberg Region. In *Catalysts to Complexity: Late Holocene Societies of the California Coast*, edited by Jon Erlandson and Terry Jones, pp. 183–204. Cotsen Institute of Archaeology, University of California, Los Angeles.
- Glassow, Michael, Lynn Gamble, Jennifer Perry, and Glenn Russell
 - 2007 Prehistory of the Northern California Bight and the Adjacent Transverse Ranges. In *California Prehistory: Colonization, Culture, and Complexity*, edited by Terry Jones and Kathryn Klar, pp. 191–213. AltaMira Press, Lanham, Maryland.

Glassow, Michael A., and Larry R. Wilcoxon

1988 Coastal Adaptations Near Point Conception, California, with Particular Regard to Shellfish Exploitation. American Antiquity 53:63–51.

Gobalet, Kenneth W.

2000 Has Point Conception Been a Marine Zoogeographic Boundary throughout the Holocene? Evidence from the Archaeological Record. *Bulletin of the Southern California Academy of Sciences* 99:32–44.

Golla, Victor

- 2007 Linguistic Prehistory. In California Prehistory: Colonization, Culture, and Complexity, edited by Terry Jones and Kathryn Klar, pp. 71–82. AltaMira Press, Lanham, Maryland.
- Gonzalez, Sara L., Ian Kretzler, and Briece Edwards
 - 2018 Imagining Indigenous and Archaeological Futures: Building Capacity with the Confederated Tribes of Grand Ronde. *Archaeologies* 14:85–114.
- Haley, Brian D., and Larry R. Wilcoxon
 - 1997 Anthropology and the Making of Chumash Tradition. *Current Anthropology* 38:761–794.
 - 1999 Point Conception and the Chumash Land of the Dead: Revisions from Harrington's Notes. *Journal*

of California and Great Basin Anthropology 21:213–235.

Harrison, William M.

- 1960 Final Summary Report of Investigations at the Jalama Winery. State of California Department of Natural Resources Division of Beaches and Parks. Report on file, Central Coast Information Center, Santa Barbara Museum of Natural History, Santa Barbara, California.
- Heaton, Timothy J., Peter Köhler, Martin Butzin, Edouard Bard, Ron W. Reimer, William E. N. Austin, Christopher Bronk Ramsey, et al.
 - 2020 Marine20—The Marine Radiocarbon Age Calibration Curve (0–55,000 cal BP). *Radiocarbon* 62:779–820.

Hudson, Travis

- 1976 Marine Archaeology along the Southern California Coast. Papers 9. San Diego Museum of Man, San Diego.
- 1979 A Charmstone from the Sea off Point Conception, California. *Journal of California and Great Basin Anthropology* 1:363–367.
- Hudson, Travis, Thomas Blackburn, Rosario Curletti, and Janice Timbrook
 - 1977 The Eye of the Flute: Chumash Traditional History and Ritual as Told by Fernando Librado Kitsepawit to John P. Harrington. Santa Barbara Museum of Natural History, Santa Barbara, California.
- Ingram, B. Lynn, and John R. Southon
 - 1996 Reservoir Ages in Eastern Pacific Coastal and Estuarine Waters. *Radiocarbon* 28:573–582.

Johnson, John R.

- 1982 The Trail to Fernando. *Journal of California and Great Basin Anthropology* 4:132–138.
- 1988 Chumash Social Organization: An Ethnohistoric Perspective. PhD dissertation, Department of Anthropology, University of California, Santa Barbara.
- 1989a Chumash Descendants from Villages in the SCE Project Vicinity. Report prepared for Science Applications International Corporation, Santa Barbara. On file at the Santa Barbara Museum of Natural History, Santa Barbara, California.
- 1989b The Chumash and the Missions. In *Columbian Consequences: 1. Archaeological and Historical Perspectives on the Spanish Borderlands West*, edited by David Hurst Thomas, pp. 365–375. Smithsonian Institution, Washington, DC.

King, Chester

- 1975 The Names and Locations of Historic Chumash Villages. *Journal of California Anthropology* 2:171–179.
- King, Chester, and Steve Craig
 - 1978 Cultural Resources Technical Report No. 8 for the Draft Environmental Impact Report Point Conception LNG Project for the Public Utilities Commission. Arthur D. Little Inc., San Francisco. Report on file at the Central Coast Information Center, Santa Barbara Museum of Natural History, Santa Barbara, California.

Landberg, Leif C. W.

- 1965 The Chumash Indians of Southern California. Southwest Museum, Los Angeles.
- Lathrap, Donald W., and Robert L. Hoover
 - 1975 Excavations at Shilimaqshtush: SBA-205. Occasional Paper 10. San Luis Obispo County Archaeological Society, San Luis Obispo, California.
- Lebow, Clayton G., Douglas R. Harro, Rebecca L. McKim, Charles M. Hodges, Ann M. Munns, Erin A. Enright, and Leeann G. Haslouer
 - 2015 The Sudden Flats Site: A Pleistocene/Holocene

- Transition Shell Midden on Alta California's Central Coast. *California Archaeology* 7:265–294.
- Lepofsky, Dana, Chelsey Geralda Armstrong, Spencer Greening, Julia Jackley, Jennifer Carpenter, Brenda Guernsey, Darcy Matthews, and Nancy J. Turner
 - 2017 Historical Ecology and Cultural Keystone Places of the Northwest Coast. American Anthropologist 119:448–463.
- Lightfoot, Kent G., Rob Q. Cuthrell, Chuck J. Striplen, and Mark G. Hylkema
 - 2013 Rethinking the Study of Landscape Management Practices among Hunter-Gatherers in North America. *American Antiquity* 78:285–301.
- Lightfoot, Kent G., Lee M. Panich, Tsim D. Schneider, Sara L. Gonzalez, Matthew A. Russell, Darren Modzelewski, Theresa Molino, and Elliot H. Blair
 - 2013 The Study of Indigenous Political Economies and Colonialism in Native California: Implications for Contemporary Tribal Groups and Federal Recognition. *American Antiquity* 78:89–104.
- Lindsay, Ian, and Ningning Nicole Kong
 - 2020 Using the ArcGIS Collector Mobile App for Settlement Survey Data Collection in Armenia. Advances in Archaeological Practice 8:322–336.

McGovern, Thomas H.

- 2018 Burning Libraries: A Community Response. Conservation and Management of Archaeological Sites 20:165–174.
- McLendon, Sally, and John Johnson
 - 1999 Cultural Affiliation and Lineal Descent of Chumash Peoples in the Channel Islands and Santa Monica Mountains, Volumes 1 and 2. Archaeology and Ethnography Program, National Park Service, Washington, DC.
- Moore, Christopher R., and Victor D. Thompson
- 2012 Animism and Green River Persistent Places: A Dwelling Perspective of the Shell Mound Archaic. *Journal of Social Archaeology* 12:264–284.
- Nocerino, Eric S., Clayton G. Lebow, Ann M. Munns, Douglas R. Harro, and Rebecca L. McKim
 - 2016 Phase 2 Archaeological Investigations at CA-SBA-205 for the Jalama Beach and Restroom Shower Improvements Project, Santa Barbara County, California. Applied Earthworks Inc. Report on file at the Central Coast Information Center, Santa Barbara Museum of Natural History, Santa Barbara, California.

Panich, Lee M.

- 2016 After Saint Serra: Unearthing Indigenous Histories at the California Missions. *Journal of Social Archae-ology* 16:238–258.
- Perry, Jennifer E., Michael A. Glassow, Mark L. Neal, Terry L. Joslin, and Kelly Minas
 - 2019 Small Islands and Marginality: Santa Barbara Island and Its Role in the Prehistory of California's Channel Islands. *Journal of Field Archaeology* 44:581–595.
- Rick, Torben, Todd Braje, Kelly Easterday, Lain Graham, Courtney Hofman, Brian Holguin, and Leslie Reeder-Myers
 - 2021 9,000 Years at Humqaq', Point Conception, California: Coastal Settlement and Land Use of a Cultural Keystone Place. Report on file at the Central Coast Information Center, Santa Barbara Museum of Natural History, Santa Barbara, California.
- Rick, Torben, Miguel Ángel Cau Ontiveros, Antonieta Jerardino, Annarita Mariotti, César Méndez, and Alan N. Williams
 - 2020 Human-Environmental Interactions in

Mediterranean Climate Regions from the Pleistocene to the Anthropocene. *Anthropocene* 31:100253. DOI:10. 1016/j.ancene.2020.100253.

Ruhge, Justin M.

2009 Royal Ranchos of the Spanish Missions in Santa Barbara County. Quantum Imaging, Lompoc, California. Ruth. Clarence

1936 Research among the Ancient Chumash Village Sites of Northwestern Santa Barbara County. Master's thesis, Department of Archaeology, University of Southern California, Los Angeles.

Schlanger, Sarah H.

1992 Recognizing Persistent Places in Anasazi Settlement Systems. In Space, Time, and Archaeological Landscapes, edited by Jacqueline Rossignol and LuAnn Wandsnider, pp. 91–112. Plenum Press, New York.

Schneider, Tsim D.

2015 Placing Refuge and the Archaeology of Indigenous Hinterlands in Colonial California. American Antiquity 80:695–713

Shaw, Andrew, Martin Bates, Chantal Conneller, Clive Gamble, Marie-Anne Julien, John McNabb, Matt Pope, and Beccy Scott

2016 The Archaeology of Persistent Places: The Paleolithic Case of La Cotte de St Brelade, Jersey. *Antiquity* 90:1437–1453.

Thompson, Victor D.

2010 The Rhythms of Space-Time and the Making of

Monuments and Places during the Archaic. In *Trend, Tradition, and Turmoil: What Happened to the Southeastern Archaic*, edited by David Hurst Thomas and Matthew C. Sangar, pp. 217–227. American Museum of Natural History, New York.

Tonielo, Ginevra, Dana Lepofsky, Gavia Lertzman-Lepofsky, Anne K. Salomon, and Kristen Rowell

2019 11,500 Years of Human-Clam Relationships Provide Long-Term Context for Intertidal Management in the Salish Sea, British Columbia. PNAS 116:22106–22114.

Wilcoxon, Larry R.

1990 Cultural and Paleontological Resources, Cojo-Jalama Ranch. Draft Report on file at the Central Coast Information Center, Santa Barbara Museum of Natural History, Santa Barbara, California.

Wilcoxon, Larry R.

1994 An Evaluation of Chumash Concerns Regarding the Proposed California Commercial Spaceport at Vandenberg Air Force Base, California, with Special Attention to the Western Gate. Prepared for California Commercial Spaceport Inc. Report on file at the Central Coast Information Center, Santa Barbara Museum of Natural History, Santa Barbara, California.

Submitted June 1, 2021; Revised September 30, 2021; Accepted November 23, 2021